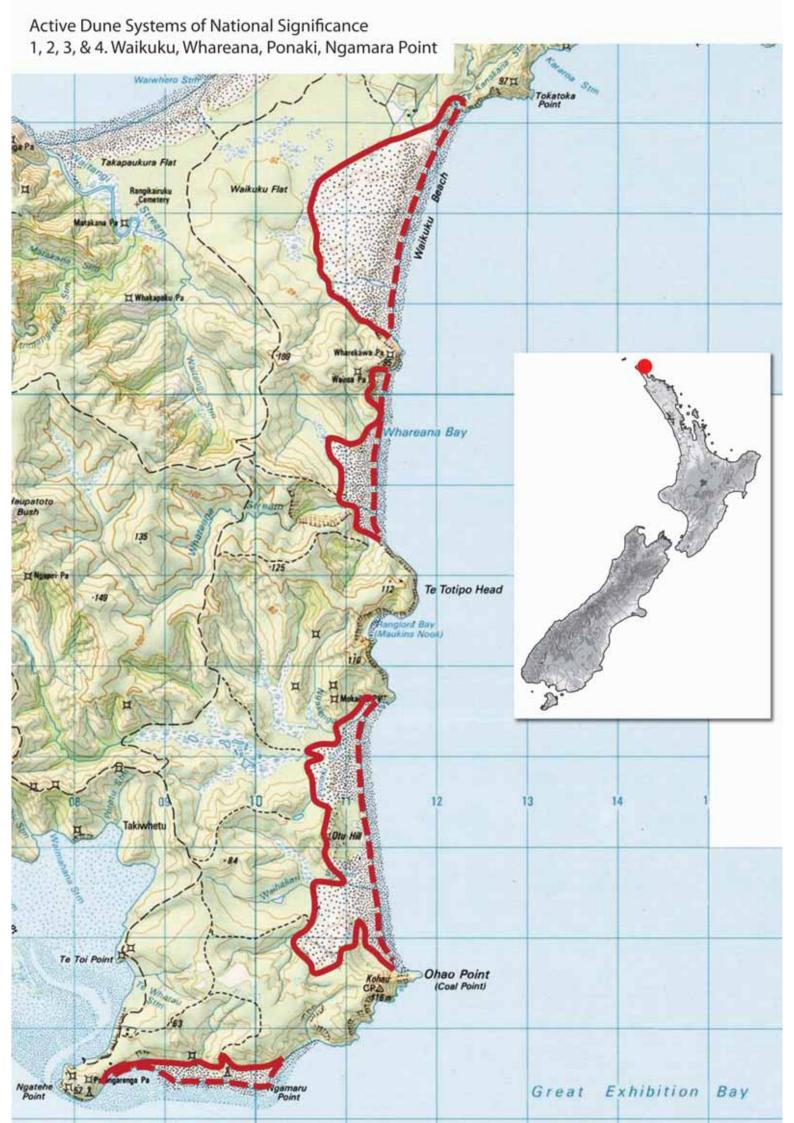

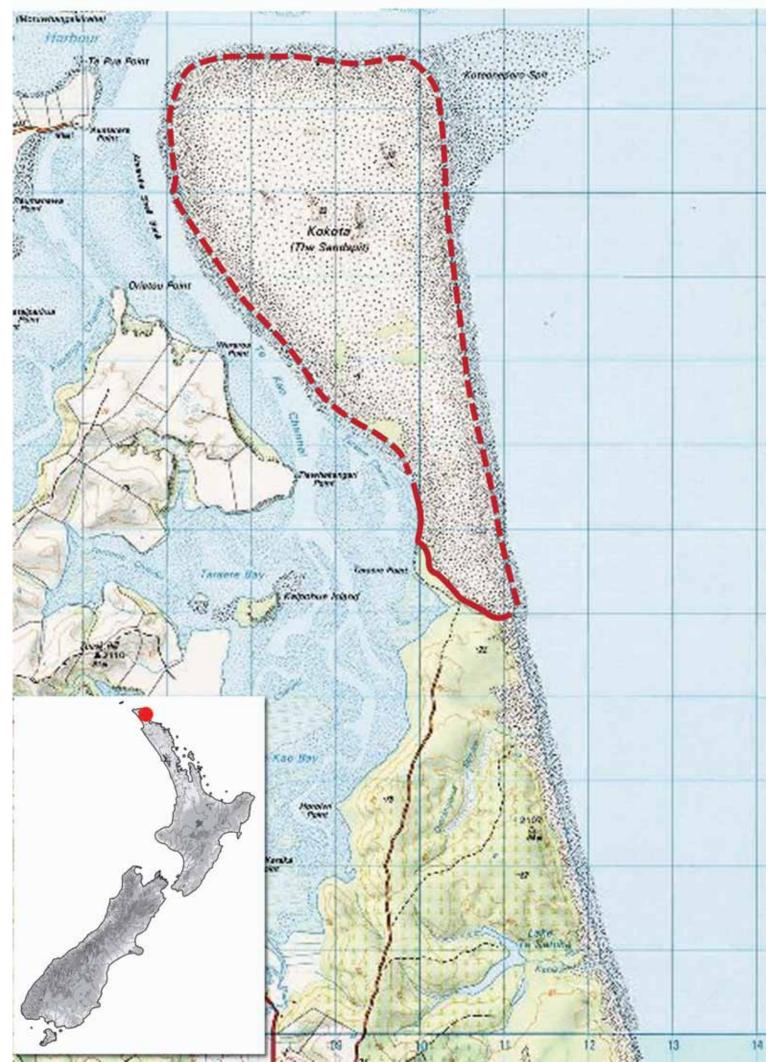
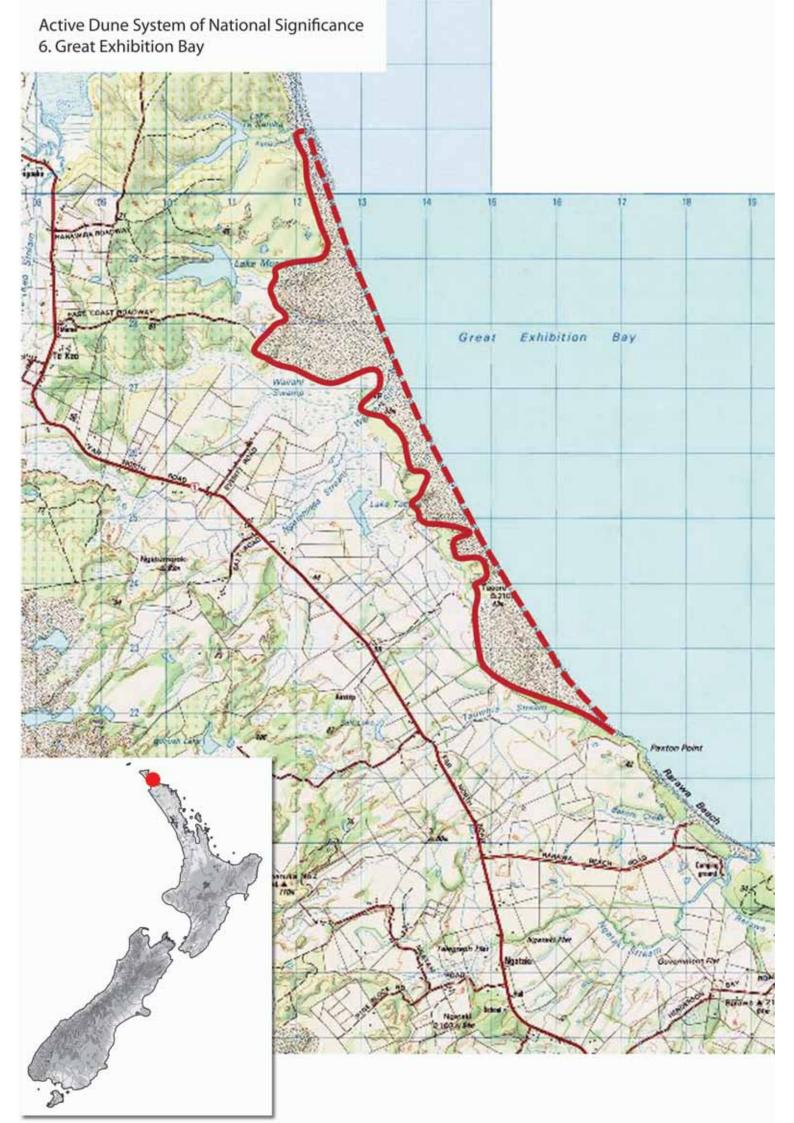
MAPS IDENTIFYING SCHEDULE 3

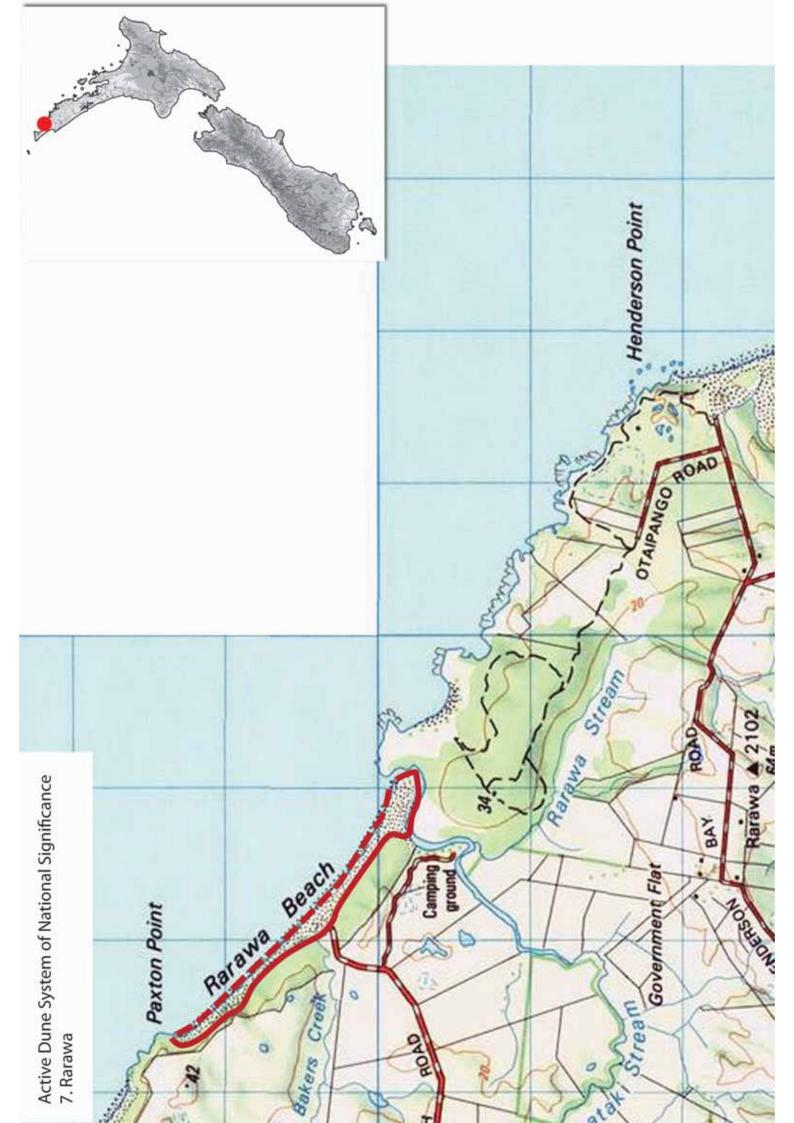
ACTIVE COASTAL DUNES OF NATIONAL SIGNIFICANCE

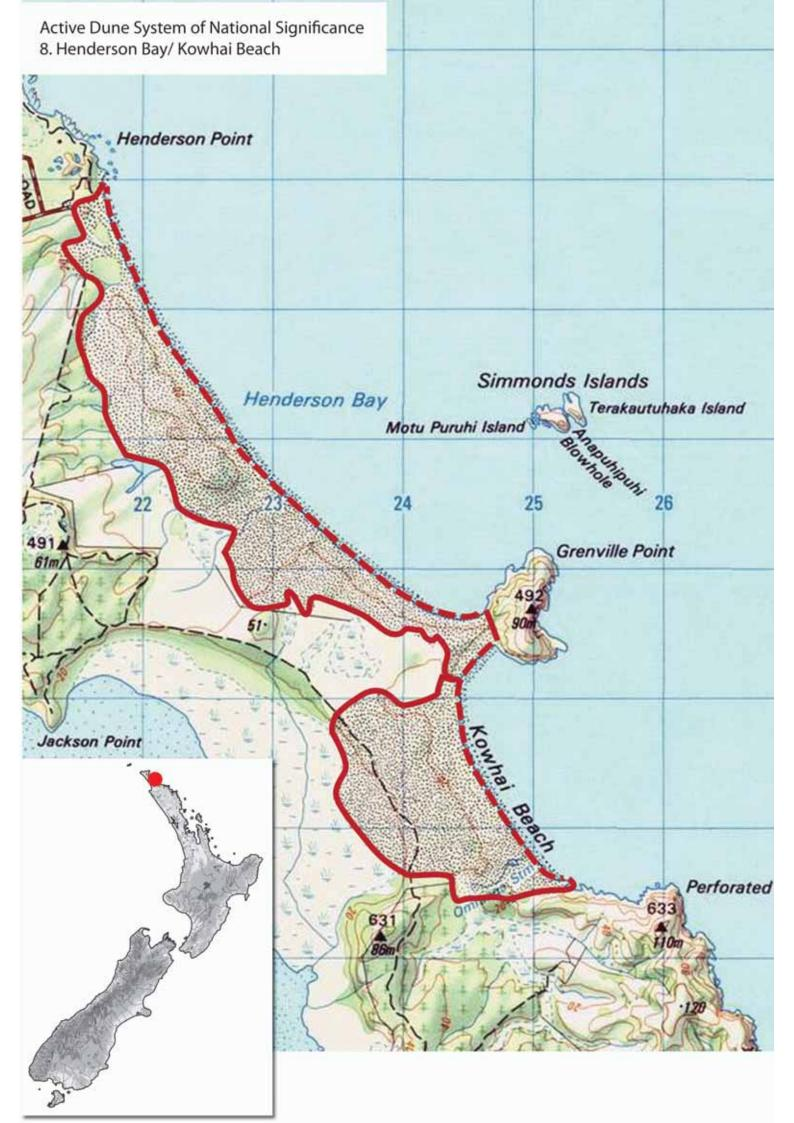


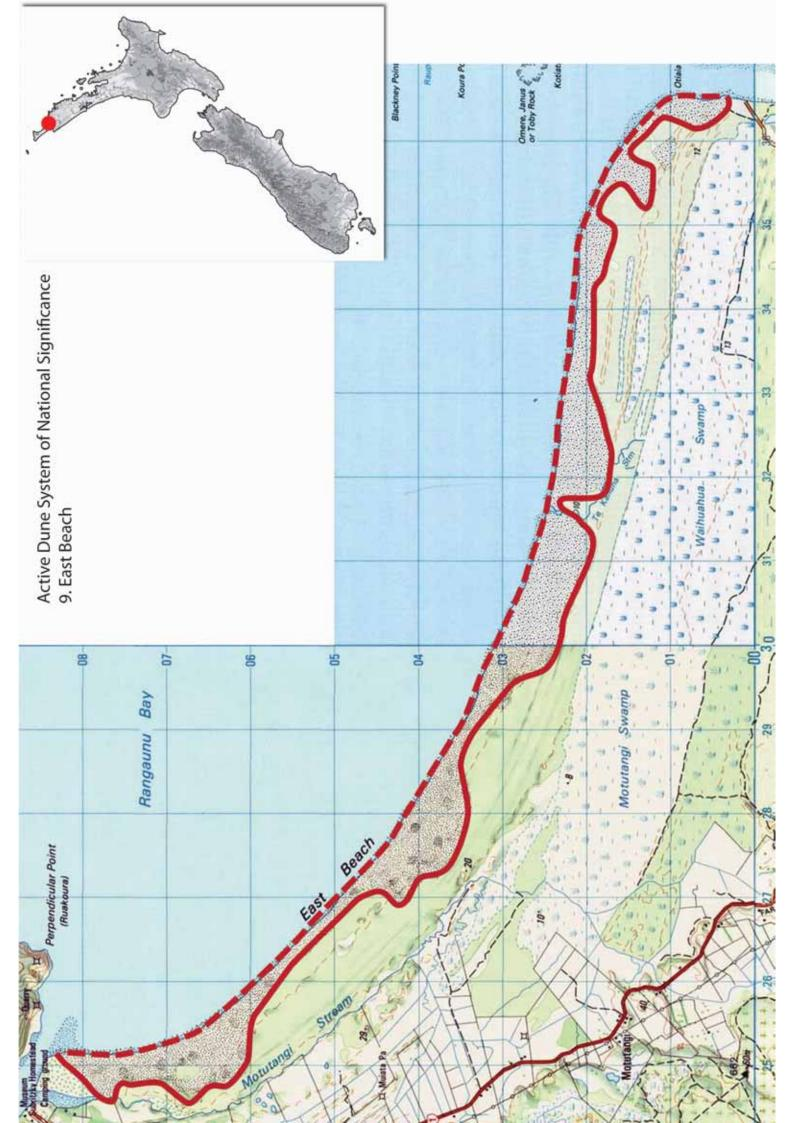


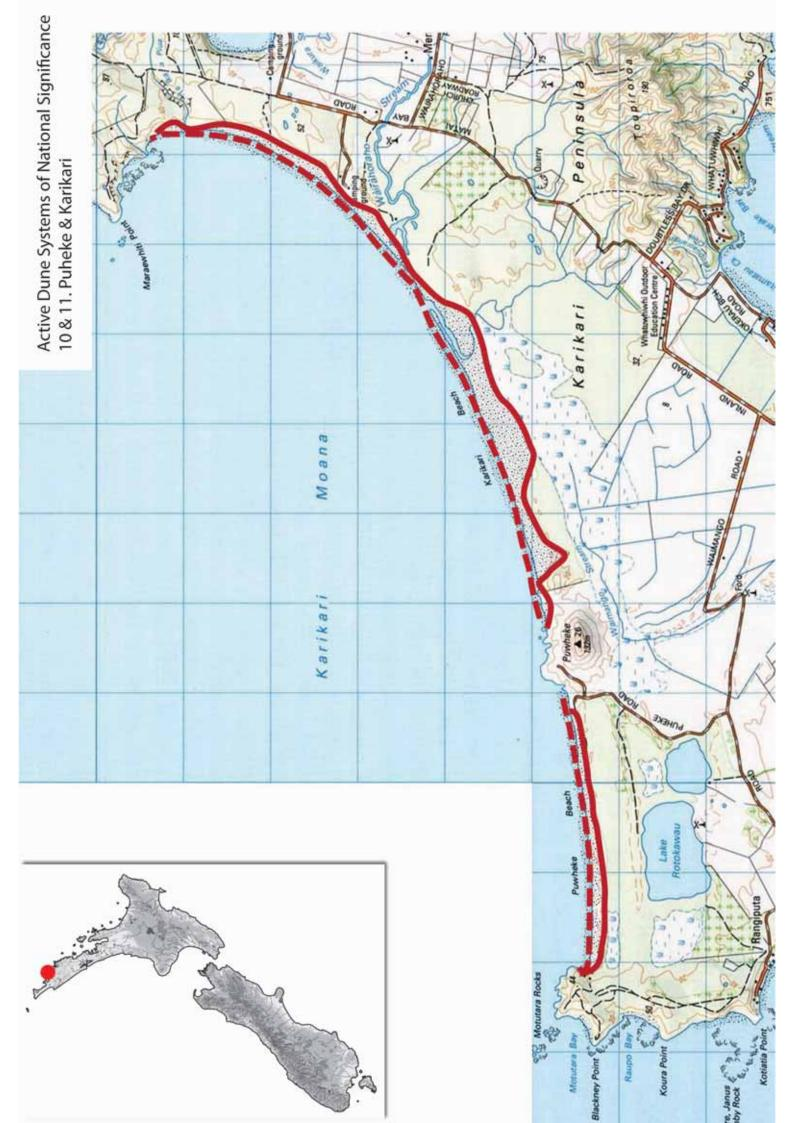


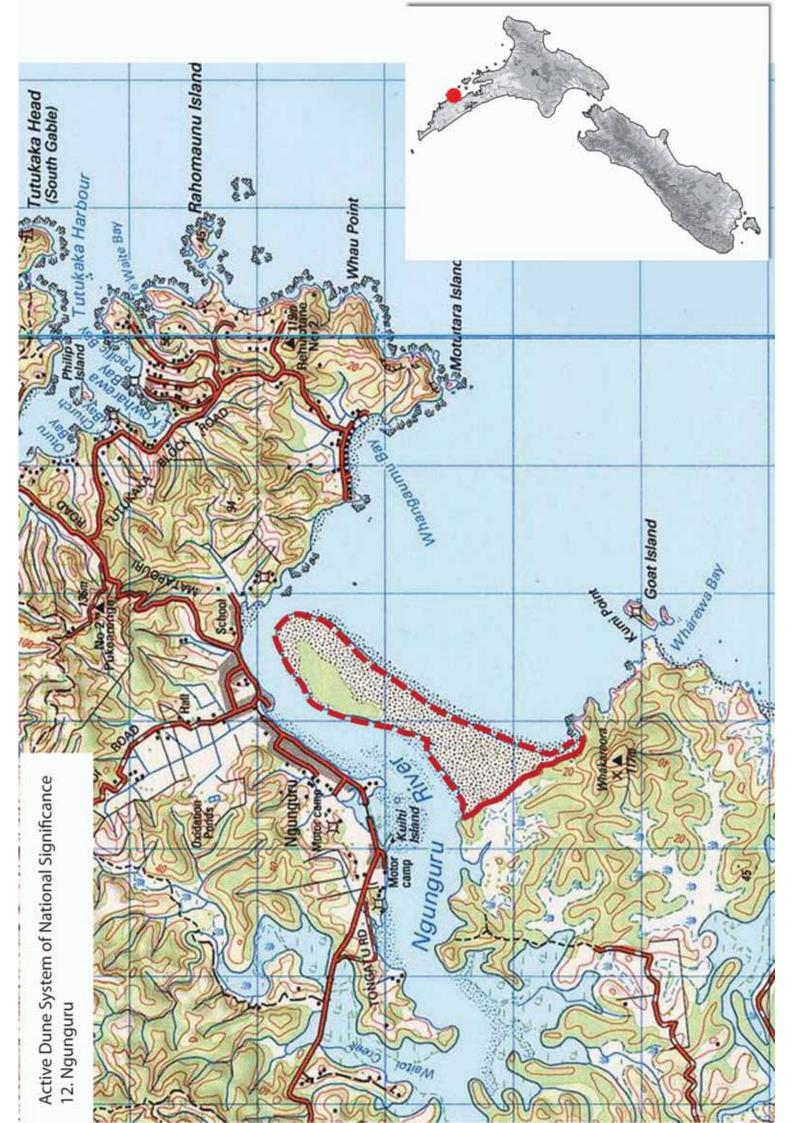


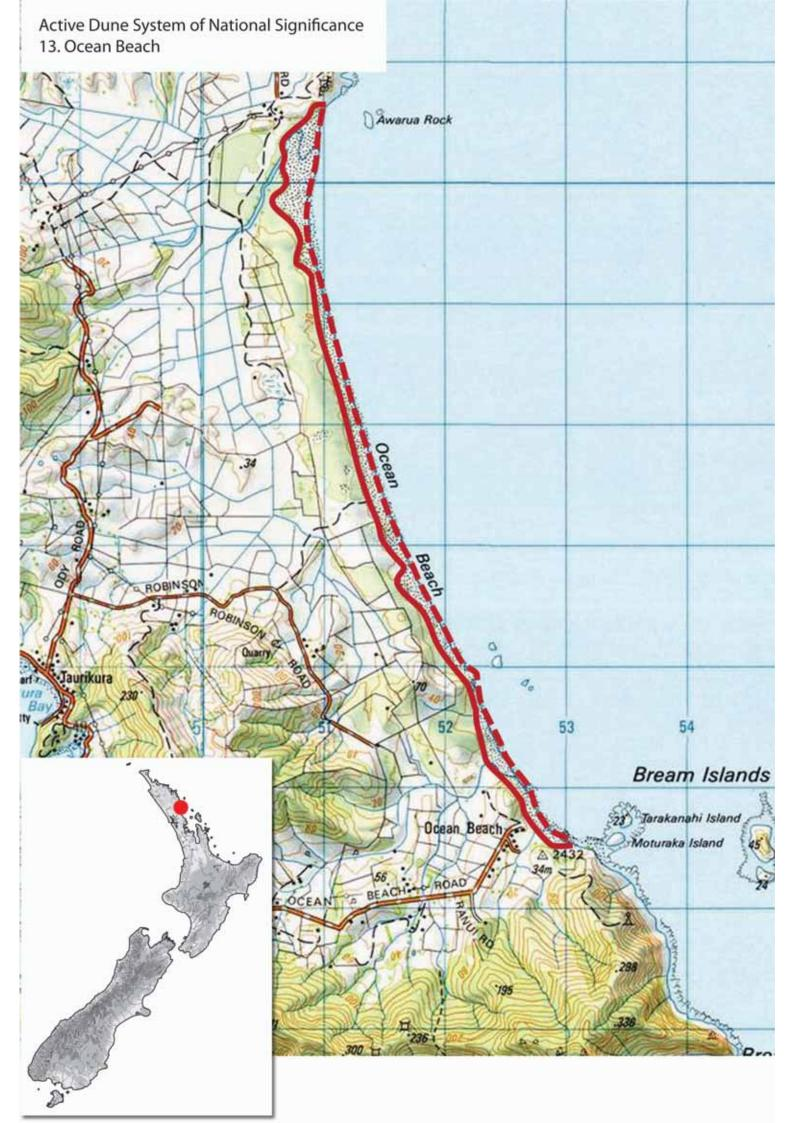


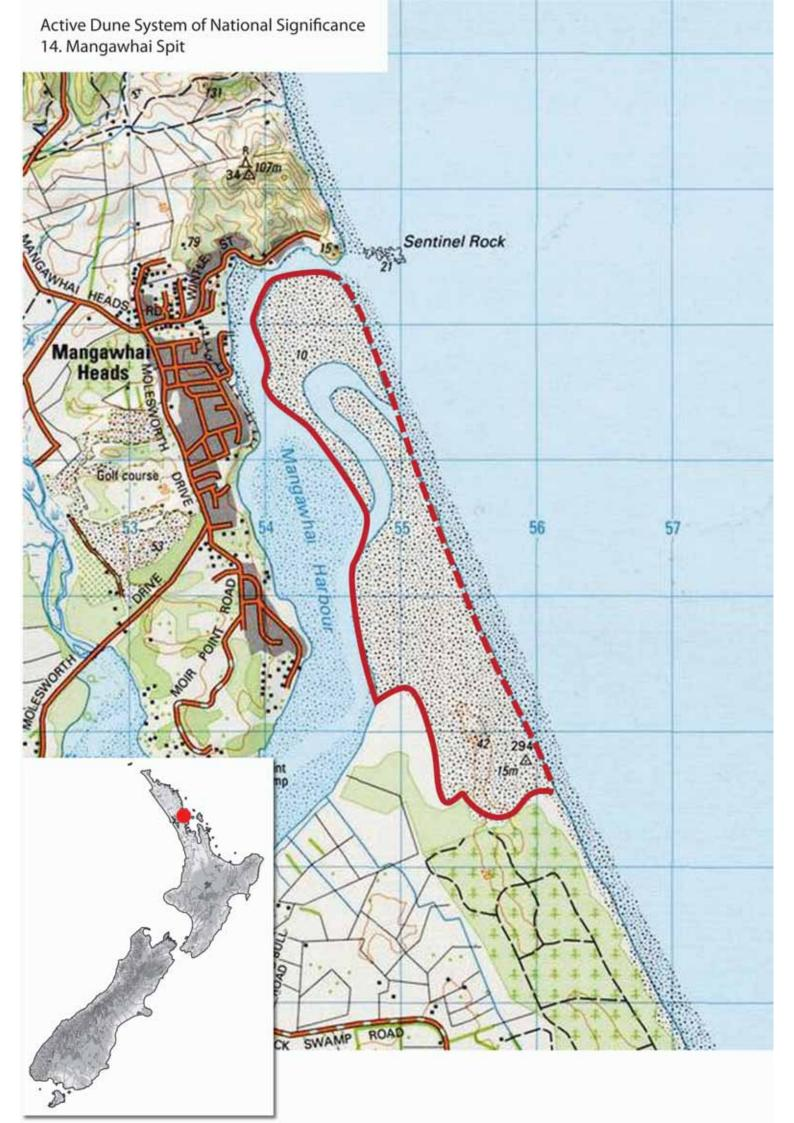




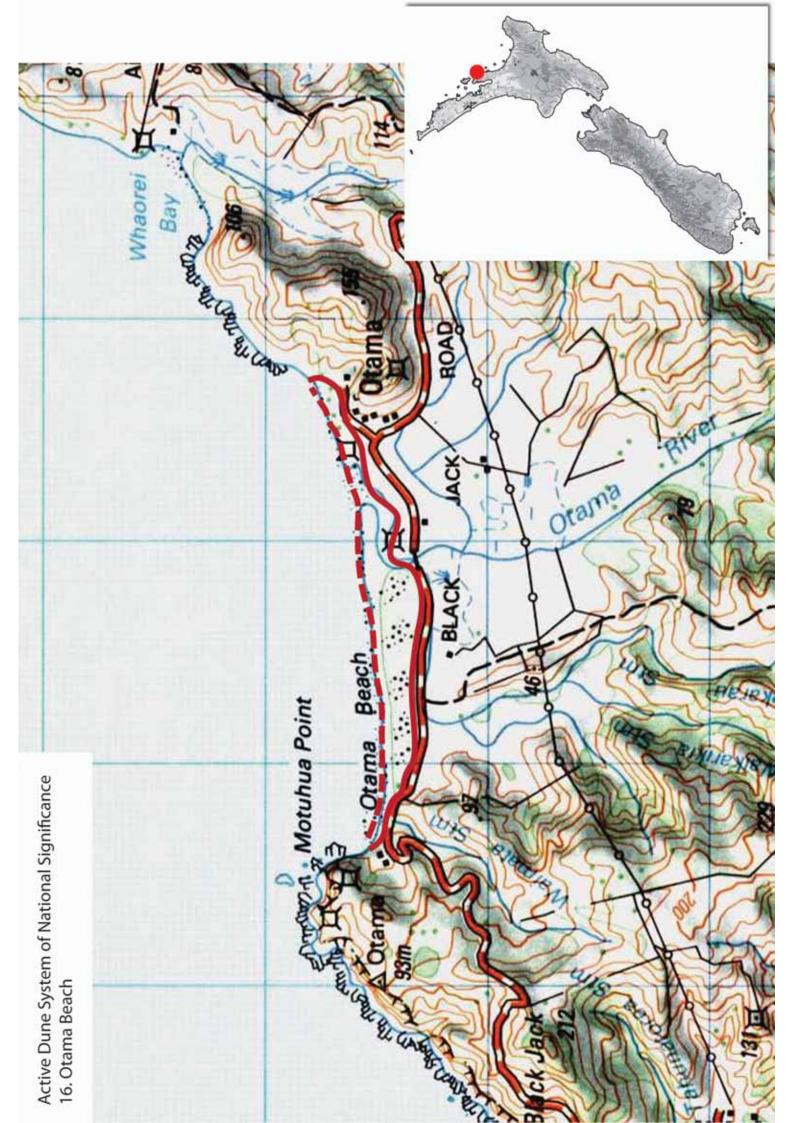


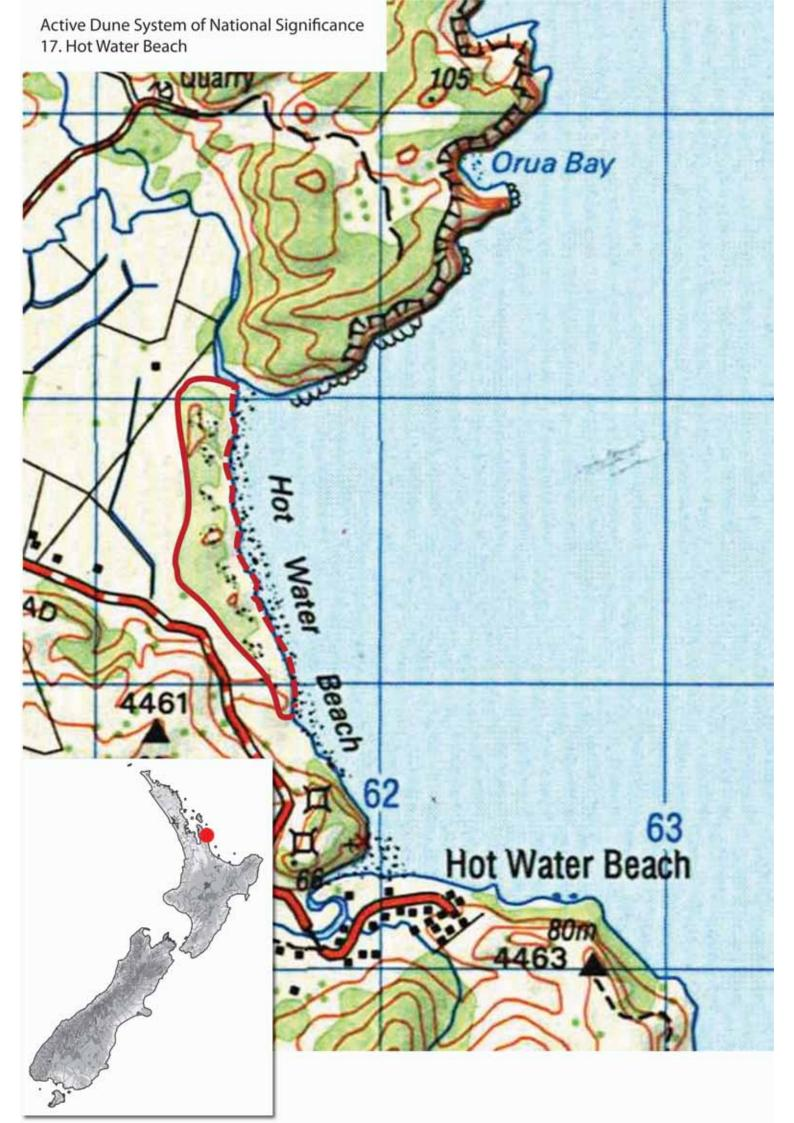


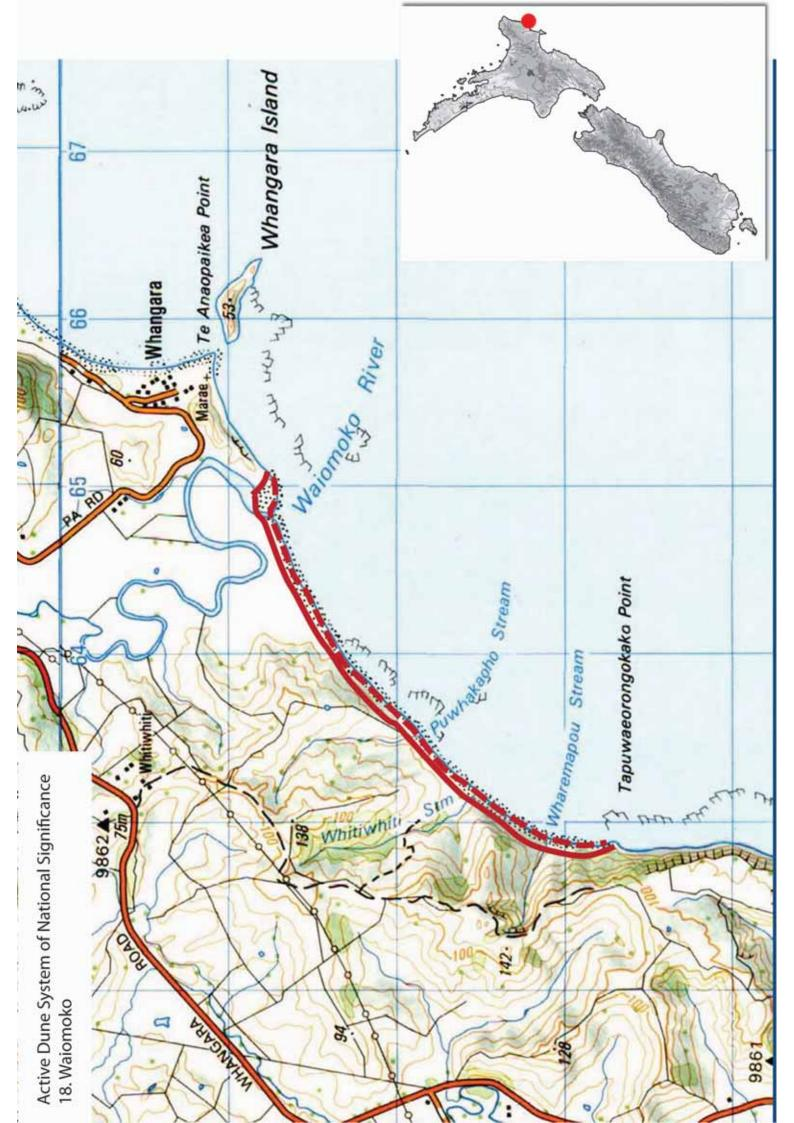


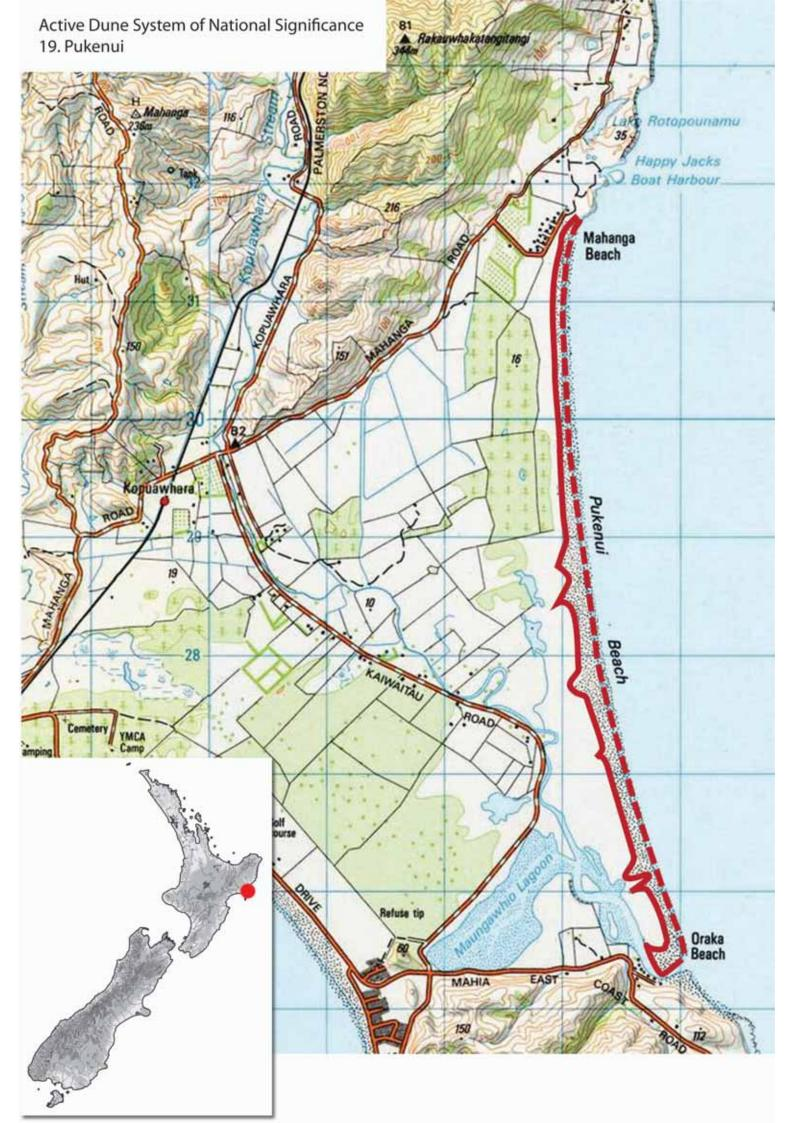


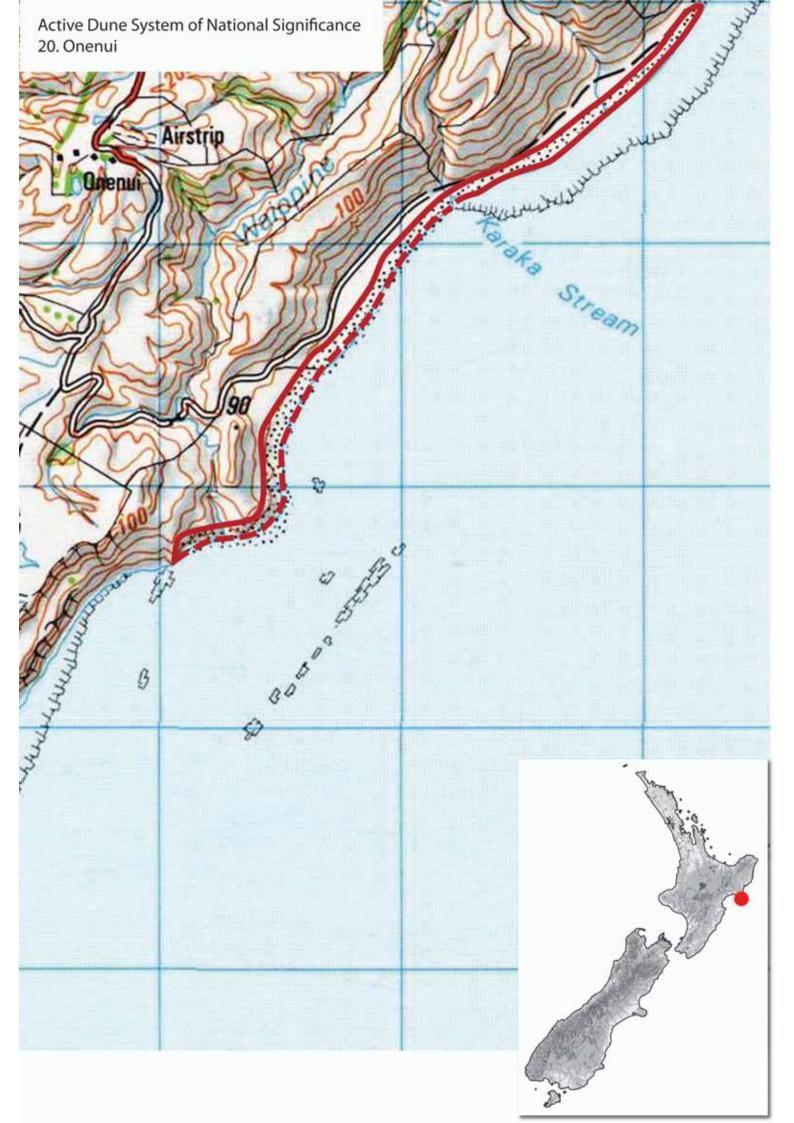


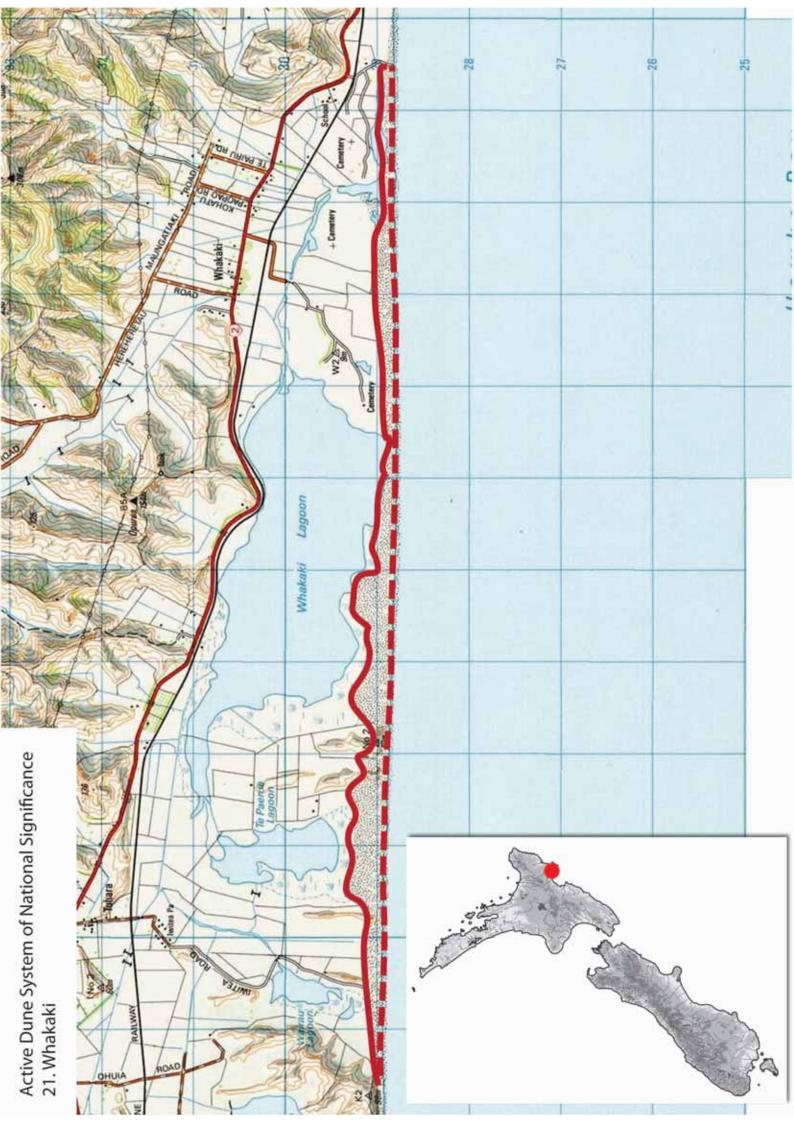


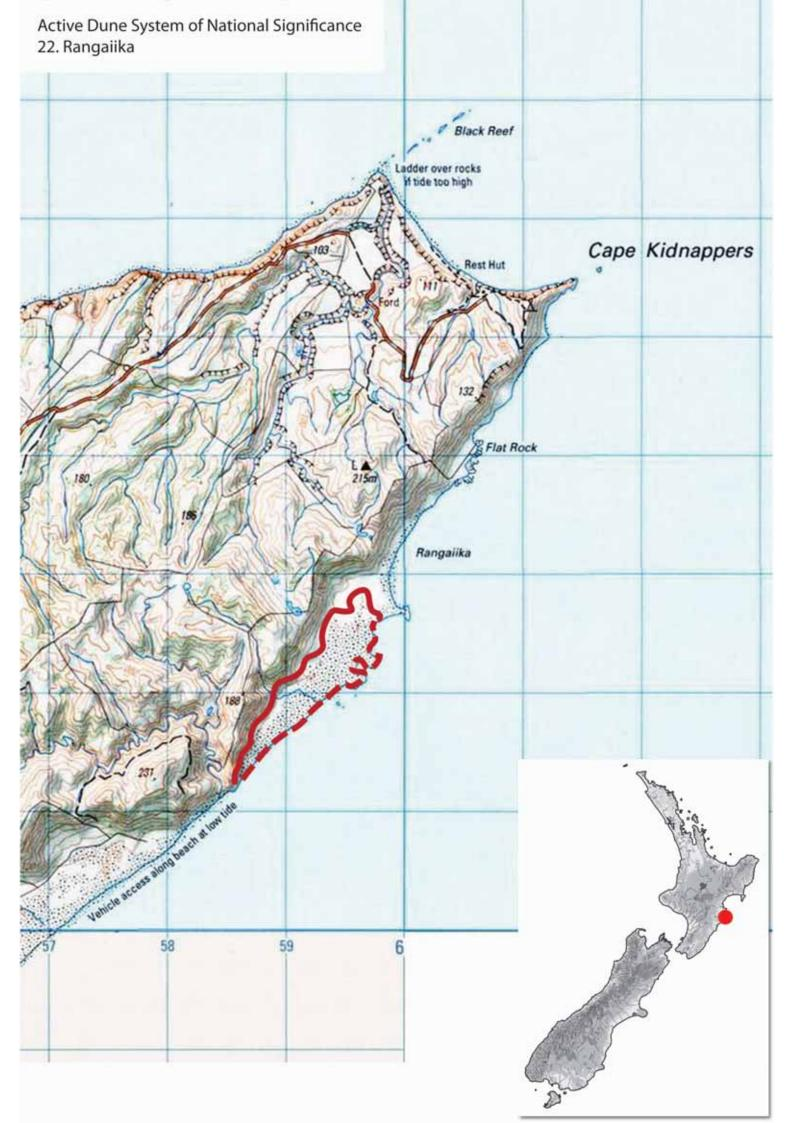


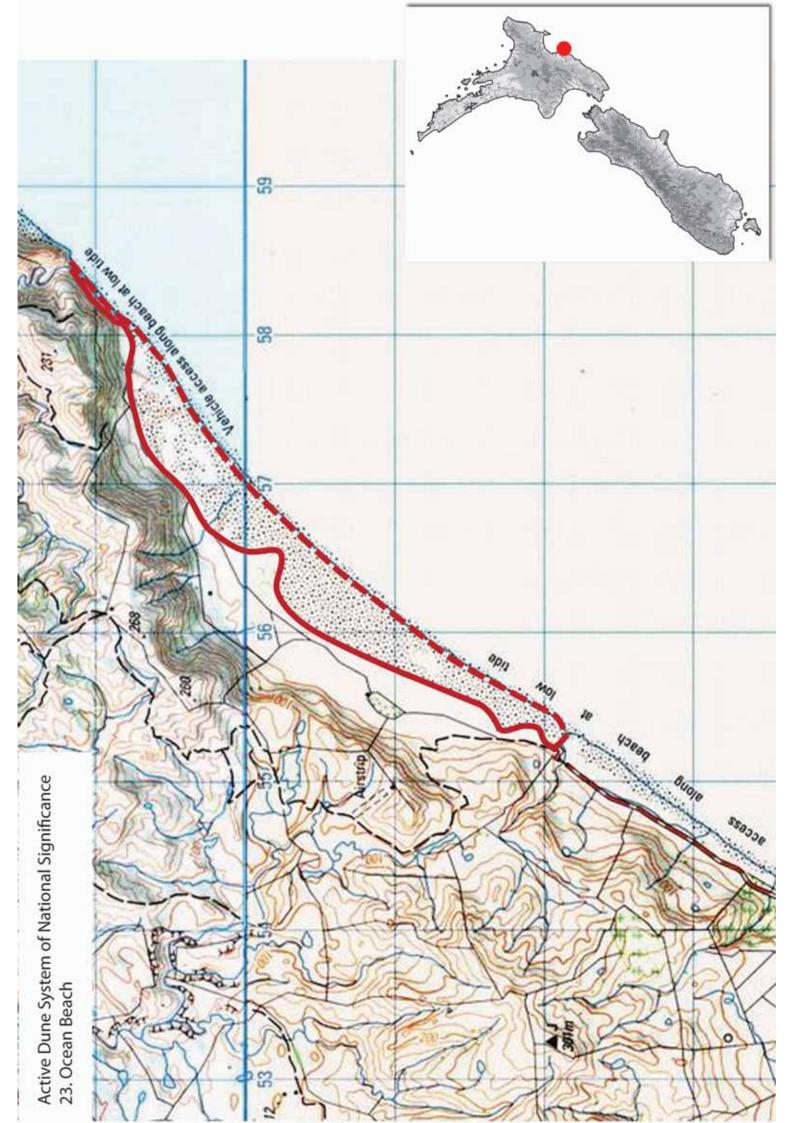




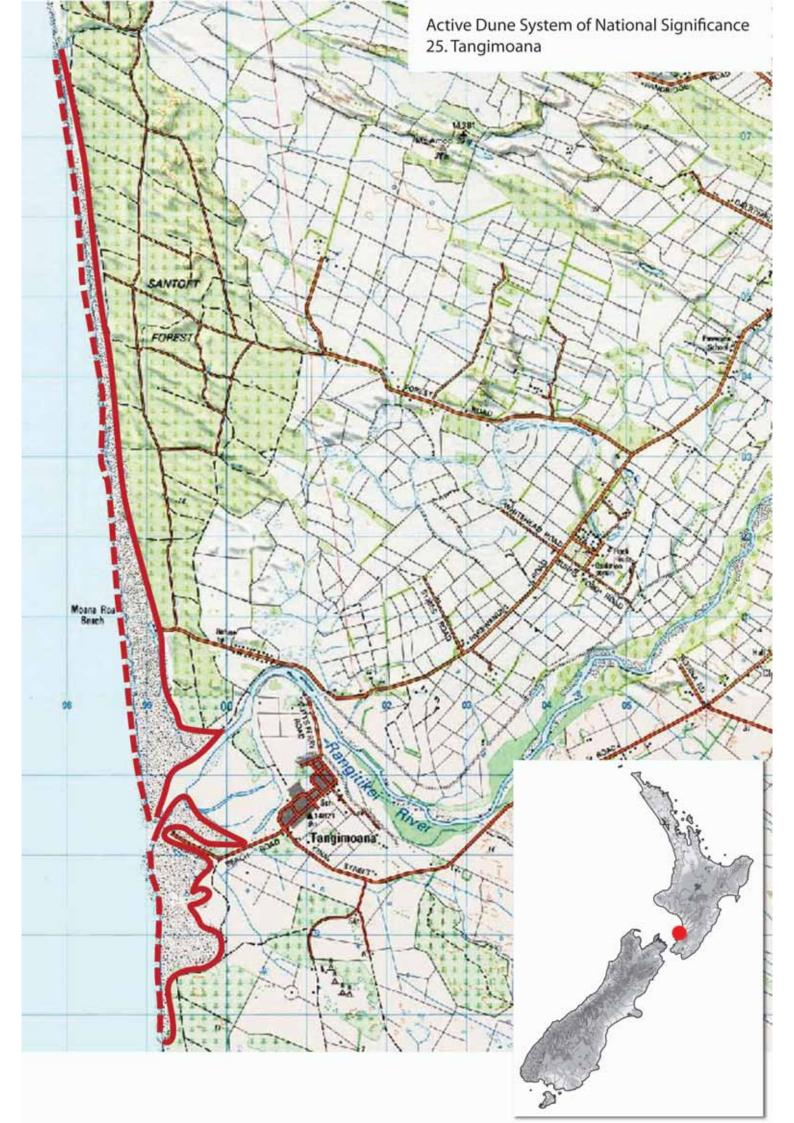


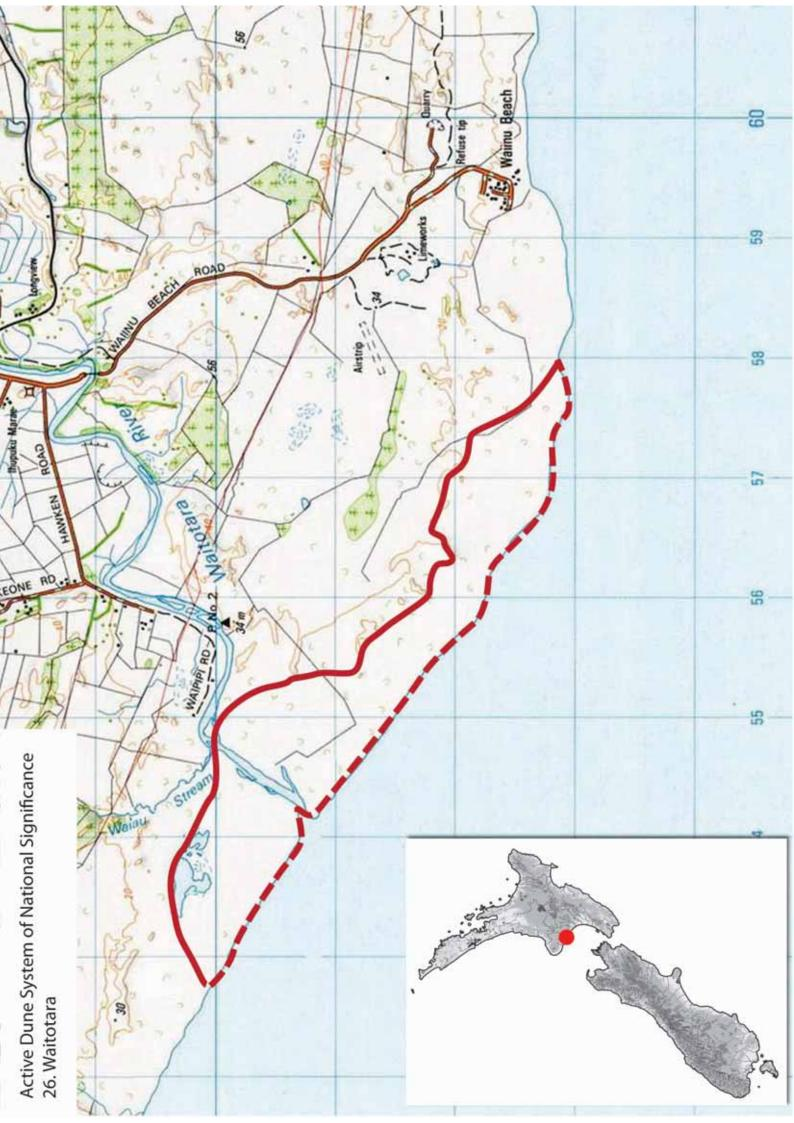


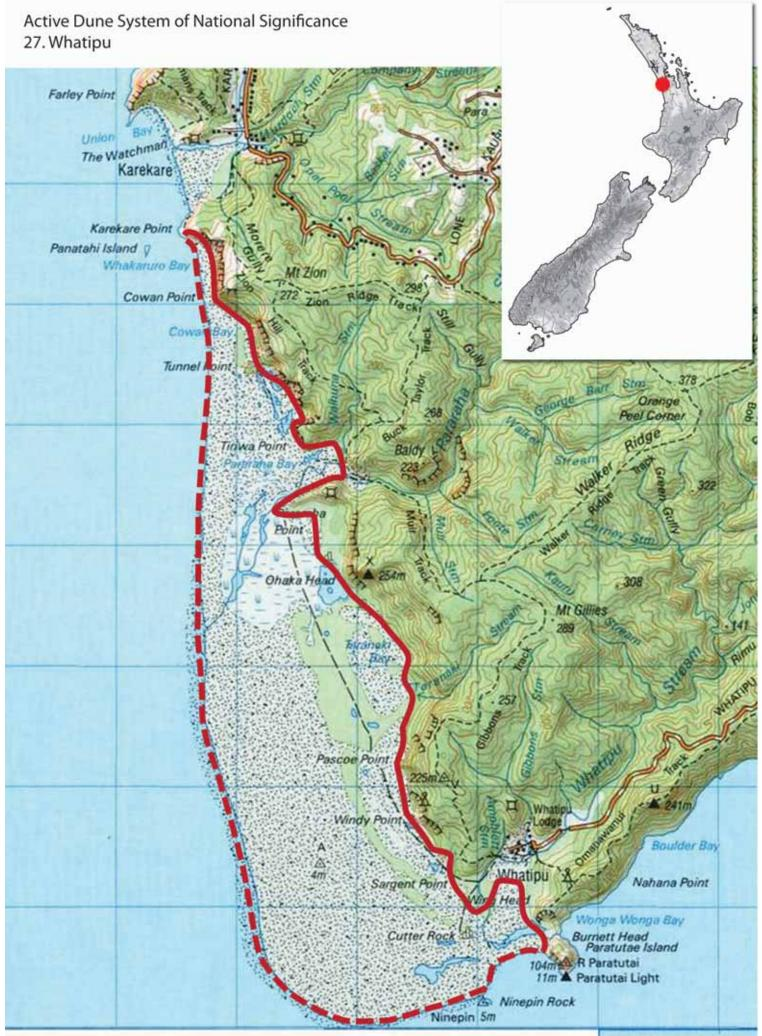


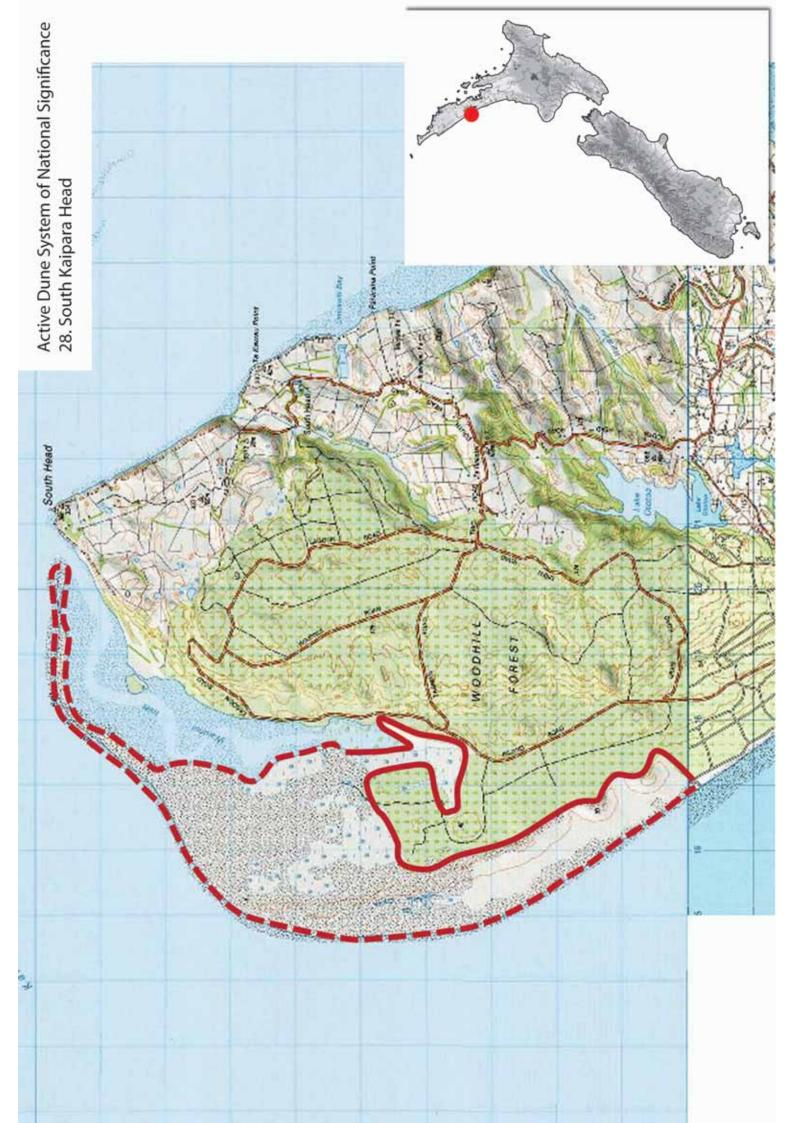


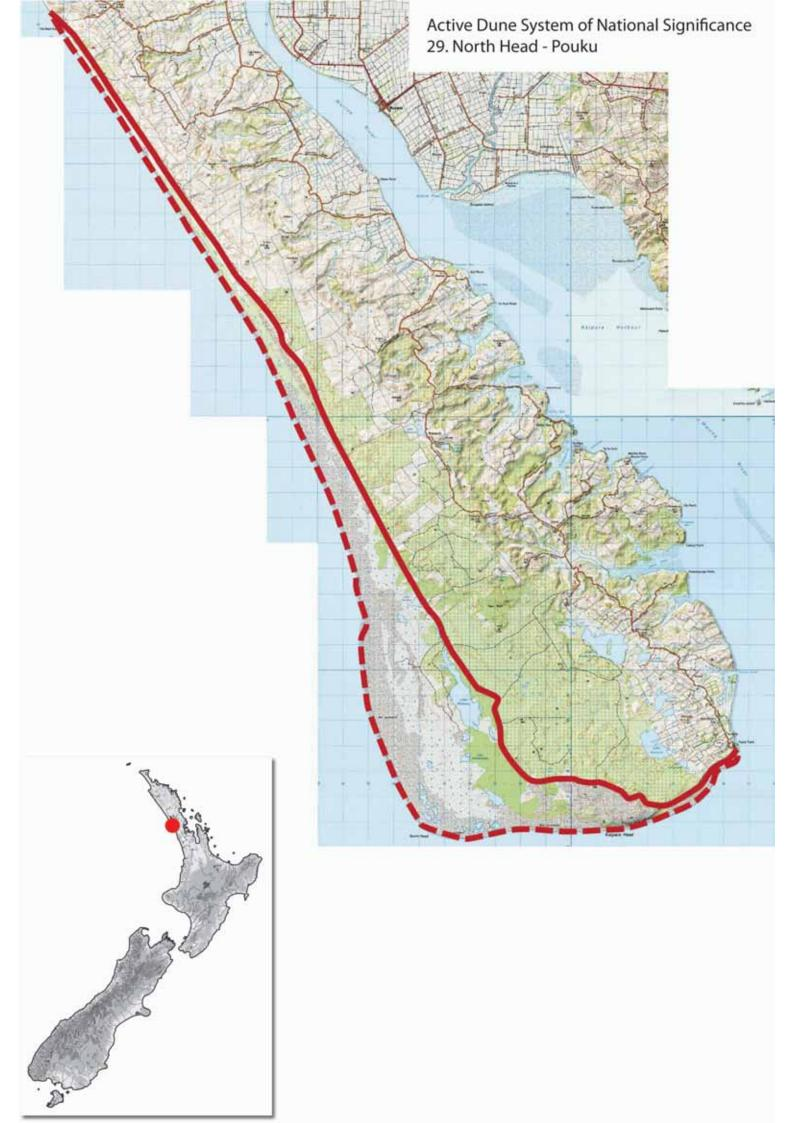


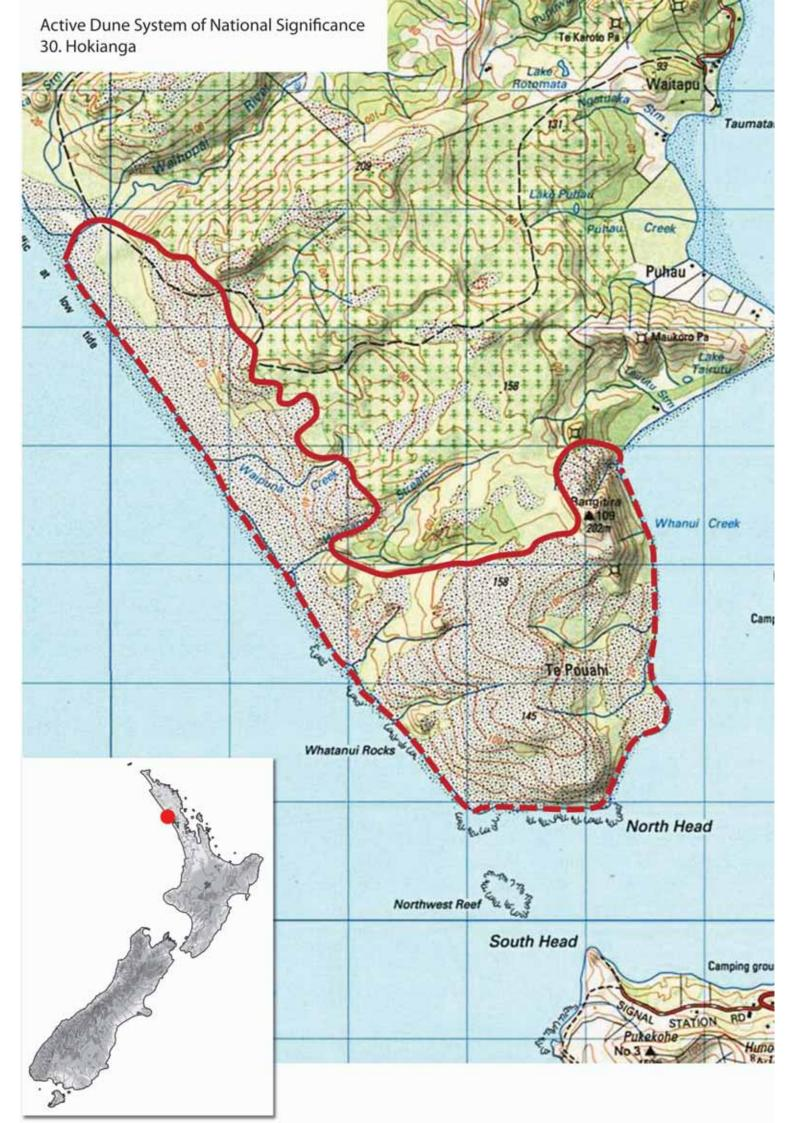


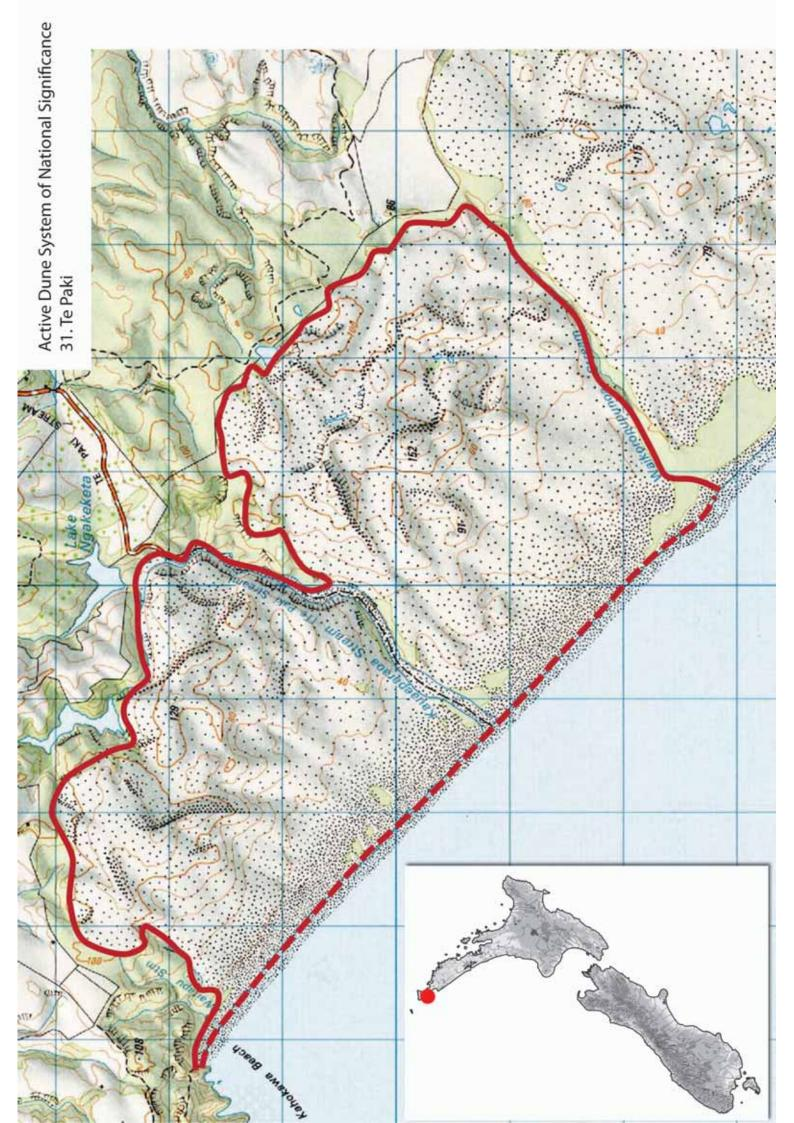


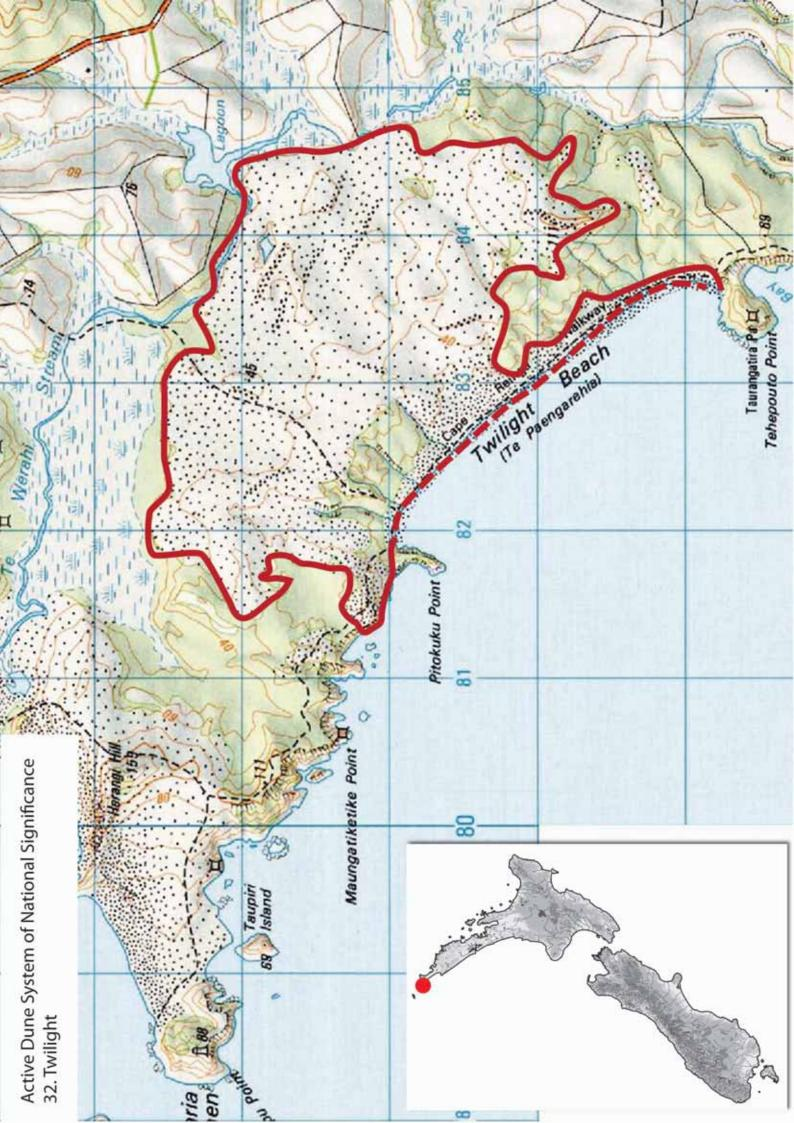




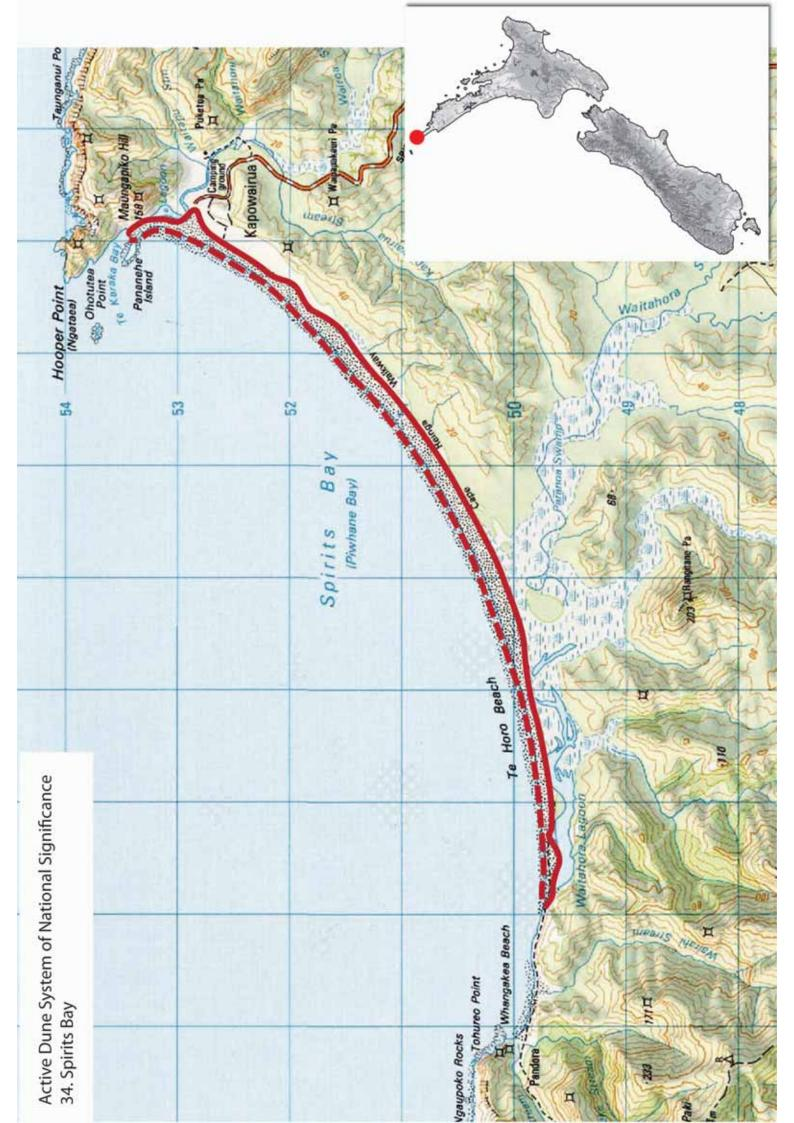


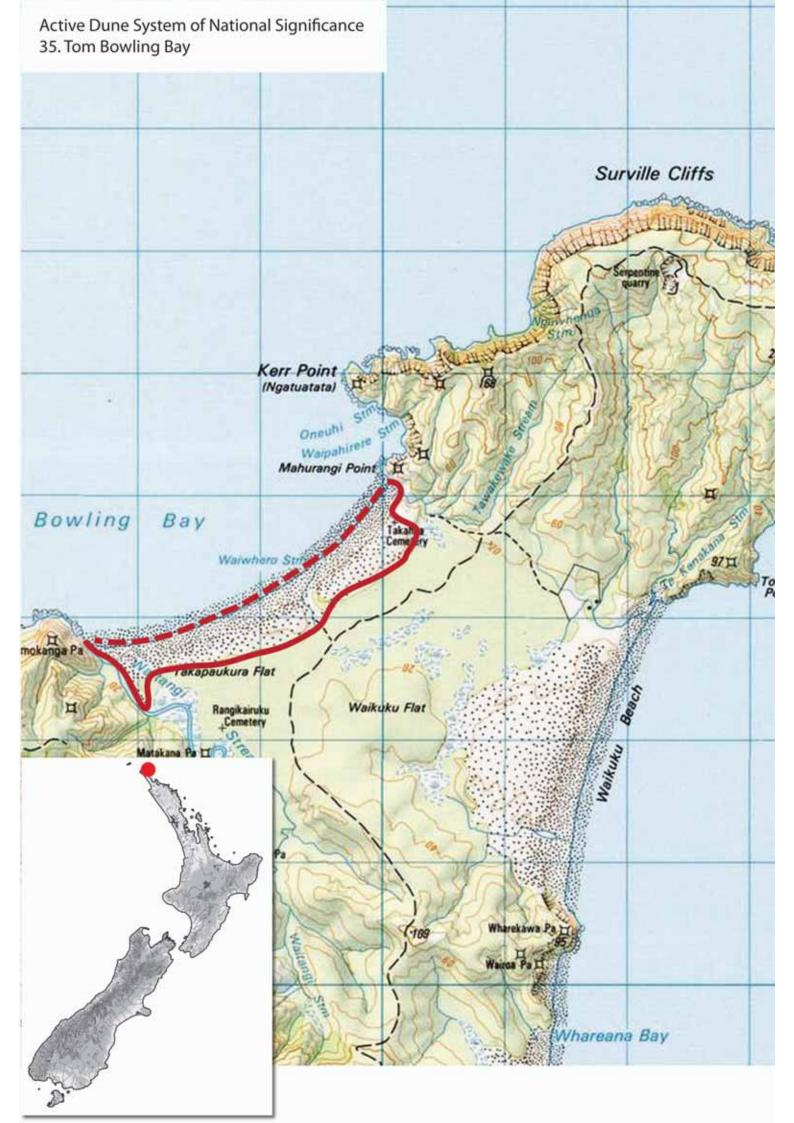


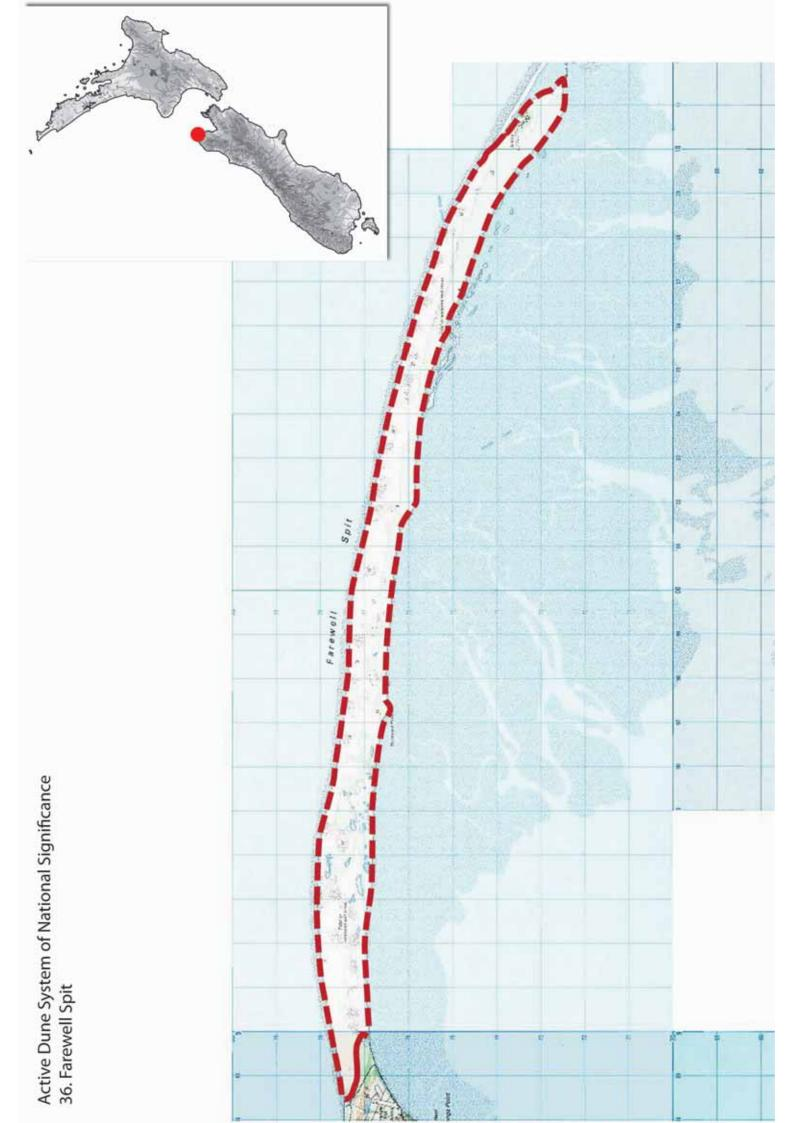






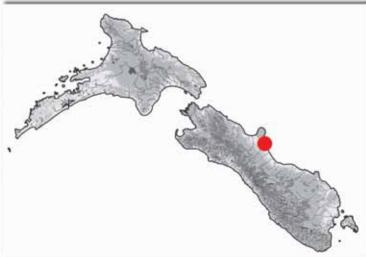


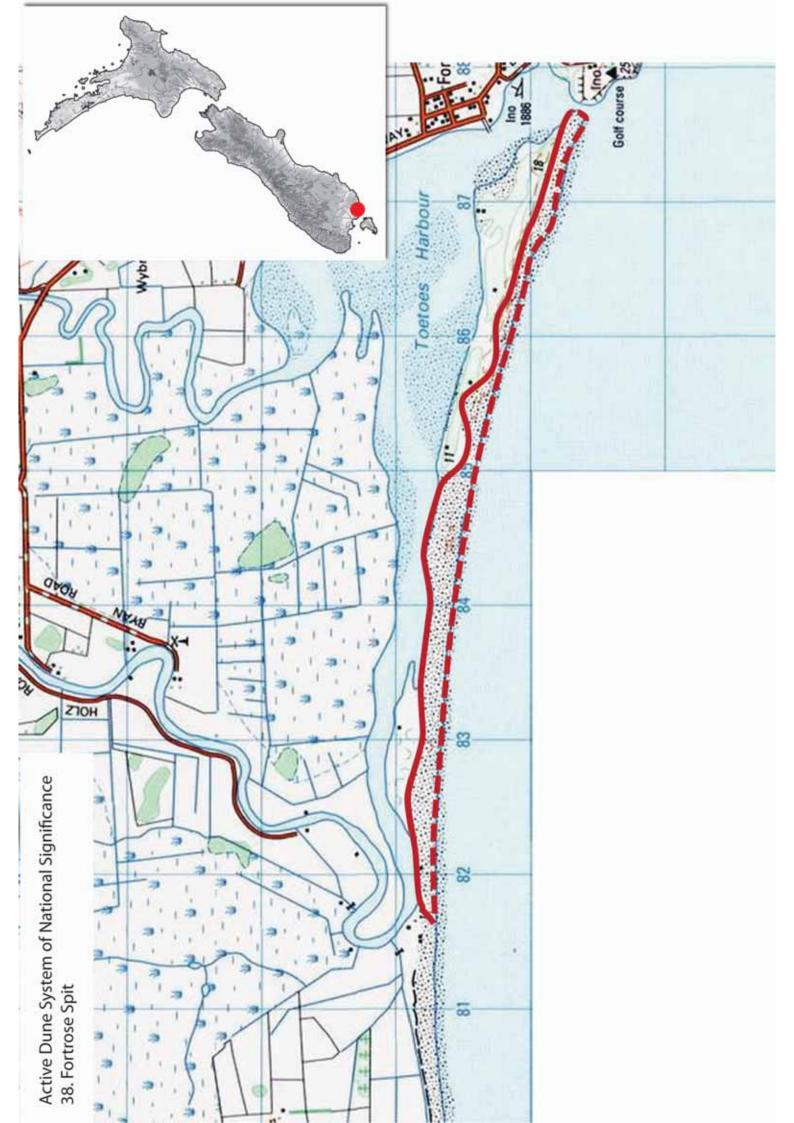


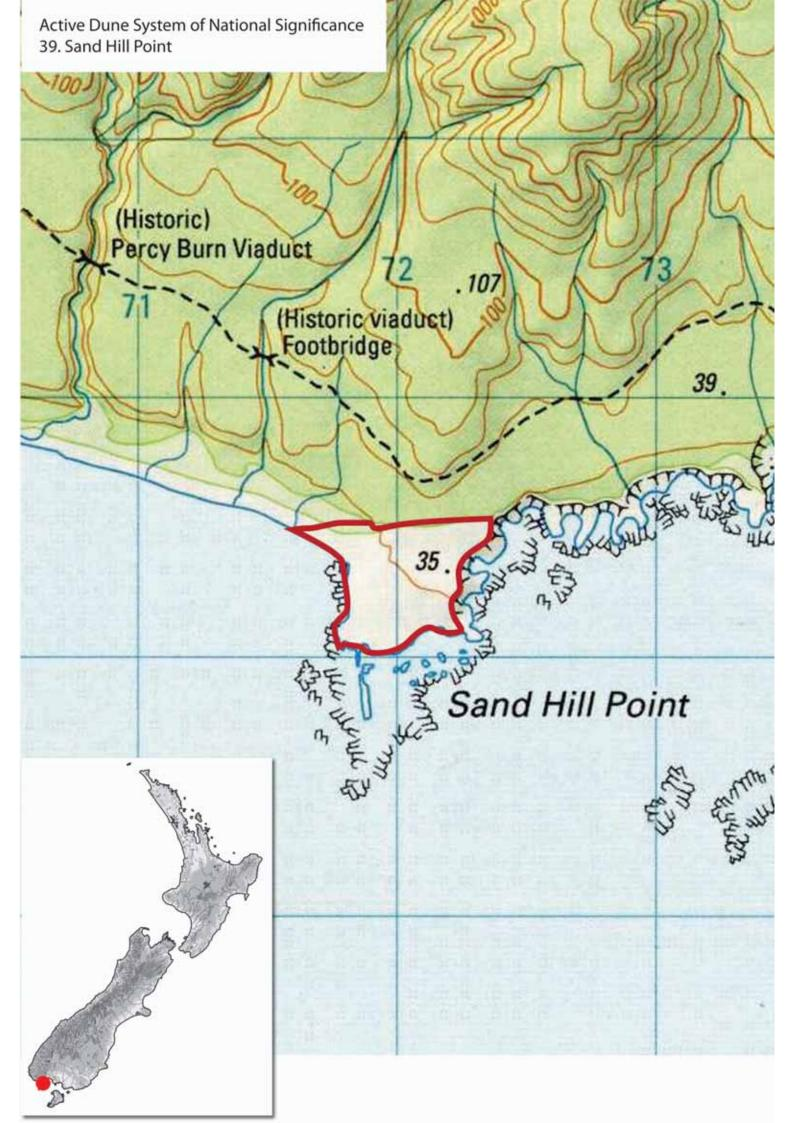


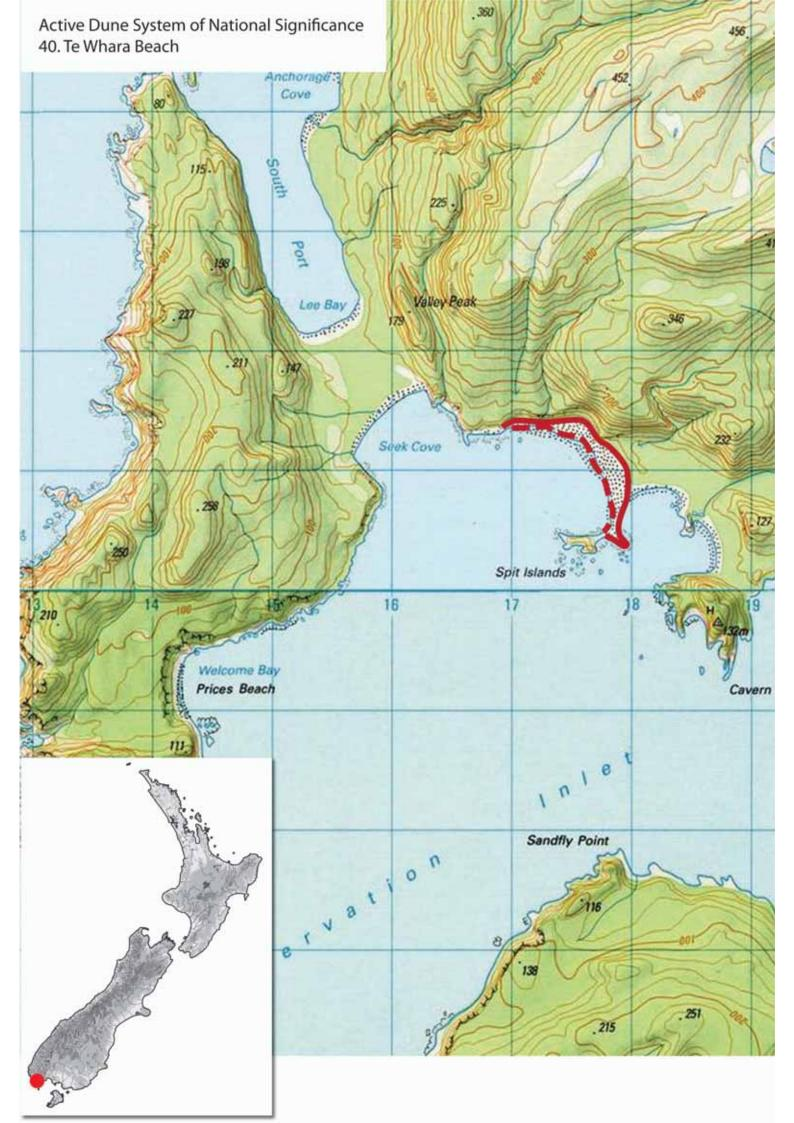
Active Dune System of National Significance 37. Kaitorete Spit

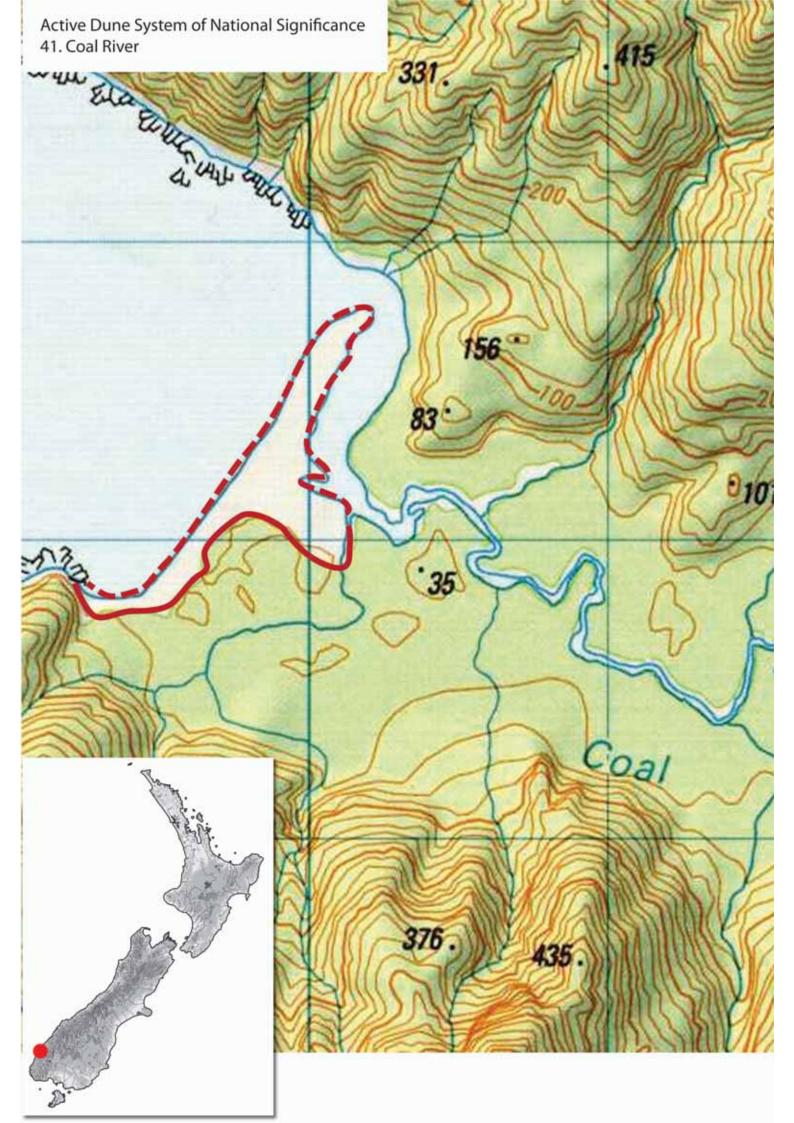


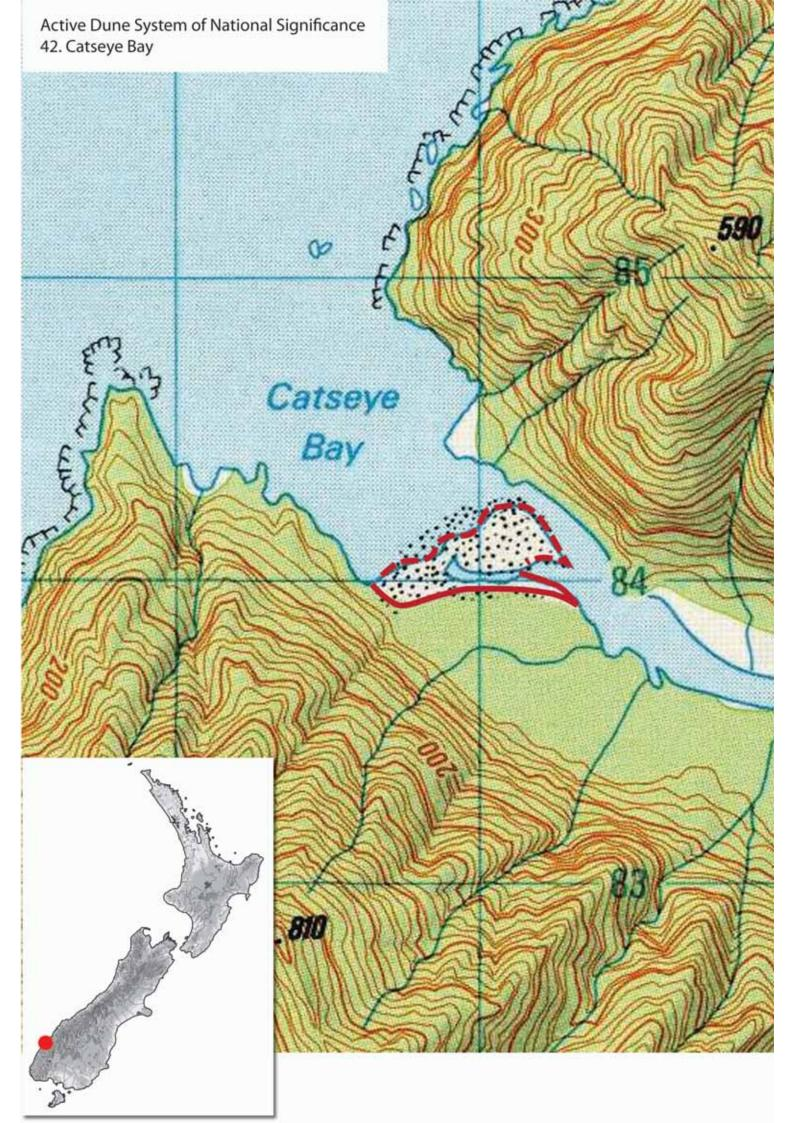


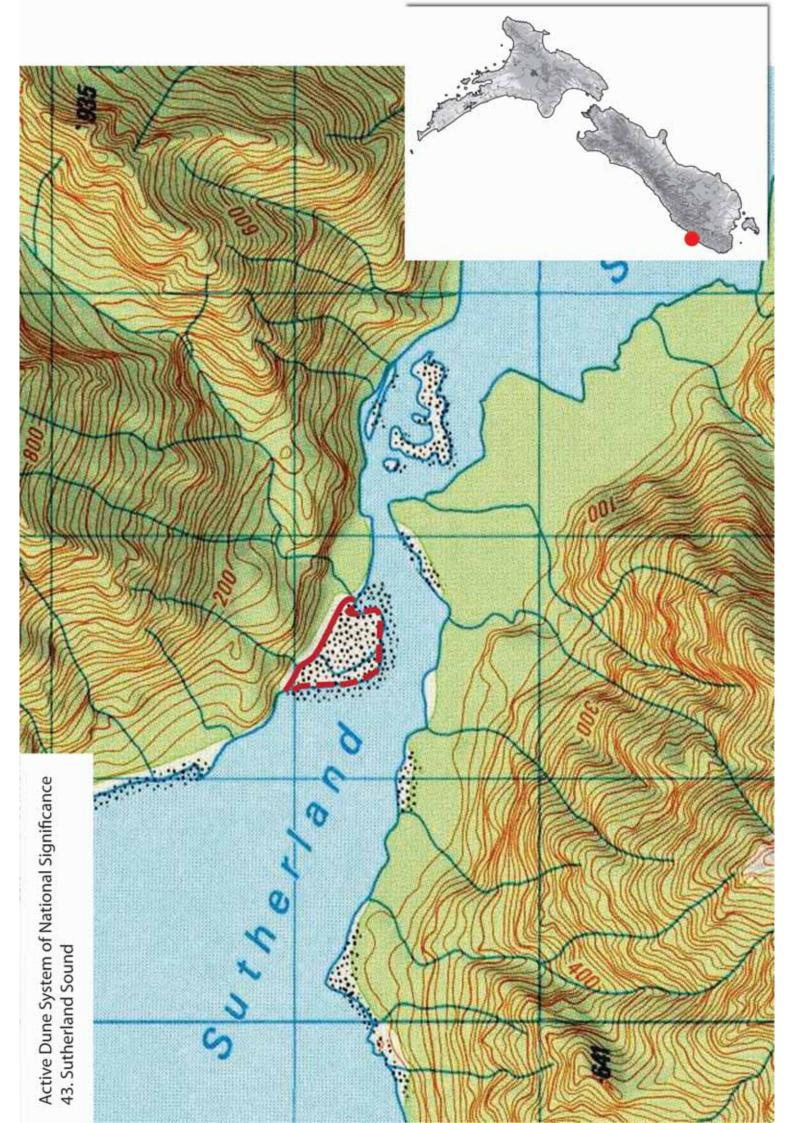


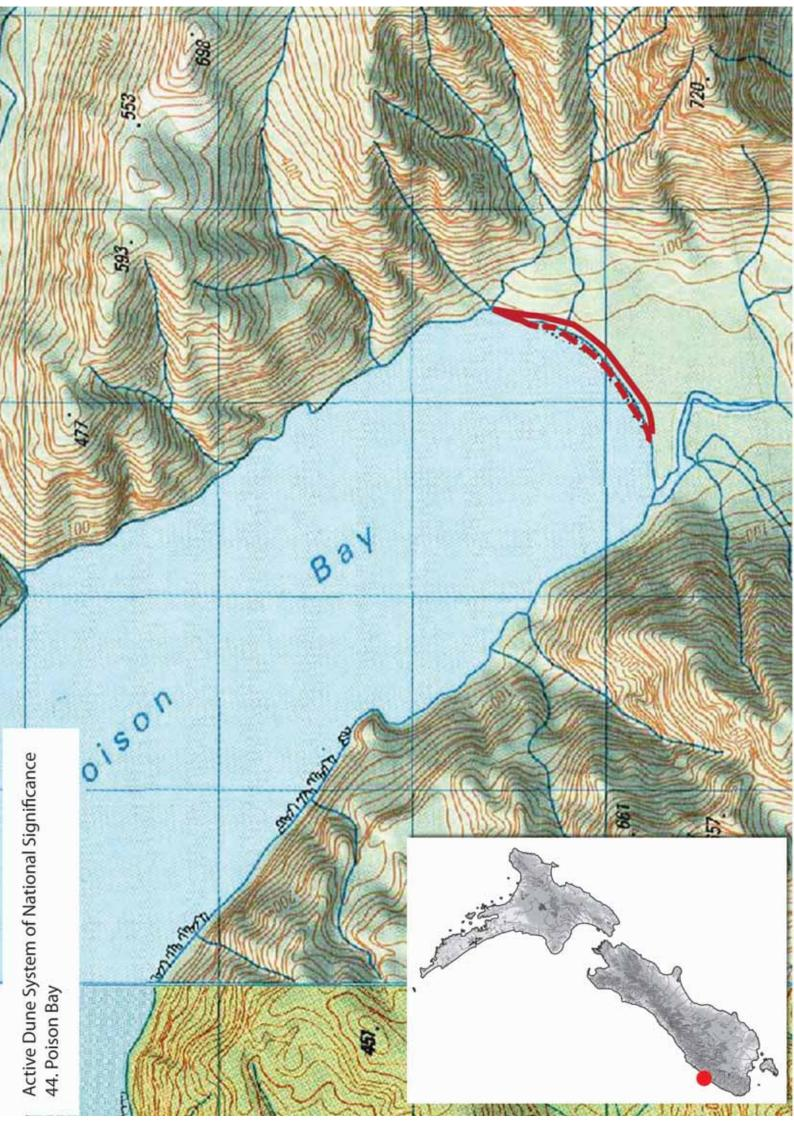


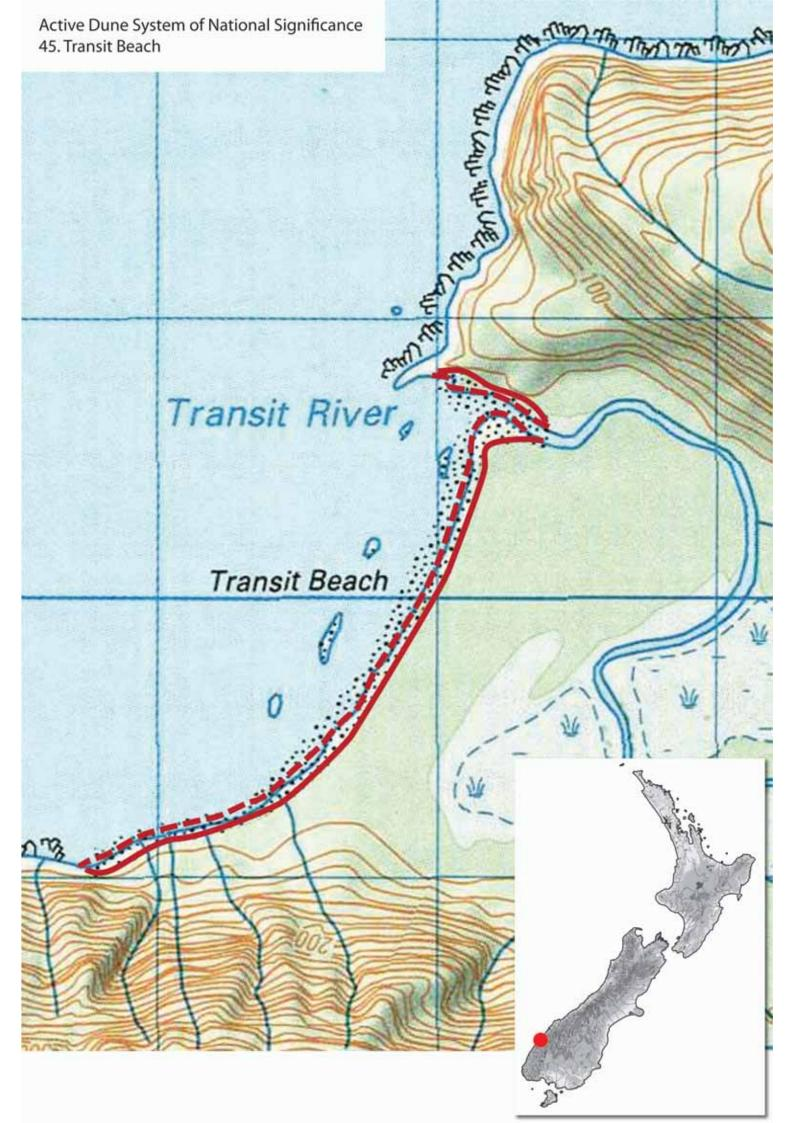


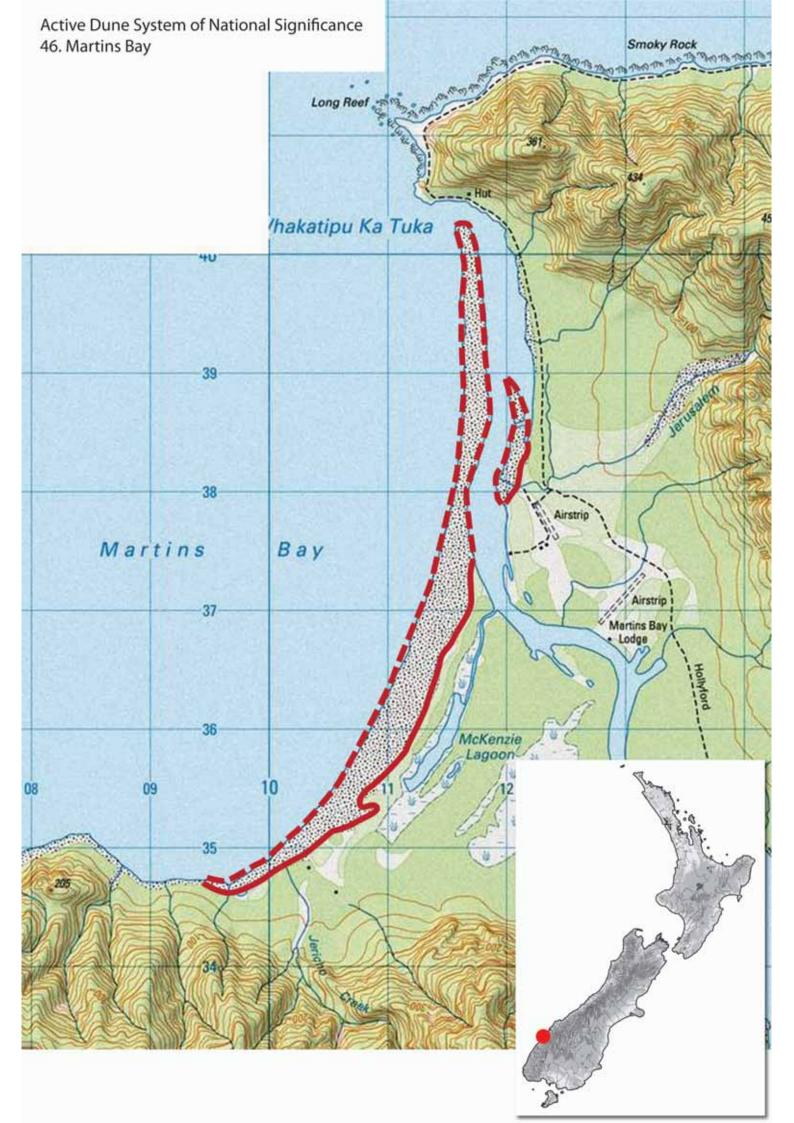


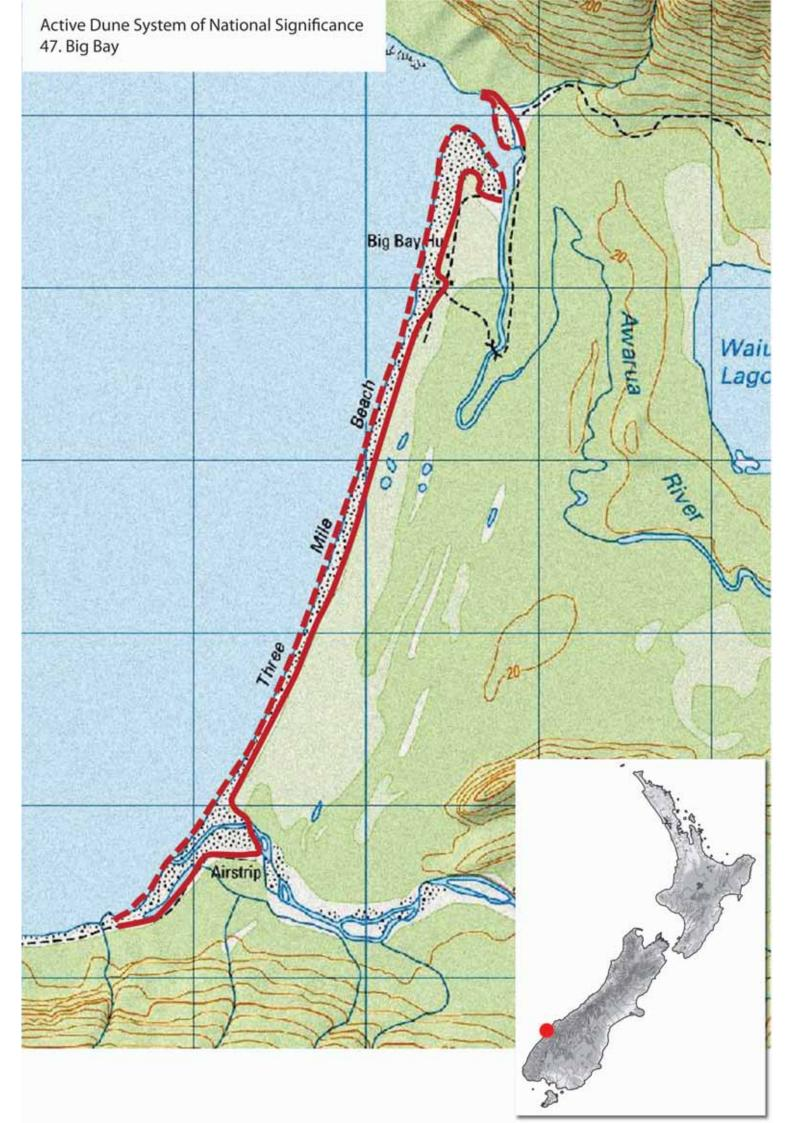


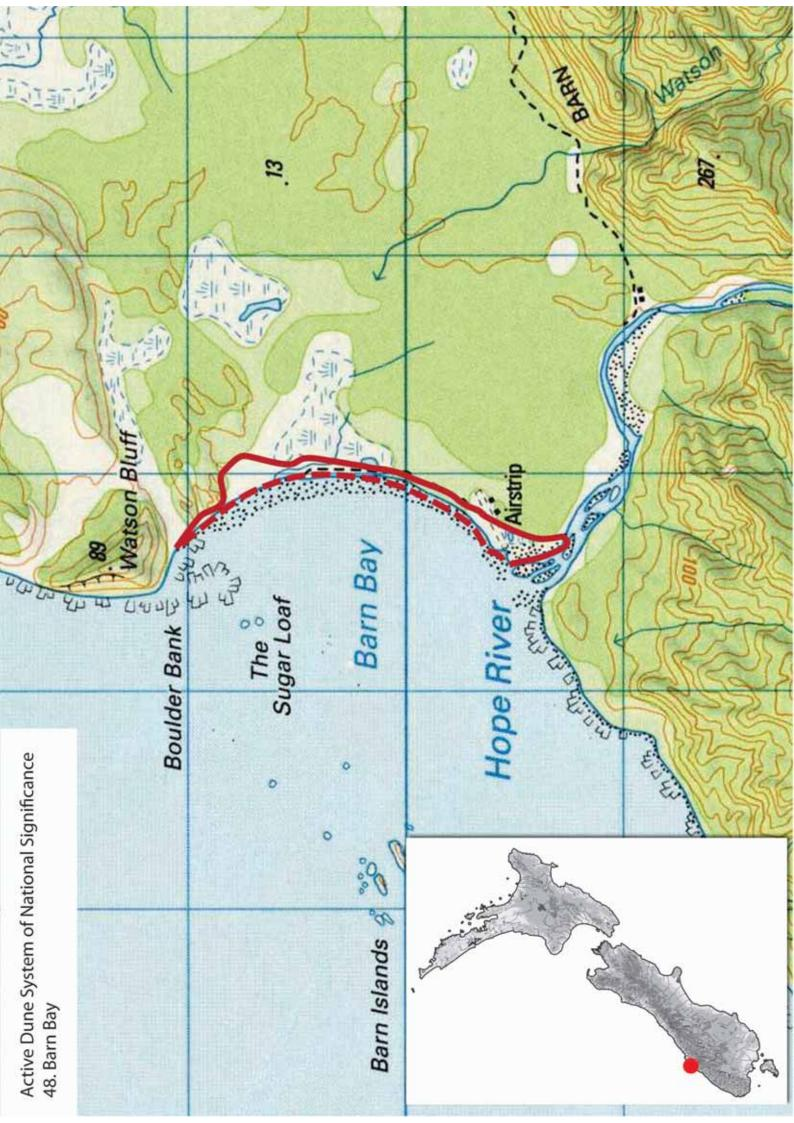


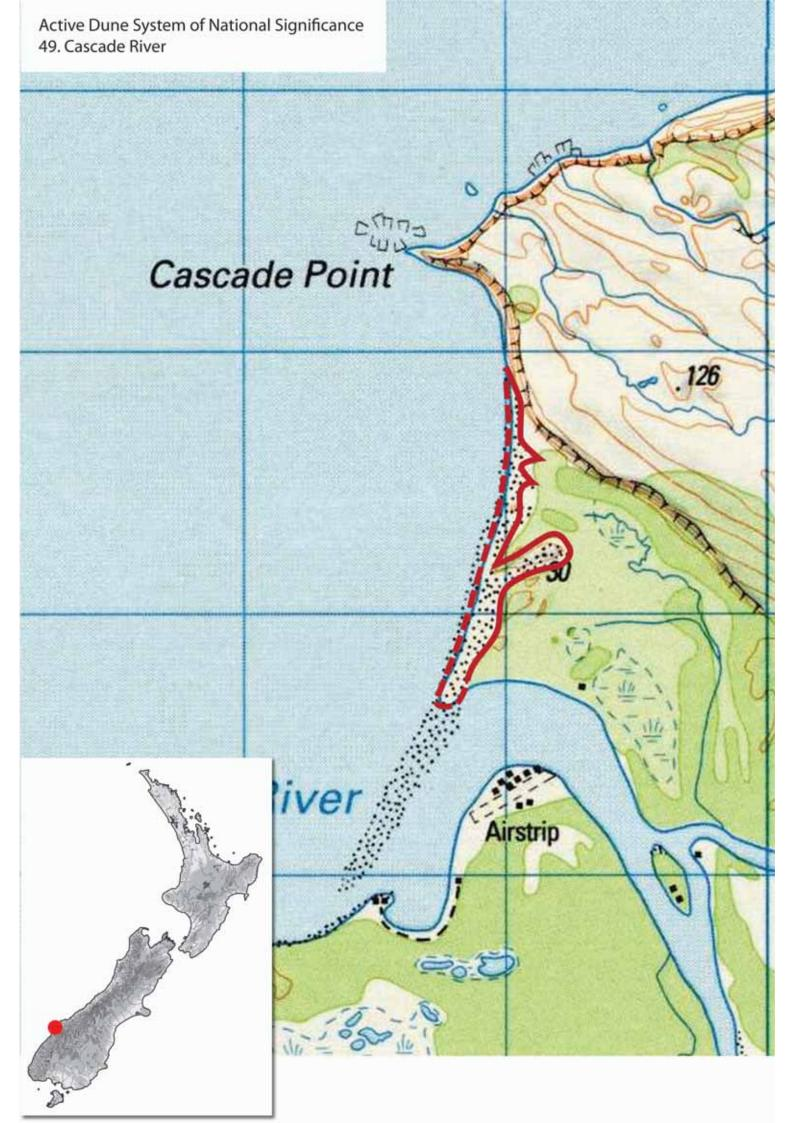


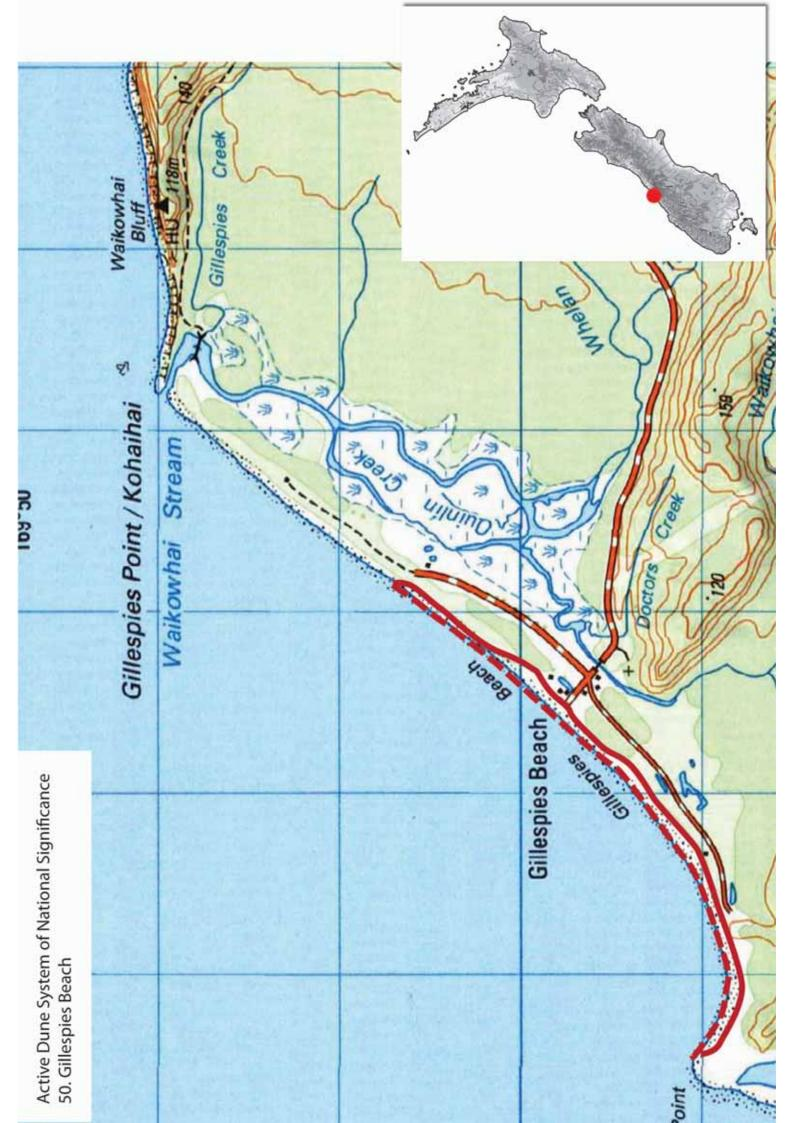


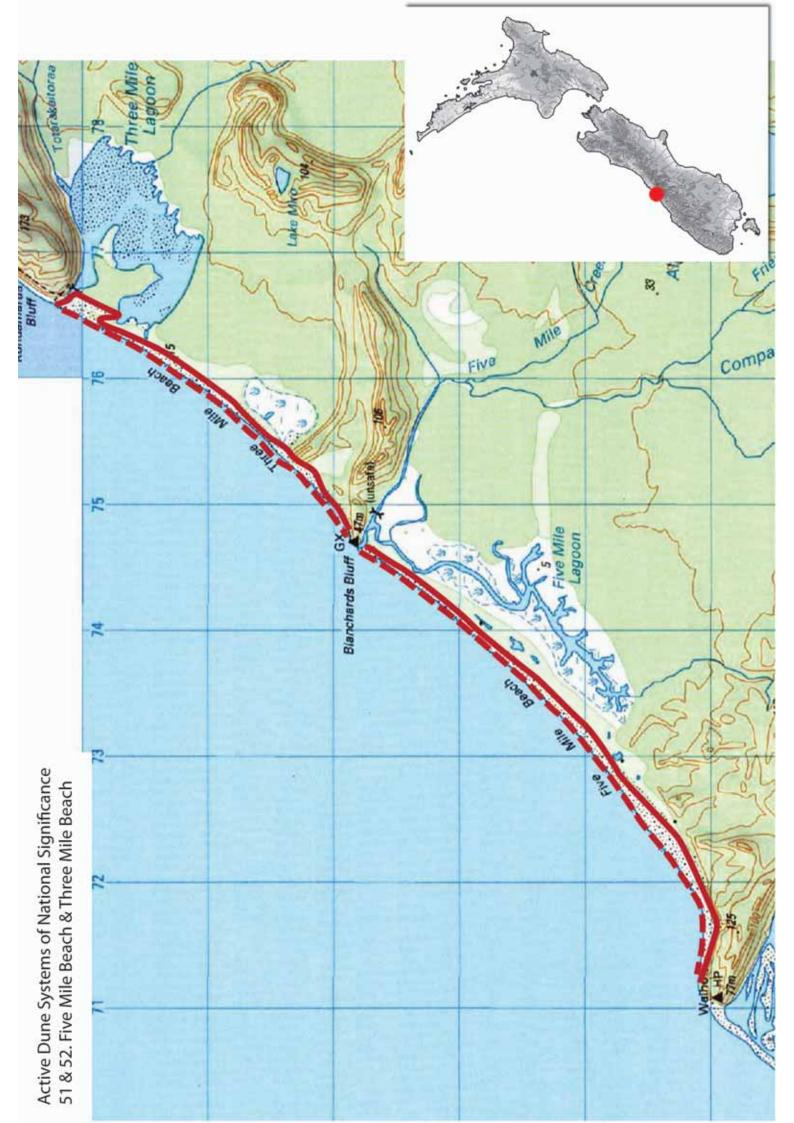




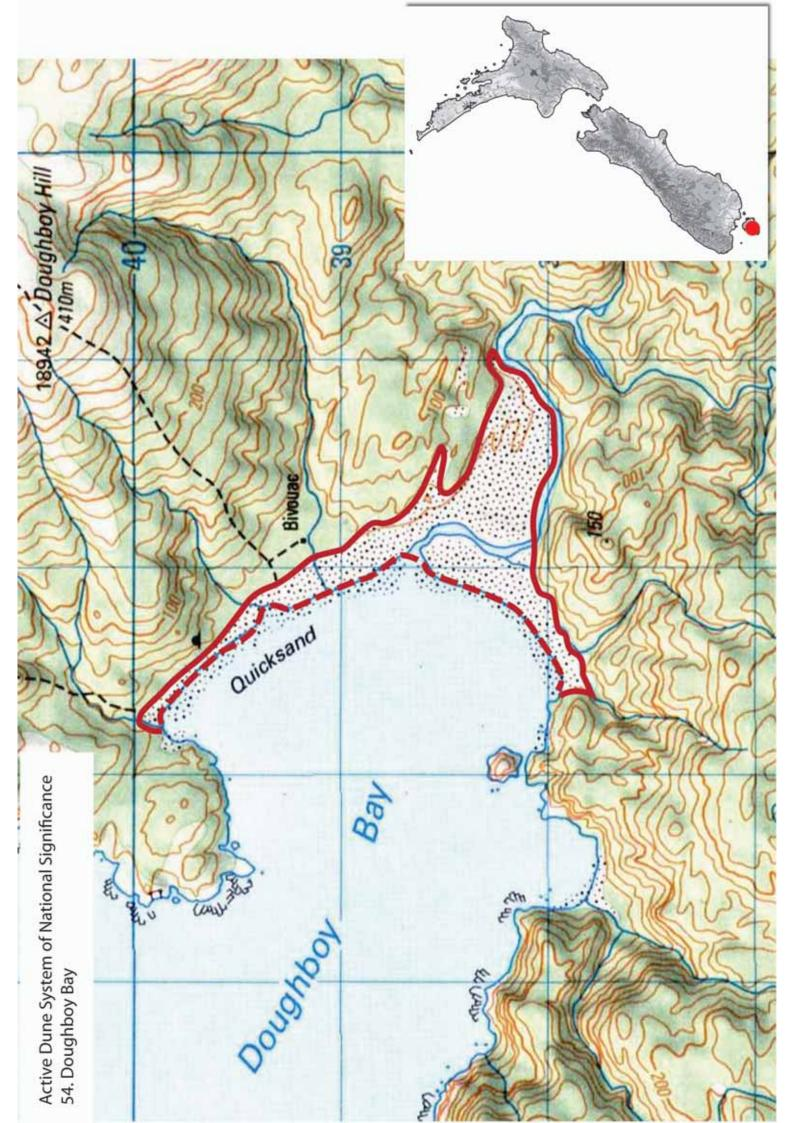




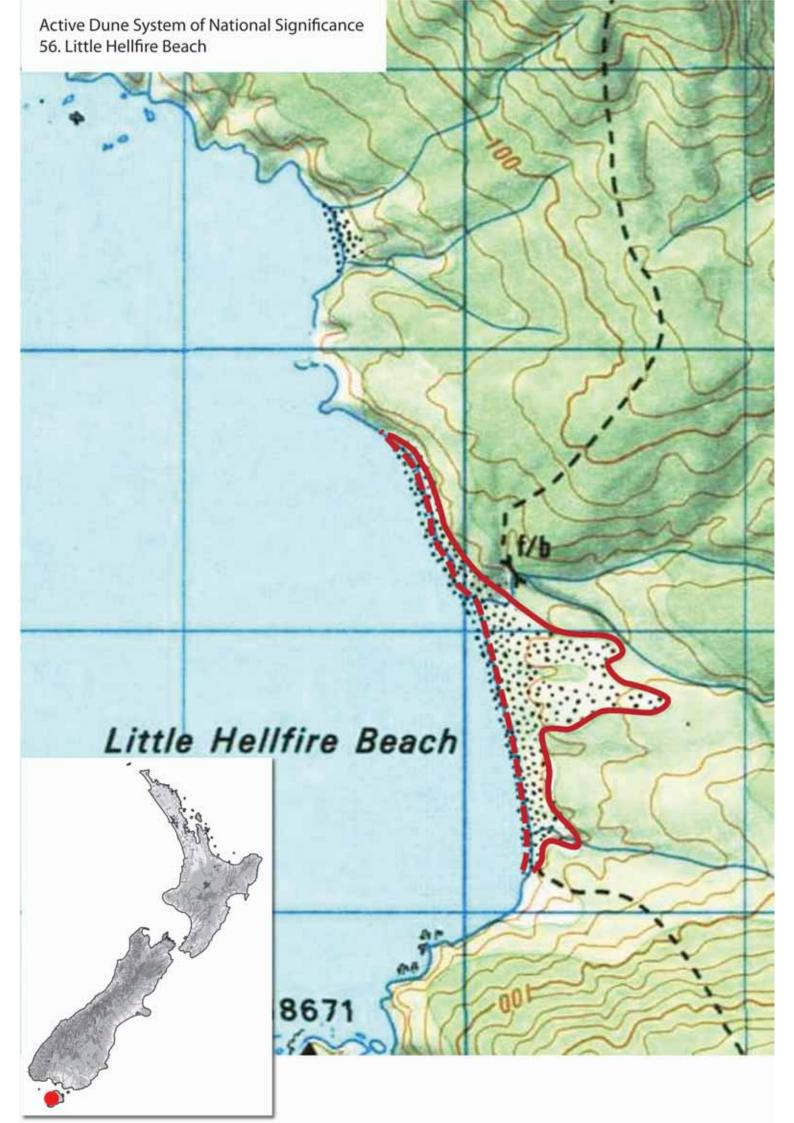














Roderiques Anchorage 18561 91 000 Staleas Island 늘로 ę huahau) Active Dune System of National Significance 58. Sealers Bay 002

