

To: Aaron Fleming, Director, Southern South Island as Delegate of Minister of Conservation

From: Janine Sidery, Statutory Manager, Eastern South Island Region as Delegate of Director-General of Conservation

CC: Rebecca Beaumont, Acting Permissions Manager

Date: 21 April 2023

OBJECTION AND SUBMISSION SUMMARY

RECOMMENDATION REPORT

1.0 APPLICATION DETAILS

Applicant: NZSki Limited

Permission Number: 100472-OTH

Permission Type: Notified Concession (Lease and Licence and Easement)

Brief activity description:

40-year term concession (lease, licence and easement) to replace and realign the existing Shadow Basin passenger lift system and associated infrastructure at the Remarkables Ski Area, Queenstown.

The proposal involves:

- earthworks and indigenous vegetation clearance to establish an access-way and build new ski trails:
- installation of a bottom station/base terminal including overhead rail system, chair storage building, control and low voltage room;
- · installation of a top station including lift operator building and storage facility;
- installation of towers, lift cables, ski lift chairs, utility services, snow making infrastructure;
- decommissioning of the existing chair lift infrastructure involving removal of towers and end stations back to ground level.

Location: Rastus Burn Recreation Reserve.

docCM-7292215

2.0 PURPOSE

This report is provided pursuant to section 49(2)(d) of the Conservation Act 1987 (CA).

For clarification purposes, reference to submitter in this Report refers to all those organisations and individuals who submitted an objection or submission whether in support, neutral or, opposing the application. The submitter's statement of support, neutrality or opposition is clearly identified throughout this Report using the following terminology:

- Objection a submitter objection/objector
- Submission a neutral submitter/a submitter in support.

This Report provides you with:

- A summary of all objections and submissions/comments received:
- Recommendations to the extent to which:
 - o objections should be allowed and
 - submissions/comments accepted.
- A recommendation on the application so you can decide whether or not to proceed.
- Any recommendations of actions as a result of those submissions e.g. special conditions, further information requests etc.
- Any recommendations on further information you may wish to obtain and consider.

The implications and extent of allowed objections and accepted submissions/comments are noted for you to assist you in forming a view 'before deciding whether or not to proceed with the proposal', pursuant to section 49(2)(e) of the Conservation Act 1987.

I note that any recommendations I make to you, as the Director-General's delegate, in no way fetters your discretion as the Minister's delegate in considering all the relevant issues of this application.

3.0 BACKGROUND

The application was received on 25 May 2022 and publicly notified in the following way:

- Saturday, 10 December 2022 DOC website; Allied Press Otago Daily Times
- Thursday, 15 December 2022 Mountain Scene; Wanaka Sun

with the notification period closing on 30 January 2023.

Other information

Link to application on DOC website¹:

Application for a concession by NZSki Limited: Have your say (doc.govt.nz)

¹DOC-7221154: Spreadsheet with link to complete application documents

DOC-7269908: List of Submitter's (spreadsheet)

DOC-7277113: Hearing Agenda

APPENDIX 1: SUMMARY OF ALL OBJECTIONS AND SUBMISSIONS (NUMBERED 1-24)

APPENDIX 2: SUMMARY OF OBJECTORS APPEARING AT HEARING - Record of Comments from Objectors or Submitters at Hearing (includes questions from the Chair)

APPENDIX 3: APPLICANT RIGHT OF REPLY – Applicant's verbal and written response during Hearing Note: The Applicant also supplied a hard-copy of it's response after the hearing which included comments on objections and submissions

The Hearing Rules included in the Hearing Agenda above were distributed to objectors or submitter's wishing to be heard before the Hearing, and the Applicant.

The Rules have been excerpted below:

Hearing Rules

Note: already distributed to objector's or submitter's and applicant appearing at Hearing

- 1. Only relevant matters under Part 3B of the Conservation Act 1987 can be considered.
- The objector or submitter may only cover matters raised in their written objection or submission, including any clarification of and further information relevant to those matters.
- 3. Any new issues raised that were not covered in the written objection or submission will not be considered.
- 4. Objectors or Submitters may call expert witnesses provided their evidence is directly relevant to the written objection or submission.
- 5. No cross-examination will be allowed by any party.
- 6. The Chair may ask the objector or submitter or the applicant questions to clarify points.
- 7. The Advisory Panel may also ask the objector or submitter or applicant questions of clarification, but only with permission of the Chair.
- 8. At the end of the Hearing the applicant has the right of reply, but only to clarify points they consider have been misunderstood / misrepresented, or to propose solutions to matters raised.
- 9. The applicant may not reiterate the merits of the application, re-present or expand on their application, or introduce new information.
- 10. Lawyers or a proxy may represent the applicant or any objector or submitter.

4.0 DETAILS OF HEARING

Date/Time: Friday, 3 March 2023 from 9:15am to 11:40am.

Location: Virtual through 'Microsoft Teams' by invitation

Chair: Janine Sidery, Statutory Manager, Eastern South Island Region

Panel members: John Roberts (Statutory Manager, Southern South Island Region) as panel advisory member

Permissions Advisor processing application and present: Kelvin Brown, Permissions Advisor, National Operations and Regulatory Services, Land Regulatory Delivery Team, Ōtepoti/Dunedin Service Centre

Statutory Support staff present: Jenny McNally, Statutory Support Officer, National Operations and Regulatory Services, Land Regulatory Delivery Team, Ōtepoti/Dunedin Service Centre.

Other DOC staff present to observe hearing only: Kate Hamilton, Ranger Community, Regional Operations, Whakatipu-wai-Māori District Office; Brooke McIver, Permissions Advisor, National Operations and Regulatory Services, Land Regulatory Delivery Team, Ōtepoti/Dunedin Service Centre

Objectors and Submitters that were heard:

- Chelsea McGaw, Regional Conservation Manager Otago & Southland on behalf of Royal Forest and Bird Society of NZ (Forest and Bird) Objection 17
- 2. Allan Brent, Vice-President on behalf of Federated Mountain Clubs (FMC) Objection 20
- 3. Peter Nipper, Secretary on behalf of **Queenstown Climbing Club Incorporated (QCC)** Objection 21
- 4. Guillaume Charton on behalf of **UphighNZ** Objection 23
- Note 1: Initially, **New Zealand Alpine Club (NZAC's)** request to be speak to their neutral submission was overlooked. When contacted NZAC had no-one available to appear at the Hearing and were happy for their submission to be included in any report. They also believe the interests conveyed in their submission will be covered by those objectors appearing at the Hearing, in particular FMC and Forest and Bird.
- Note 2: During the Hearing, John Roberts (on DOC panel) declared a potential conflict of interest as he is a member of NZAC. Chair received process advice from Kelvin Brown (Permissions Advisor) and it was agreed that John Roberts would not ask any questions of Allan Brent representing Federated Mountain Clubs (FMC), of which NZAC is a member club. All those present at the Hearing concurred with this arrangement.

Applicant's representatives: on behalf of NZSki Limited: Paul Anderson (NZSki CEO), Louise McQuillan (GM, Technical Operations) and Ross Lawrence (Remarkables Ski Area Manager).

Media presence:

- Tim Brown, Otago-Southland Reporter, representing Radio New Zealand (RNZ)
- Lauren Pattemore, Journalist, representing Crux Publishing Limited
- Debbie Jamieson, Queenstown and Central Otago Senior Reporter, representing Stuff.

Chair background to Hearing

I provided a brief explanation of concession process and explained that the application is notified, and the Department no longer prepares a first determination report ahead of notification. My role as Chair is to have no predetermined perspective on the application and is here to listen to objections or submissions and provide a Recommendation Report for the Decision Maker to consider during deliberations on whether to proceed with the proposal and if so, whether to approve or decline the application. The Hearing Chair provided the following summation:

"The purpose of the hearing is for you to speak to your submission, including any clarification of and further information relevant to those matters. The output of the hearing is a report from me that identifies those submission points that can be considered under Conservation legislation and which cannot be considered. In that regard a DOC hearing is quite different to an RMA hearing. In the case of a DOC hearing, my report does not make a decision to approve or decline the application, rather just recommends the points from the submissions that can be considered. For example, matters occurring off pcl such as the economic benefit to the local community is not something that a decision made under the Conservation Act can consider, while the effects of the activity occurring on pcl is. Additionally, DOC hearings are designed to occur nearer the front end of the application process, before any consideration is made, so as to allow the decision to be informed by matters that the department may not otherwise have thought of."

Process after the hearing: (as read by Chair)

"A Recommendation Report will be prepared by the Chair as the Director-General's delegate, and this will be forwarded to the Ministers representative (the Decision Maker). This Recommendation Report makes recommendations on the objections or submissions received and the extent to which they should be allowed or accepted pursuant to section 49(2)(d) of the Conservation Act 1987. The Decision Maker will consider the recommendations before deciding whether or not to proceed with the proposal (section 49(2)(e)). If it is decided to proceed with the proposal, a Decision Support Document will be prepared for the Decision Maker to make a decision on the application."

No date was given for this Recommendation Report to be sent to the Minister's delegate. The Decision Maker's decision and the relevant reports will be put on the DOC website.

5.0 SUMMARY OF KEY POINTS FROM OBJECTIONS AND SUBMISSIONS/COMMENTS- BOTH WRITTEN AND AT THE HEARING

24 written objections or submissions were received as part of the public notification phase. These were made up of 16 submissions supporting the application, 7 objecting to the application and one neutral submission. (Note: one submitter indicated that they both oppose and are neutral on the application).

6.0 ANALYSIS OF OBJECTIONS AND SUBMISSIONS/COMMENTS

A summary of each objection or submission is attached to this report as Appendix 1 & 2. In the analysis below any direct quotes from objections or submissions and the Applicants right of reply have been *italicised*.

These issues have been documented below under the following issue headings:

Issue	Description
1	In support of applicant's ability
2	Information and detail provided in application
3	Location of replacement lift
4	Compensation payment
5	Otago Conservation Management Strategy 2016
6	Lake Alta
7	Effect of global warming/climate change
8	Recreation impacts – positive and negative
9	Landscape impacts – views within and external to reserve
10	Biodiversity impacts (of installation and removal of infrastructure)
11	Ability to consider the application separately to the wider ski area application
12	Land Status Review
13	Term
14	Privatisation of natural environment
15	Economics of Activity
16	New information provided by objector
17	Applicant right of reply/rebuttals

Note: The order of numbering for each issue is for easy reference it does not mean one issue has more importance over another.

Issue 1 In support of applicant's ability

Twelve (12) Submitters in support (No's 2, 3, 7-15 & 19) described the applicant's past experience and ability to operate professionally and responsibly a successful ski field on public conservation land.

For example:

Ross Copeland (Submission 12)

- The applicant, NZSKI, has a track record of excellence in the development of alpine infrastructure. Together with their specialist contractors, consultants and the local DOC team, they have worked collaboratively to pioneer many successful techniques for low impact earthworks, re-vegetation, soil conservation, waste and biodiversity management.

Applicant right of reply (refer Appendix 3)

Conclusion

- We're grateful for the privilege to operate ski activities at Kawarau/The Remarkables.
 We take our kaitiaki responsibilities seriously and will deliver net positive benefits to conservation outcomes through all the work we do on the ski area and in our local communities.
- We look forward to ongoing dialogue with all the submitters. We share many values and objectives with them regarding access to and care for conservation land and we know that we can achieve far more by working together on those objectives.

Recommendation In support of applicant's ability

I recommend the Submitters' comments **be accepted** to the extent of it being relevant when considering the applicant's ability to carry out the activity under section 17S(f) "relevant information relating to the applicant, including any information relevant to the applicant's ability to carry out the proposed activity".

Note Applicant's right of reply comments.

Issue 2 Information and detail provided in application

Forest & Bird (Objection 17)

- 20. Section 17S sets out the contents required in a concession application. This application fails to adequately describe the ecosystem and biodiversity values of the site due to a limited herpetological survey and no invertebrate survey, therefore the full potential effects of the proposed activity cannot be determined. The applicant also failed to provide a reason for the request as required by the Act.
- 21. As above, the application does not fully comply with Section 17S and the Minister does not have sufficient information to enable them to fully and adequately assess the effects and the proposed methods to avoid, remedy or mitigate the adverse effects as well consider the potential impacts of climate change and may therefore decline the application under S17U2.

FMC (Objection 20)

9. The "whole picture" of the Application is lacking. FMC's view is that DOC does not have fair, accurate or adequate information of the true potential or cumulative effects of the Application.

Recommendation Information and detail provided in application

I recommend that the objections **be allowed** to the extent that under section 17S(a) of the Conservation Act the Applicant is required to provide a "description of the proposed activity". The Minister should have regard to an objection that the applicant has not provided enough information of the proposal on public conservation lands and waters, and if necessary, may request information, especially as this information may impact on Matters to be considered by the Minister under Section 17U, in particular 17U(1). The Minister may request further information considered necessary to enable a decision to be made or may commission report or advice (section 17SE).

Section 17U(2) provides that: "The Minister may decline any application if the Minister considers that - (b) there are no adequate methods or no reasonable methods for remedying avoiding or mitigating the adverse effects of the activity, structure, or facility". The Minister should have regard to an objection that there are no adequate methods to remedy or mitigate adverse effects.

Issue 3 Location of replacement lift

Forest & Bird (Objection 17)

- 3.3 The application provides no information or evidence as to why the chair lift cannot be replaced in its current alignment and why an extension is necessary. It is assumed that extending accessibility to higher elevation is required because of less snow at lower levels due to effects of climate change.
- 3.5 Potential effects of this proposal would be significantly less if the chair lift system was being replaced along the same alignment. Decision makers must be satisfied that that activities cannot be reasonably undertaken on the existing trails and lift alignment.

UphighNZ (Objection 23)

- The proposed location of this chairlift reaching the vicinity of the ridge line would be the highest and the first of its kind in the Wakatipu. Because of its location this will have localised, regional effects which would affect the natural environment and its recreational users who head to the Remarkables, which is public and conservation land, for the very reason to enjoy what the Remarkables have on offer: a true natural alpine environment and one of the best of its kind in New Zealand.
- The proposed location of the chairlift has been well thought by NZSki, as this would mean that thousands of NZSki clients would be able to access right from the top of the chairlift the Lake Alta cirque but also the West ridge of the Remarkables which are both known as very fragile and quiet environments and which are in the conservation area. This would have permanent impact on the fragile alpine eco system, the fauna and its flora. This serious threat to the endemic plants and birds found around the lake is concerning and goes against DOC identified outcomes.
- The proposed location of the chairlift would mean that from around Lake Alta (Remarkables Conservation Area) summer and winter hikers would have their 'natural' views disintegrated by a man made structure towering up high on the ridge line. The feeling of wilderness by other users around Lake Alta will be highly impacted. The local schools who take their students in outdoor education adventures and overnight at the Lake will see their experience and education highly impacted.
- The slopes below the chairlift on the Lake Alta and Shadow Basin sides being fragile rock screes featuring fragile alpine plants and hosting alpine insects and birds would be impacted by future skiers in winter but also by snow management (avalanche control bombing, snow machine, snow guns and all the infrastructures). Not only the alpines will be environmental but also visual from the Lake but also as far as from Arrowtown, and around the basin. In night-time snow management and other NZSki activities would beam light and sound across to the quiet and fragile Lake Alta environment and this is of great concern.
- The slopes below the chairlift on the Lake Alta and Shadow Basin sides being fragile rock screes featuring fragile alpine plants and hosting alpine insects and birds would be impacted by future skiers in winter but also by snow management (avalanche control bombing, snow machine, snow guns and all the infrastructures). Not only the alpines will be environmental but also visual from the Lake but also as far as from Arrowtown, and around the basin. In night-time snow management and other NZSki activities would beam light and sound across to the quiet and fragile Lake Alta environment and this is of great concern.

- There is a strong argument against this proposal because NZSki is already going beyond what the natural and public environment can provide. The water used out of Lake Alta by NZSKI is beyond reasonable and with this new large development of new skiing slopes more will be taken of Lake Alta. From The Guardian: "...nor is artificial snow likely to provide much relief: a recent study by the University of Basel calculated that the water consumption of ski resorts who turn to snow canon could rise by an unsustainable 80%". In the case of adding another chairlift and more slopes there would be a clear increase demand of snow making and of water which would be addition to the ever-increasing water needs on the ski field.
- By adding a new chairlift and a new skiing area NZSki will put even more pressure on infrastructures that are already at capacity and not adequate (car parking, roading, transport, water and electricity). This has had already serious repercussions on the community with traffic jams going all the way down to Frankton in 2021.

Recommendation Location of replacement lift

I recommend the objections **be allowed** to the extent that under section $17U(4)^2$ and in particular section 17U(4)(ii) and section 17U(4)(b), the Minister should have regard to an objection that contends that an activity could reasonably use an existing structure or facility, rather than building a new structure or facility.

² 17U Matters to be considered by Minister

⁽⁴⁾ The Minister shall not grant any application for a concession to build a structure or facility, or to extend or add to an existing structure or facility, where he or she is satisfied that the activity—

⁽a) could reasonably be undertaken in another location that—

⁽i) is outside the conservation area to which the application relates; or

⁽ii) is in another conservation area or in another part of the conservation area to which the application relates, where the potential adverse effects would be significantly less; or

⁽b) could reasonably use an existing structure or facility or the existing structure or facility without the addition.

<u>Issue 4 Compensation payment</u>

Forest & Bird (Objection 17)

Raised the possibility of payment of compensation for any adverse effects pursuant to section 17X(d) in item 25 of its objection.

Recommendation <u>Compensation payment</u>

I recommend the objection **be accepted** to the extent that under section 17X(d) the Minister may impose such conditions as she considers appropriate relating to, or providing for, "the payment of compensation for any adverse effects of the activity on the Crown's or public interest in the land concerned, unless such compensation has been provided for in the setting of rent:".

<u>Issue 5 Otago Conservation Management Strategy 2016</u>

Forest & Bird (Objection 17)

3.4 The Otago Conservation Management Strategy 2016 (CMS) allows further development of existing authorised ski fields, where their natural values are already modified. This application proposes realignment/extension into unmodified areas.

Forest & Bird included its own analysis of the CMS and policies, under item 23 in their objection.

FMC (Objection 20)

23. The Application does not make any attempt to analyse the application against the recreation-related aspects mentioned in the CMS section on Western Lakes and Mountains/Ngā Puna Wai Karikari a Rākaihautū Place outcomes. FMC's review of that part of the CMS found at least 10 relevant references to recreation, perhaps most notably one describing the Remarkables as having "outstanding" recreational values. Yet the best the Application has to offer is that "The proposal will not affect access to the Rastus Burn Conservation Area" – which this submission demonstrates is materially inaccurate, and which treatment would only appear to prevent walls being constructed around entire conservation areas. 7 (Footnote See page 31 of the Application)

Ross Copeland (Submission 12 in support)

- The proposed activity, works and structures could not be undertaken elsewhere and are not inconsistent with any matters for consideration set out in Section 17 of the Conservation Act, and are consistent with the Otago CMS which states a preference for development of existing ski fields over development of new ski areas.

Ross Copland included comments on the Otago CMS including policies headed "Otago CMS reflections with regard to the Proposal" on pages 5-7 of the document attached to his submission³.

Recommendation Otago Conservation Management Strategy 2016

I recommend the objections **be allowed** and submitter's comments **be accepted** as under section 17W(1) of the Conservation Act, "a concession shall not be granted in that case unless the concession and its granting is consistent with the strategy or plan". The Minister should have regard to an objection contending that the activity is inconsistent with the CMS.

³ DOC-7285240

<u>Issue 6 Lake Alta</u>

New Zealand Alpine Club (NZAC) (Neutral Submission 18)

6. Effects on the Lake Alta Cirque

Our members use the Lake Alta Cirque in summer and winter for rock climbing, walking, mountaineering, ski touring, climbing festivals and climbing instruction.

The Lake Alta Cirque, although close to the skifield, has remained generally clear of visible skifield infrastructure. Both in summer and winter, people can have the experience of a remote and backcountry area, within easy access from the skifield road.

The concession application does not consider the effects of the new work on the Lake Alta Cirque and its visitors. The Club is particularly concerned about the visual effects of the infrastructure from the Lake Alta Cirque, and the loss of peace and quiet for people recreating in this area, due to the more significant numbers of skiers in the area. These effects should be assessed and presented as part of the concession document.

Queenstown Climbing Club (QCC) (Objection 21)

4....

 The proposal would result in adverse effects on natural character, remoteness and visual amenity values with particular regard to adverse effects on the Lake Alta Cirque.

ADVERSE EFFECTS ON NATURAL CHARACTER, REMOTENESS AND VISUAL AMENITY VALUES

Lake Alta Basin

QCC in its objection (items 8-14; Figures 1-7 see Appendix 2 for images):

We consider there are significant short comings and oversights in the Landscape and Visual Assessment prepared by Phillip Blakely, including:

- avoidance of addressing adverse effects of the proposal on the Lake Alta cirque.
- assessed the effects of the proposed earthworks or an approximately 7m high station, which is proposed to be located near a prominent ridge.

It is clear that the proposal will be highly visible and visible on skyline from within the Lake Alta Basin.

- 15. Furthermore, the proposal will result in increased activity in the Lake Alta area by making the area more accessible. This will likely result in other effects during times of operation, including those associated with increased users, signs, ropes, gates and avalanche control.
- 16.We consider the proposal will result in significant adverse effects on the natural character, remoteness and scenic qualities of the Lake Alta Basin. The greatest effect perpetuated by the earthworks and proposed structure which will be visible on skyline as viewed from with the Lake Alta Basin. We considered the proposal should be refused on this basis alone.

22. Other concessionaire will also see their product affected, as there will be a very certain change to the ambiance of Lake Alta and its surrounding.

UphighNZ (Objection 23)

UphighNZ's objection (including speaking at the hearing) focussed on the Lake Alta cirque. Excerpts from UphighNZ's written objection have been included below and Appendix 2 includes hearing notes and slides 1-10 that supported Guillaume Chartons' presentation at the hearing. Note: Other objections have been included in Issue 10 – biodiversity impacts (of installation and removal of infrastructure).

- The proposed location of the chairlift has been well thought by NZSki, as this would mean that thousands of NZSki clients would be able to access right from the top of the chairlift the Lake Alta cirque but also the West ridge of the Remarkables which are both known as very fragile and quiet environments and which are in the conservation area. This would have permanent impact on the fragile alpine eco system, the fauna and its flora. This serious threat to the endemic plants and birds found around the lake is concerning and goes against DOC identified outcomes.
- The proposed location of the chairlift would mean that from around Lake Alta (Remarkables Conservation Area) summer and winter hikers would have their 'natural' views disintegrated by a man made structure towering up high on the ridge line. The feeling of wilderness by other users around Lake Alta will be highly impacted. The local schools who take their students in outdoor education adventures and overnight at the Lake will see their experience and education highly impacted.
- The slopes below the chairlift on the Lake Alta and Shadow Basin sides being fragile rock screes featuring fragile alpine plants and hosting alpine insects and birds would be impacted by future skiers in winter but also by snow management (avalanche control bombing, snow machine, snow guns and all the infrastructures). Not only the alpines will be environmental but also visual from the Lake but also as far as from Arrowtown, and around the basin. In night-time snow management and other NZSki activities would beam light and sound across to the quiet and fragile Lake Alta environment and this is of great concern.

UphighNZ, when speaking at the Hearing stated:

- Slide 1. Negative impacts of light & noise pollution not just from Lake Alta but from other Wakatipu environs further afield. Slope where chairlift sits and bulldozed slope (Slide 5) is visible. At night time, snow management e.g. snow groomer lights will be clearly visible on ridgeline and noise will have impact on snow caving and camping (Slide 3). Note: there is already noise that comes from current top station.
- As this is a steep angled scree slope has concerns about the rocks, boulders and stones that will be impacted during earthworks and, the environmental, visual and incremental ecological impacts.
 Objector advised that he has worked previously as an earthquake and environmental engineer.
- Believes that expansion will be towards a poor snow location. Received advice (although would not disclose source) that include the interpretation that prevailing NE wind would result in snowbombing.

- Proposal will enable access by 000's of people which will create a Health and Safety issue. Skier's will conflict with other users e.g. camping in tents, snow caving for educational purposes (Slides 1 & 3). Low visibility hazard.
- The Lake Alta cirque is one of a kind to enjoy. Snow tourers, walkers enjoy peace at place. Health and safety risk of position of top station and skiers coming down west ridge.
- Natural space compromised especially with location of top station (day & night light and noise pollution) and snow control management (including snow making). Even in summer an eyesore.
- Heading towards Lake Alta cirque a man-made structure that will significantly disturb flora and fauna such as edelweiss (Slide 8).
- Appears that there are already pegs marking the location of the proposed lift on the west ridge of Lake Alta. This ridge is the gateway to the like Alta cirque and will be compromised by winching machines and early morning snow maintenance that will impact on other users pre-dawn access.

Applicant right of reply (refer Appendix 3) to objections and neutral submission received in relation to Lake Alta

The Applicant stated under the heading *Substantive issues – points of clarification or correction*, item 3, bullet point 6(ii) that:

- All landscape effects have been discussed within the Landscape and Visual Report prepared by Blakely Wallace Associates...
 - ii. The report details that the chairlift top station and upper liftline will not break the skyline, so will not be seen from Lake Alta. The top station has been carefully and deliberately designed to sit below the ridge and therefore cannot be seen from Lake Alta.

Recommendation Lake Alta

I recommend the objections **be allowed** and neutral submission comments **be accepted** to the extent that the Minister is to have regard to relevant objections in accordance with the provisions of section 17U, in particular section 17U(1)(b) "effects of the activity, structure, or facility".

Also, section 17U(2) provides that: "The Minister may decline any application if the Minister considers that - (b) there are no adequate methods or no reasonable methods for remedying avoiding or mitigating the adverse effects of the activity, structure, or facility". The Minister should have regard to an objection and neutral submission comment that there may be no adequate methods to remedy or mitigate adverse effects, including on the visitor management settings, within the Lake Alta cirque.

Note Applicant's right of reply clarifying points raised by objectors and submitters.

Issue 7 Effect of global warming/climate change

Queenstown Climbing Club (QCC) (Objection 21)

4...

The proposal does not recognise the effects of climate change.

Climate Change

- 23. NZSki's application fails to consider the future of the snowsport industry in the face of climate change. International studies and articles show that climate change may lead to the end of ski resorts. Winter as we know it will change and we consider advancing ski area infrastructure, especially that which will result in significant adverse effects such as the subject proposal, should address the reality of climate change.
- 26. We consider additional ski area infrastructure, such as that proposed, will result in significant adverse effects on the Remarkables which will be irreversible and that in the face of climate change, the ski area infrastructure will not support any viable future activities. The addition of a chairlifts and change of landscape, including disturbance of fauna and flora is unjustified when faced with the uncertain future of the skiing industry.

UphighNZ (Objection 23)

- Note that the Queenstown Lakes District Council has recently declared a climate emergency. Further, global warming is becoming more prevalent (from Niwa: 2022 surpassed the record set in 2021 by a "significant" 0.2C, and not a single month of last year was below average) around New Zealand. This means that snow falls are becoming so unreliable that further changing the landscape around a fragile alpine environment for 3 months of the year for possible only 40 more years of use is very contestable.

Applicant right of reply (refer Appendix 3)

Substantive issues – points of clarification or correction

- 5. Climate Change (FMC)
 - We acknowledge the impact of climate change on skiing operations all around the world.
 - We consider that the ski industry in New Zealand remains practically viable for the life of the asset. The large investments in the industry in the past 5 years from the major New Zealand operators are testament to this view.
 - However, adaptation of our operation is important to ensure we meet our community's
 demand for skiing as a recreational pursuit for the coming decades. This includes
 focusing on higher altitudes and/or aspects, more efficient snowmaking infrastructure,
 transition to more efficient equipment and continuing to reduce and ultimately
 eliminate carbon emissions. Climate and carbon adaptation policies would be best
 considered as part of the wider concession application for The Remarkables Ski Area.

Recommendation **Effect of global warming/climate change**

I recommend the objections **be allowed** to the extent that the Minister is to have regard to relevant to provisions under section 17U, in particular section 17U(1)(b) "effects of the activity, structure, or facility" and, the Otago Conservation Management Strategy 2016 ("Otago CMS"), Part 3.25 Ski fields, in particular policy 3.25.2⁴.

Note Applicant's right of reply comments.

docCM-7292215

⁴ From the Otago CMS

^{3.25.2} Should in considering the development of new and existing authorised ski fields apply a precautionary approach to the approval of new structures, accommodation facilities and terrain modification and consider both the likely effects of water use (for snow-making), the likely longevity of the field in the face of climate change, and any appropriate land remediation and facility removal costs should the ski field cease to operate.

<u>Issue 8 Recreation impacts – positive and negative</u>

New Zealand Alpine Club (NZAC) (Neutral Submission 18)

7. Shadow Basin

Shadow Basin provides access to the country's most valued alpine climbing and tramping areas - the West Face of the Remarkables, The Grand Traverse of The Remarkables, The Telecom Towers, and the Queen's Drive (alpine tramping). The West Face and Queens Drive can only be accessed via the col at the top of the current Shadow Basin Lift. This is normally accessed by using the cat track which runs from the skifield to Shadow Basin.

8. Public access during the construction period

There is no detail within the concession application as to how public access and interface will be managed during the construction period.

The Club request that if the concession is granted in any form, conditions are placed such that construction is managed so that the road and top carparks are always open to the public with continued access to the rest of the Rastus Burn Recreation Reserve and the Remarkables Conservation area.

Our concern is if work is being done in Shadow Basin, that access to the West Face (for climbing) and the Queens Drive (tramping) will be affected. These two popular areas are accessed via the cat track to Shadow Basin and the col at the top of the current Shadow Basin lift.

In previous years during construction periods, the road has been closed to recreational users, or the road has been open only to the lower carparks. Having the top carparks closed will affect the time taken to access climbing and tramping areas which may become too long to make it a worthwhile trip, effectively restricting reasonable public access.

Previous road closures have been based on Health and Safety concerns. It is The Club's view that Health and Safety issues can be mitigated and managed if this is a requirement built into the construction planning.

9. Public access after installation

Intensification of the Shadow Basin area may result in restrictions to users of the area, and there is no indication in the concession document of how this may be affected after installation. The Club requests that this is included as part of the concession application and require that the public can have the same access to the areas above, as they do at present.

FMC (Objection 20)

12. FMC's key interest in the application is retaining and fostering improved amateur recreational access to the "Queen's Drive" and Remarkables West Face, "Telecom Tower" and Remarkables summit ridge areas – both during the construction of a replacement Shadow Basin Chair (Chair), and once built.

- 13. These areas contain New Zealand's most popular opportunities for ice and mixed climbing, as well as some of our most accessible summer alpine rock climbing. The Alta Basin, which a re-sited chair lift would render much more easily accessible by ski, is also popular as ski-touring access and outright destination. Nearby areas routinely host snow instruction courses run by the Otago and Southland sections of the New Zealand Alpine Club (NZAC). The area also hosts the annual Remarkables Ice and Mixed Festival, New Zealand's biggest alpine climbing event.
- 14. As such, these areas are at the very foundation of the strength of New Zealand's alpine community. Free and ready access to these areas in all seasons is crucial to that strength. Such access includes not only low-avalanche-risk approaches to Queen's Drive, but also handy year-round car-parking. Previous NZSki construction at the Remarkables has affected the latter in particular needlessly and avoidably.
- 15. The same area is also used by recreational free fliers of the New Zealand Hang Gliding and Paragliding Association (NZHGPA), when daylight, weather and lifted civil aviation restrictions align. It is regarded as an iconic New Zealand "hike and fly" opportunity.
- 16. We reiterate that we welcome NZSki's access proposals, but they would cut ready access to the Telecom Tower Col, and so to the Queen's Drive and Remarkables West Face. As such they would compromise access to the overwhelming majority of potentially affected climbing access, and leave intact only access to the Remarkables Summit Ridge. These shortcomings would have been apparent to NZSki if it had consulted with local recreational communities.

PROMOTING RECREATION

- 18. As an organisation, FMC wholeheartedly supports initiatives that promote low-impact outdoor recreation. Except at superficial levels, this is not such an initiative, and on the contrary NZSki's Application materials show scant regard for the low-impact recreation opportunities in the area, as detailed above.
- 19. Fostering recreation is also, of course, a DOC function over and above "allowing" tourism.³ While we are aware of views held by some in DOC that recreation and tourism cannot be easily distinguished, the law must be applied nevertheless. This is not a case where making the distinction is challenging here the interests above can be readily distinguished from the ordinary visitor or tourist to the Remarkables Ski field. As such DOC's function in processing this Application can only be to allow the application to the extent it is consistent with promoting the on-going and nationally-significant recreational activity mentioned above. As such, and at minimum, a lack of protective conditions is inconceivable.

THE APPLICATION IS DEFICIENT AND HAS NO REGARD FOR RECREATION

29. FMC considers that without proposed conditions from NZSki to guarantee access both during and after construction, ie to avoid, remedy, or mitigate any adverse effects of the proposed activity – the Application does not properly meet the requirements of section 17S(c)(ii) of the of Act, and accordingly DOC will not properly be able to process the Application under section 17T. Further, in absence of such proposals, submitters have not had enough information to meaningfully respond and give objections "on" the application (and its effects – properly assessed), this consultation process must also be flawed.⁹

Questions from the Chair (to FMC)

Janine Sidery:

- Q. With regard to your access issues, is there no other alternative access?
- A. Issue is across face of basin and having to circle new location of Shadow Basin. Best illustrated by NZ50 Topo map (FMC shared image). At 2200, location known as Telecom Tower down to Telecom Col, access for climbing is difficult and impractical from a safety perspective. Not safe to sidle around basin. The realignment may be workable however it is bluffy country to negotiate.

Queenstown Climbing Club Incorporated (QCC) (Objection 21)

3. QCC has observed the incremental impact on the Rastus Burn Recreation Reserve perpetuated by NZSki Limited (NZSki). While QCC values the contribution NZSki makes to recreational values, especially those associated with snow sports, they have also reduced public access to our public lands. This includes limiting the public access to the reserve or across the Ski Area Sub-Zone (SASZ) to enable NZSki to carry out their commercial activities, the closing of the access road during times of the year for their own purposes (such as construction) and now, the toll to use the road in summertime. We have worked with NZSki in many ways, but we are seriously concerned how further incremental change will limit public accesses to our public lands.

4....

• The proposal will further limit public access to and enjoyment of public land.

Access

- 19. The Remarkables holds very high recreation values. Activities such as mountaineering, ski touring and snow shoeing are seeing a steady increase in New Zealand. The Remarkables is known as one the best and most accessible alpine terrains to experience these outdoor activities in New Zealand. In winter more and more people are turning to ski touring and snow shoeing instead of buying ski passes and the Remarkables, particularly the Lake Alta basin, Wye Creek area and The Doolans catchment are popular backcountry areas to recreate.
- 20. This NZSKI submission omits to consider these other users which will be affected. The effect on other users is generally related to NZSki's Health and Safety management plans which it employs so it can undertake its commercial activities (avalanche control, winch cat grooming, snowmobile movements, etc.). Intensification of the Shadow Basin area will likely result in further restrictions to users of the area. We note that Shadow Basin provides access to the countries most valued alpine climbing venue, the West Face of the Remarkables. Shadow Basin is also the starting point for the Grand Traverse, one of the most valued alpine traverses in the southern hemisphere.
- 21. Also, outdoor recreation opportunities such as ski touring, snow shoeing and mountaineering will be at threat around Lake Alta as thousands more NZSki skiers will come down from the top of the chairlift to Lake Alta, resulting in potential user conflicts and degrading remoteness and scenic values. Further encroachment into public land from NZSki will change the wintertime experience of the Lake Alta Basin and future generations will not know the basin as a relatively quiet and undisturbed, alpine environment. The many local, national and international students (From Wakatipu High School,

Cromwell College, Mount Aspiring College, Dunstan College) who spend their winter weekends with their school involved in outdoor recreation and education activities around Lake Alta, Wye Creek and the Doolans will see this very beneficial experience adversely effected.

Submitters in support of proposal

The following six (6) submitters comments in support of the proposal, to improve recreational opportunities and health and safety: Luke Sanderson (#11), Ross Copland (#12), Benje Paterson Limited (#13) Mark Orr (#14), Skyline Enterprises Limited (#15) & Totally Tourism Limited (#19).

For example:

Ross Copland (Submission 12)

- Skiing is a popular recreational activity in New Zealand, particularly for children and families, many of whom have few opportuninities to access New Zealand's rugged, high-risk alpine environment outside of the comparative safety of our commercial ski areas. Fostering the renewal and upgrade of infrastructure at these ski areas is of the utmost importance to our national wellbeing, and a key mechanism by which we can encourage more NZ'ers into our great outdoors. NZ has the third highest rate of obesity in the OECD - alpine recreation is part of the solution.

Ross Copland added further context to this statement in the attachment to his submission on page 2⁵ That the new lift will have the benefit over the old lift of **enhanced safety** and **higher capacity**.

⁵ DOC-7285240

Applicant right of reply (refer Appendix 3) to objections and submissions received in relation to positive/negative impacts on recreation activities.

Note: Item 1 below is bullet-points 5 & 6 only from the Applicant's right of reply.

Substantive issues – points of clarification or correction

- 1. Firstly, some submitters have suggested that our proposal will result a reduction in their ability to access recreation in the Rastus Burn (FMC, F&B). This is incorrect.
 - FMC noted in their submission that there may be mountainbiking in the future. Our application does not request that and we have no intention of introducing mountainbiking to The Remarkables.
 - With regards to ongoing access during construction (FMC, NZAC, Uphigh):
 - i. We're absolutely committed to ensuring that public access to the Rastus Burn including to popular climbing sites remains available during and after construction.
 - ii. We will of course need to take steps to divert people for Health & Safety reasons where machinery is operating or there is a some risk present.
 - iii. When demonstrated when Sugar Chair was built that public access can be effectively maintained.
 - iv. We would be comfortable to agree these protocols with the Department of Conservation.
- 4. Despite its opposition to the project, FMC has asked for a condition that a "one-up" pass be mandated should the lift be approved (FMC)
 - NZSki already offers single-ride tickets at all its ski areas the current pricing is \$35 per passenger.
 - We intend to continue to make this possible however it should be noted that this lift is primarily designed for skiers / snowboarders and not necessarily for foot passengers unless certain H&S protocols are observed and managed. Introducing foot passengers carries with it specific H&S considerations.
 - Given that we already provide single-ride passes, we don't believe this needs to be included as a condition of this concession. If it is included as a condition, we would suggest that the price is benchmarked to the market rather than fixed and that the provision of the product is contingent on NZSki's decision on the suitability of the lift to carry foot passengers.

Recommendation <u>Recreation impacts – positive and negative</u>

I recommend the objections **be allowed** and the submitter's (neutral and in support) comments **be accepted** to the extent that the Minister is to have regard to provisions of section 17U, in particular section 17U(1)(b) "effects of the activity, structure, or facility".

Several submitters commented that recreational opportunities will be enhanced by this proposal and these comments should be considered by the Minister when considering the purpose for which the land is held under section 17 of the Reserves Act 1977, the Conservation General Policy (Part 9. People's Benefit and Enjoyment).

Note Applicant's right of reply clarifying points raised by objectors and submitters.

<u>Issue 9 Landscape impacts – views within and external to reserve</u>

Forest & Bird (Objection 17)

- 19. The whole of the Remarkables Skifield Zone is classified as Outstanding Natural Landscape (ONL). This classification is a clear indication of the very high landscape values of the Remarkables Ski Area and adjoining areas as a whole.
 - 19.1. The proposal will present new and visible signs of ski area infrastructure (from outside the Ski Area Sub-Zone) on a prominent ridge of the Kawarau/Remarkables Range. Some of the proposed chairlift and trail works will be visible from a portion of the Whakatipu Basin and limited locations within the Remarkables Conservation Area. From all locations outside of the Ski Area SubZone, the 4WD access track, trails, towers and the top station will be legible to varying extents depending on distance viewed, snow conditions and lighting.
 - 19.2. The proposed upper trail works will be visible and particularly so during intermittent snow cover and in certain light conditions. The proposed earthworks will result in some adverse effects on the natural character of Shadow Basin. It is expected these new trails will create a permanent and cumulative effect to the landscape and visual amenity of the Rastus Burn Basin.

Queenstown Climbing Club (QCC) (Objection 21)

ADVERSE EFFECTS ON NATURAL CHARACTER, REMOTENESS AND VISUAL AMENITY VALUES

Sections of this part of QCC's objection has been included in Issue 6 below on Lake Alta

Wakatipu Basin

18. While some of the existing ski area infrastructure is visible from within the Wakatipu Basin, the proposal seeks to modify a highly visible slope and ridgeline. We consider the pylons, top station and new ski trails would be highly visible from distant places and will represent a significant change in the visual amenity and scenic quality of the Remarkable as viewed from distant parts of the Basin (Figure 9). We consider this will represent a moderate adverse effect on visual amenity and natural character of the highly valued Remarkable mountains.

Applicant right of reply (refer Appendix 3)

The Applicant stated under *Substantive issues – points of clarification or correction* in item 3, bullet point 6, item ii below that:

- All landscape effects have been discussed within the Landscape and Visual Report prepared by Blakely Wallace Associates...
 - ii. The report details that the chairlift top station and upper liftline will not break the skyline, so will not be seen from Lake Alta. The top station has been carefully and deliberately designed to sit below the ridge and therefore cannot be seen from Lake Alta.

Recommendation <u>Landscape impacts – views within and external to reserve</u>

I recommend the objections **be allowed** to the extent that under section 17U(1)(b) when considering the "effects of the activity, structure, or facility" the Minister should have regard to the adequacy of the information provided to assess the effect on landscape values (natural environment, landscape and natural character of the location) of the proposed activities on public conservation lands and waters.

The Minister may request further information, especially when this information may impact on matters to be considered by the Minister under section 17U(2)

Note Applicant's right of reply clarifying points raised by objectors and submitters.

Forest & Bird (Objection 17)

Matters raised in objection:

- (a) It is difficult to determine if the ecological assessment includes the removal of the existing infrastructure which is being replaced/realigned. It doesn't appear that this has been assessed, but should be. (item 3.2)
- (b) The granting of the application, the associated earthworks and removal of indigenous vegetation will result in cumulative effects of change to the landscape and potential loss of biodiversity. This application needs to be considered in light of its additional and cumulative impacts, as well as its direct impacts. (item 4)
- (c) Extensive earthworks are proposed, not only for the construction of the new lift towers, but also for ski trails, access and snow making infrastructure (and presumably the removal of the old infrastructure in its existing alignment). (item 5)
- (d) Forest & Bird made general comments on the ecological assessment (item 6-14) in its objection.
- (e) Forest & Bird had concerns about the herpetological assessment:
 - (i) The herpetological assessment did not observe any lizards, or signs of lizards. However, this is likely because of only five hours of lizard surveying undertaken. The proposal area, which consists of exposed rock, loose rock, shards, scree, cushion field and patches of indigenous tussockland, is typical of lizard habitat. Although none were found, it is likely that they are present. (item 15)
 - (ii) The discovery of one peripatus/ngaokeoke. (item 16)
- (f) Forest & Bird commented that the application did not include an invertebrate assessment. (item 17-18).

Queenstown Climbing Club (QCC) (Objection 21)

Shadow Basin

17. While it is accepted that with the SASZ lift structures and some earthworks are anticipated, we consider the proposed earthworks will result in significant modification of a highly natural slope. The north facing slope is a highly natural talus and cushion field slope which is highly visible and forms part of a natural and scenic basin. We consider the proposed earthworks, including those associated with the construction of the lift, will result in significant adverse effects on the visual amenity and natural character of Shadow Basin.

UphighNZ (Objection 23)

The majority of UphighNZ's objection (including speaking at the hearing) focussed on the Lake Alta cirque (refer to Issue 6). Excerpts from UphighNZ's written objection have been included below and Appendix 2 includes hearing notes and slides 1-10 that supported Guillaume Chartons' presentation at the hearing.

- The proposed location of this chairlift reaching the vicinity of the ridge line would be the highest and the first of its kind in the Wakatipu. Because of its location this will have localised, regional effects which would affect the natural environment and its recreational users who head to the Remarkables, which is public and conservation land, for the very reason to enjoy what the Remarkables have on offer: a true natural alpine environment and one of the best of its kind in New Zealand.
- The slopes below the chairlift on the Lake Alta and Shadow Basin sides being fragile rock screes featuring fragile alpine plants and hosting alpine insects and birds would be impacted by future skiers in winter but also by snow management (avalanche control bombing, snow machine, snow guns and all the infrastructures). Not only the alpines will be environmental but also visual from the Lake but also as far as from Arrowtown, and around the basin. In night-time snow management and other NZSki activities would beam light and sound across to the quiet and fragile Lake Alta environment and this is of great concern.
- There is a strong argument against this proposal because NZSki is already going beyond what the natural and public environment can provide. The water used out of Lake Alta by NZSKI is beyond reasonable and with this new large development of new skiing slopes more will be taken of Lake Alta. From The Guardian: "...nor is artificial snow likely to provide much relief: a recent study by the University of Basel calculated that the water consumption of ski resorts who turn to snow canon could rise by an unsustainable 80%". In the case of adding another chairlift and more slopes there would be a clear increase demand of snow making and of water which would be addition to the ever-increasing water needs on the ski field.
- By adding a new chairlift and a new skiing area NZSki will put even more pressure on infrastructures that are already at capacity and not adequate (car parking, roading, transport, water and electricity). This has had already serious repercussions on the community with traffic jams going all the way down to Frankton in 2021.
- Access: With winches (for snow machines), snow guns, avalanche control (bombing) on the slope around the proposed chairlift, access to the ridge line of the Remarkables will be compromised and climber and hikers wishing to head to the nationally and internationally known Grand Traverse of the Remarkables and its West Face will see this opportunity disappearing. To note that these users need to hike up as early as 5am for safety reasons (snow conditions).

Ross Copland (Submission 12)

Submitter in support of proposal included detailed comments on the installation of the passenger lift system and associated infrastructure, including a section titled "Snowmaking and Trail Development Context" and how the land would be impacted on page 3-5 of the document attached to his submission⁶.

⁶ DOC-7285240

Applicant right of reply (refer Appendix 3) on objections and submissions received in relation to Biodiversity impacts (of installation and removal of infrastructure)

Note: Item 2 below is bullet-point 2 only and item 3 bullet-points 3, 4 & 7 from the Applicant's right of reply.

Substantive issues – points of clarification or correction

- 2. To clarify the need for a new lift alignment and higher elevation (F&B, FMC):
 - The realignment of the chairlift has multiple benefits:
 - It allows the construction works to completely avoid regionally significant wetlands by moving the chairlift line away from those areas. Therefore the works have significantly less potential adverse effects than a straight like for like replacement. Forest & Bird acknowledges this as a positive of the proposal at para 6 of their submission.
 - The higher elevation of the top terminal provides safer access to ski terrain that is already part of the ski area and used by many people. It also increases access to the area including for those with accessibility issues.
 - Like-for-like replacement of the existing chairlift is not desirable for the reasons above and is not possible because modern infrastructure is built to much higher standards than the existing 37 year-old lift. As well as increased safety the new lift also has less tower locations, enhances operating efficiency and increases customer amenity.
- 3. Turning to ecological and landscape values (F&B, NZAC, UpHigh)
 - NZSki has a strong track record here including:
 - i. Extensive predator control
 - ii. Reinstatement where disturbance is unavoidable
 - 1. Lake Alta pipeline
 - 2. Sugar trail relocation and regeneration
 - 3. Wetland enhancement and extension
 - iii. Extensive native revegetation programmes
 - iv. Extensive weed control measures on the conservation estate
 - With regards to the discovery of the ngaokeoke, the tower locations and construction methodology has been modified to specifically exclude this area.
 - NZSki has an existing protocol with DOC covering revegetation. We always exceed this
 and deliver a net positive benefit to the ecology in the areas in which we operate. We
 would be happy to strengthen our existing protocols with DOC to reflect our
 commitment to a net positive conservation benefit.

Recommendation Biodiversity impacts (of installation and removal of infrastructure)

I recommend the objections **be allowed** and submitter's comments **be accepted** to the extent that the Minister is to have regard to the potential effects of the activity on conservation values in accordance

with the provisions of section 17U, in particular section17U(1)(b) "effects of the activity, structure, or facility".

Further to the provisions of section 17U, the Minister would need to be satisfied that the existing rehabilitation protocol conditions included in the application cover any remediation works associated with the removal of the existing passenger lift system to be replaced, without the need to consider the imposition of further conditions.

Note Applicant's right of reply clarifying points raised by objectors and submitters.

New Zealand Alpine Club (NZAC) (Neutral Submission 18)

4. NZSki concession to operate in the Rastus Burn Recreation Reserve

We have requested, from the DOC, the status of the overarching concession for NZSki to operate in the Rastus Burn Recreation area. At the time of submitting, we had not received a response. We understand that this concession may have expired. If this is the case we believe it is inappropriate to be considering another concession of this magnitude whilst the main concession is being reviewed.

FMC (Objection 20)

- 10. We also understand that the "main" concession for the Remarkables Ski Field may have expired in about March 2022. If that is the case, then the only proper course of action would probably involve the withdrawal or decline of this application so as to better allow the open and full consideration of these effects, and of NZSki's long-term plans for the Remarkables Ski field.
- 35. More broadly, we understand that NZSki's "main" concession expired in about March 2022. If that is correct, and bearing in mind that there is no such thing as "renewal" of a concession, the only proper course is for the application to be withdrawn or declined such that the whole picture can be considered. Further, and whether or not that is correct, everybody is aware of NZSki's widely-known designs on the Doolan's Basin and it is obvious that NZSki will benefit through a pattern of making concession applications, and perhaps variations, piece-meal where again the "whole picture" will be lacking. Might Shadow Basin infrastructure, being in a solar aspect, be abandoned in even shorter order than 40 years, with the gear relocated to a yet-to-be-consented Doolan's set up? Or, if the lift "has to stay so it can pay", might this Application "bake in" a set of unknown effects associated with an as-yet unplanned set of bike trails? If so, does the existing landscape plan really show everything it could? How would these indeterminate plans affect, or be affected by, a reclassification of the Kawerau/Remarkables Conservation Area?

Queenstown Climbing Club (QCC) (Objection 21)

- 4. We have significant concerns with regard to NZSki's current proposal. QCC does not support NZSki's proposal for the following reasons:
 - The proposal is pre-emptive to.
 - (i) ...
 - (ii) The renewal of NZSki's Head Lease, which we understand expired 1 March 2022.
- 7. We also understand NZSki's Head Lease expired 1 March 2022. We are not aware of any renewal of that lease or the terms of which that has been, or is being considered.

UphighNZ (Objection 23)

- We note that NZSki's concession has failed to be renewed (start of 2022) and therefore this proposal should be denied and not processed on this basis. This proposal is lawfully questionable.

Applicant right of reply (refer Appendix 3) on objections and submissions received in relation to ability to consider the application separately to the wider ski area application

Regulatory issues – points of clarification or correction

- 1. Can't apply for replacement chairlift while overarching concession has expired (NZAC, FMC)
 - This concession can be processed under our existing head lease. This is because under the Conservation Act, provided we have submitted our renewal application, we continue to operate under the existing terms. (It is not unlawful, as some submitters have tried to say)
 - We discussed and agreed this approach with senior DOC officials that due to the age of the existing chairlift and the likely timeframe to work through the overall Remarkables Ski Area concession
 - Our application provides all the information required under:
 - i. Conservation Act
 - ii. Reserves ACT
 - iii. Otago CMS

Recommendation <u>Ability to consider the application separately to the wider ski area application</u>

I recommend the objections **be allowed** and the neutral submission comments **be accepted** to the extent that the Minister, in accordance with section 17S(g)(ii), needs to be satisfied that sufficient information has been provided to satisfy the Minister that, in terms of <u>section 17U</u>, it is both lawful and appropriate to grant the lease, licence, or easement (as the case may be).

Note Applicant's right of reply clarifying points raised by objectors and submitters.

Issue 12 Land Status Review

FMC (Objection 20)

10. ...The proposed reclassification of the Kawerau/Remarkables Conservation Area is significant context in this regard.

Queenstown Climbing Club (QCC) (Objection 21)

- 4. We have significant concerns with regard to NZSki's current proposal. QCC does not support NZSki's proposal for the following reasons:
- The proposal is pre-emptive to.
 - (i) The reclassification of the Kawarau / Remarkables Conservation Area reclassification (ii) ...

THE KAWARAU / REMARKABLES CONSERVATION AREA RECLASSIFICATION PROCESS

- 5. DOC is currently reviewing the classification of the Kawarau / Remarkables Conservation Area. This reclassification process aims to better 'recognise and protect conservation and cultural values on the Kawarau / Remarkables Conservation Area'. The DOC driven process recently received submissions on key questions about the future of the Remarkables. The SASZ forms part of the Rastus Burn Recreation Reserve which is in the larger Kawarau / Remarkables Conservation Area. The much larger Kawarau / Remarkables Conservation Area is currently classified as Stewardship land. However, it is very likely the area will be up-classified. The QCC submitted that the area should become a National Park. We consider the Kawarau / Remarkables Conservation Area is an area of extremely high scenic, natural, remote and recreational value.
- 6. QCC considers the DOC reclassification a significant piece of work which represents public interest in our nations valuable land assets. We regard this process should be completed prior to the consideration of any further development within the Kawarau / Remarkables Conservation Area, regardless of whether it is in a SASZ or not.

UphighNZ (Objection 23)

- Kawarau / The Remarkables Reclassification process started in 2020 and because of this important process taking place next to the proposed chairlift there should not be any proposals accepted (such as this one) which would affect (environmentally, visually etc.) the future National Park or Conservation Park. It is worth asking: what impact would the presence of a growing commercial business such as NZSki on the doorstep have on the Kawarau Remarkables chance of being reclassified as a national park?

Applicant right of reply (from Appendix 3) on objections and submissions received in relation to Land Status Review

Regulatory issues – points of clarification or correction

1. Remarkables Conservation Area (QCC comments)

• The reclassification process underway applies to stewardship land, not the recreation reserve within which the ski area operates.

Recommendation Land Status Review

I recommend the objections **be allowed (in part).** The Rastus Burn Recreation Reserve, being the land where the proposal is to be established, is classified as a Recreation Reserve pursuant to section 17 of the Reserves Act 1977. No decisions have been made on the reclassification process however, it is recommended that the Minister should consider under statutory analysis in any decision report, provisions contained in the Otago CMS to the extent of applying a precautionary approach to the proposal in accordance with policy 3.25.2⁷ and, may consider the intent of policy 2.3.1⁸ at Place and, "The milestones – outputs" (extracted⁹) on page 73-74 of the Otago CMS.

Note Applicant's right of reply clarifying points raised by objectors and submitters.

... • Commence an investigation to reclassify public conservation lands and waters in The Remarkables and surrounding public conservation lands and waters to better reflect their value...

Achieved by the end of Year 10 after CMS approval (2026)

... • Progress the reclassification of public conservation lands and waters in The Remarkables and surrounding public conservation lands and waters...

⁷ From the Otago CMS:

^{3.25.2} Should in considering the development of new and existing authorised ski fields apply a precautionary approach to the approval of new structures, accommodation facilities and terrain modification and consider both the likely effects of water use (for snow-making), the likely longevity of the field in the face of climate change, and any appropriate land remediation and facility removal costs should the ski field cease to operate.

⁸ From the Otago CMS:

^{2.3.1} Once tenure reviews have been substantially completed, undertake a review of existing status of public conservation lands and waters within this Place in accordance with the Conservation Act 1987, Reserves Act 1977 and National Parks Act 1980 to better reflect their values.

⁹ Achieved by the end of Year 5 after CMS approval (2021)

Issue 13 Term

FMC (Objection 20)

33. First, and unsurprisingly, Application documents explicitly refer to works relating to snow-making. In this regard, the Application includes leases, and a term of 40 years. Leases or licences are limited to 30 years terms except in "exceptional circumstances". Yet the application makes no attempt to justify the exceptional circumstances, merely calling a 40 year term "appropriate". On the other hand, the application also covers issues to do with warmer winters, including over the next 40 years, but significantly fails to mention any concrete actions should maintaining artificial snow in the Basin become unviable in that time – things like bonding for the removal of the lift. If this is not bonded by other concessions, it must be here.

Ngāi Tahu (Objection 24)

We also note that this term is far beyond what is generally permitted under section 17Z(3)(a)(c) of the Act. NZSki has explained in its application that the 40-year term is to recoup the cost of investing \$15 million on project. Te Rūnanga is not persuaded this is an exceptional reason.

Ross Copland (Submission 12 in support)

Duration of the Concession – 40 years

It has often been my experience that members of the public query the required length of the concession – in my view 40 years is the absolute minimum necessary to make an investment of this magnitude for a business that operates with the inherent business risks all ski areas are subject to and under the complex, costly and active-landlord style of operating model the Department of Conservation has established for concessionaires in New Zealand.

Certainty of tenure is a critical requirement for any lessee or concessionaire and the Applicant is no different. This concession will require significant fees to be paid to the Department of Conservation and will require the applicant to incur tens of millions of dollars of capital and operating costs over the life of the assets. I encourage decision makers to grant the Applicant the full 40 year concession term they have sought noting their excellent track record as an operator and commitment to continued reinvestment and relationship with the Whakatipu community over the life of the ski area so far from Mt Cook Group to NZSKI – The Remarkables continues to be a well-managed, wellgoverned Ski Area that represents an excellent example of proactive asset management and operational best practice.

Applicant right of reply (refer Appendix 3) on objections and submissions received in relation to Term

Substantive issues – points of clarification or correction

- Finally, Ngai Tahu's brief submission claims that a 40-year term locks out Ngai Tahu from the whenua.
 - We will continue to discuss this with Ngai Tahu to ensure we can understand and promote its cultural connection to Kawarau.

Recommendation <u>Term</u>

I recommend the objections **be allowed** and the submitter's comments **be accepted** to the extent that these objections and submissions/comments are a relevant consideration under section 17Z of the Conservation Act 1987.

The Minister must be satisfied that exceptional circumstances exist pursuant to section 17Z(1) and section 17Z(3)(a) for a term exceeding 30 years to be granted. The objections requested consideration be given to the length of term of the activity, especially in the face of climate change, and this contention can be considered by the Minister when applying, for example, a precautionary approach in accordance with policy 3.25.2 and, if exceptional circumstances do exist, to warrant a term of 40 years as sought by the Applicant.

Note Applicant's right of reply clarifying points raised by objectors and submitters.

<u>Issue 14</u> Privatisation of natural environment

Matthew Tyrrell (Objection 1)

(a) When will expansion of the Remarkables Ski Area, when will the proposed expansion become 'not enough'? Applicant applying for further expansion Profits being exploited from our natural environment and placed in the hands of private business interests.

Recommendation <u>Privatisation of natural environment</u>

I recommend that the objection **not be allowed** to the extent that under section 17R(1) "any person may apply to the Minister for a concession to conduct an activity in a conservation area." The Conservation Act does not require the Minister to consider if the applicant, is making a profit. Also, the Minister, as a condition of granting any concession, can specify that a rent, fee or royalty is payable that may be fixed at the market value pursuant to section 17Y.

<u>Issue 15</u> <u>Economics of Activity</u>

Twelve (12) Submitter's in support (No's 4-9, 11-15 & 19) described either the national, regional or local economic benefits of the applicant's activities at this location.

Recommendation **Economics of Activity**

I recommend the Submitters' comments **not be accepted as** economic benefits of the activity on public conservation land do not meet the requirements of section 17U (Matters to be considered by Minister) and is not a consideration under the Conservation Act 1987.

Issue 16 New information provided by objector

There were a number of comments by an objector, UphighNZ represented by Guillaume Charton (Objection 23) in his opportunity to speak at the Hearing, where <u>new information</u> about NZSki Limited's operations at the Remarkables ski field was presented.

Hearing Rule 2 states:

2. The objector or submitter may only cover matters raised in their written objection or submission, including any clarification of and further information relevant to those matters.

UphighNZ represented by Guillaume Charton (Objection 23)

The following points made by the objector when speaking at the Hearing were not matters specifically raised in their written objection and should not be allowed:

- Why the need for more land. Exhaust all available options rather than expand. Better capacity
 management to minimise pinch points by offering flexibility during, for example, low traffic periods
 and possibly extending skiable days during the week.
- Dozen of irrefutable points global warming, destruction of natural resources, impact on third parties.
- This is a 20th century issue. Lots of ski fields especially overseas are shutting down and going bankrupt, and who foots the bill, the community.

Recommendation New information provided by objector

I recommend that the objector's new information presented at the Hearing **not be accepted** in accordance with Rule 2.

Issue 17 Applicant right of reply/Rebuttals

During the Applicant's right of reply at the Hearing, several comments contravened Hearing Rules 8 & 9.

Appendix 3 contains the Applicant's right of reply as presented at the Hearing. Some of these points have been noted above in Issues 1-15.

The remaining points from their right of reply are considered rebuttals and should not be considered, as they do not relate to any misunderstood or misrepresented objection or submission. These points have been itemised below under each Rule and, the reason for the rebuttal has been shown in bracketed red text.

8. At the end of the Hearing the applicant has the right of reply, but only to clarify points they consider have been misunderstood / misrepresented, or to propose solutions to matters raised.

- The significant benefits to the local economy from the existence of the ski fields are indisputable. An economic study by Benje Paterson in 2019 demonstrates this identifying the ski industry to provide 7500 jobs in Queenstown Lakes and GDP of more than \$200m in 2019. This study indicated that tens of thousands of our local community access the ski area for recreation this is relevant for the Conservation Act.¹⁰ [No misunderstanding of points raised by submitter 13, Benje Paterson Limited]
- 9. The applicant may not reiterate the merits of the application, re-present or expand on their application, or introduce new information.

Substantive issues – points of clarification or correction

- 1. Firstly, some submitters have suggested that our proposal will result a reduction in their ability to access recreation in the Rastus Burn (FMC, F&B). This is incorrect.¹¹
 - FMC's submission focuses on the recreational interests of their members ahead of the recreational interests of the wider public. The submitter misses the fact that skiing and snowboarding are recreational activities more than 250,000 visits per annum at The Remarkables alone. In addition, the existence of the ski area has enabled access for many other recreation activities to flourish ski touring, hiking, rock and ice climbing etc. [Reiterates the merits of the application, re-presents or expands on their application and, introduces new information]
 - NZSki works hard to maintain continual public access over its private land at the base of
 The Remarkables road and invests many hundreds of thousands of dollars per annum to
 maintain its road that ensures safe public access to the ski area. [Reiterates the merits
 of the application, expands on their application and, introduces new information]

¹⁰ Substantive issues – points of clarification or correction, item 1, bullet-point 3

¹¹ Substantive issues – points of clarification or correction. Item 1, bullet-points 1, 2 & 4

- These facts show that the assertion that this is for a "small minority who ski" is false. They only need to spend some time in Queenstown or Wanaka in the Winter months to see how important skiing is as a recreational pursuit and the wellbeing of our local community. We're proud to support our community's wellbeing in this regard and we're committed to providing and maintaining access to the wider public to the Rastus Burn Recreation Reserve. [Introduces new information]
- 2. To clarify the need for a new lift alignment and higher elevation (F&B, FMC)¹²:
 - Firstly, it is important to note that this proposal is not an expansion of the ski area. It is the replacement of a 37 year-old chairlift within an existing ski area subzone where chairlifts are fully anticipated under both the Otago Conservation Management Strategy and the District Plan. The chairlift must be replaced to ensure the most modern H&S standards are met and to provide the best possible infrastructure for ski area guests. [Re-presents or expands on their application and, introduces new information]
 - Forest and Bird have raised concerns about future development plans. To reiterate, this permission is about replacing existing infrastructure therefore debate about future expansion can be appropriately considered during future applications. [Re-presents application]
- 3. Turning to ecological and landscape values (F&B, NZAC, UpHigh)¹³
 - Our ecological report shows that there are no significant ecological effects and we have changed the positioning of the chairlift stations and towers to ensure this is the case. A range of mitigations are incorporated into our proposal. [Reiterates the merits of the application, re-presents or expands on their application]
 - NZSki has demonstrated over a number of years our commitment to enhancing the environments in which we operate. We are committed to ensuring we have a net positive impact on the environment. This point is recognised by many of the submitters in favour or our proposal. [Introduces new information]
 - With regards to lizards and gecko, the herpetologist assessment did not observe any over a 5-hour period. We also know that lizards and gecko are rare at >1600asl. [Represents or expands on their application]
 - All landscape effects have been discussed within the Landscape and Visual Report prepared by Blakely Wallace Associates.
 - i. The report concludes landscape and visual effects outside the ski area subzone are classified as low, and within the ski area subzone as low to moderate which is considered acceptable. This type of infrastructure is expected by both the Otago CMS and the District Plan and the character of the wider alpine environment will remain dominant. [Re-presents or expands on their application]

¹² **Substantive issues – points of clarification or correction.** Item 2, bullet-points 1 & 3

¹³ Substantive issues – points of clarification or correction. Item 3, bullet-points 1, 2, 5 & 6

- 6. Finally, Ngai Tahu's brief submission claims that a 40-year term locks out Ngai Tahu from the whenua¹⁴.
 - We will continue to discuss this with Ngai Tahu to ensure we can understand and promote its cultural connection to Kawarau. [New information]

Recommendation <u>Applicant right of reply/Rebuttals</u>

I recommend that the above comments made by the Applicant during its right of reply at the Hearing be considered as rebuttable in accordance with Hearing Rules 8 & 9.

I note that the full assessment of the merits of the entire application, and the matters that the Minister may consider, will be considered in the decision support document.

¹⁴ **Substantive issues – points of clarification or correction.** Item 6, bullet-point 3(i)

7.0 APPLICANTS REPLY

At the hearing the applicant gave a verbal response which was followed up by a written reply included in APPENDIX 3. These replies have been referenced where relevant in the above discussion points on the objections and submissions received. They are also discussed in the final recommendations in this Report.

8.0 RECOMMENDATIONS

I have made recommendations to you in respect of the extent to which objections should be allowed and submissions/comments accepted in section 6.0 in this Report. These, in no way, are the entire list of matters that must be considered in the decision document when assessing the application.

Recommendation 1 – Confirm the objection or submission analysis

I recommend the above analysis of objections or submissions in section 6 be approved.

<u>Recommendation 2 – Seek further information on the application</u>

That the Decision Maker may wish to seek further information from the applicant.

Objectors asserted that several aspects of the application are either incomplete or inadequate, for example:

- it lacks key information pursuant to section 17S(a) refer to Issue 2
- it "fails to adequately describe the application" pursuant to section 17S refer to Issue 2
- it fails to adequately consider the impacts on the Lake Alta backcountry visitor experience refer to Issue 6
- the Philip Blakely assessment is inadequate refer to Issue 6
- no adequate invertebrate assessment refer to Issue 10.

Recommendation 3 – Assessment of Otago CMS 2016

That the Decision Maker carry out a comprehensive assessment of the application against all relevant Parts of the Otago CMS, based on the variety of matters referred to throughout this Report.

Summary

With regard to the three recommendations above, if the Minister's delegate decides whether or not to proceed with the proposal pursuant to section 49(2)(e) after considering the contents of this Report, a Decision Support Document (DSD) will be prepared consolidating all relevant information on the application to allow the Minister to deliberate and make a decision. The DSD contains feedback from third parties such as iwi and Conservation Board, DOC district office and technical staff contributions and assessments, analysis of objections or submissions and views heard at the hearing, and statutory analysis.

I recommend that consideration of any perceived incompleteness, insufficiency or inadequacy of the application be considered as part of the Minister's consideration of the DSD, as the Minister would need to be satisfied that the provisions of Part 3B of the Conservation Act 1987 have been met to enable a decision to be made on the application.

Janine Sidery, Statutory Manager, Eastern South Island Region as Delegate of the Director-General of Conservation as Chair of the Hearing Panel

Date: 21 April 2023

Recommendation:

1. Note the summary of objections and comments received during the public notification process:

Yes / No

Comments: I have read the summary of objections and comments

2. Note the recommendations as to the extent to which objections should be allowed and submissions should be accepted:

Yes /-No

Comments: I am supportive of the recommendations in this report on what objections should be allowed, and the submissions to be accepted

3. Note the recommendations on further information to be considered:

Yes / No

Comments: I note the recommendations. The applicant should be asked for more information to ensure the application satisfies Part 3B of the Conservation Act, and can be fully considered in preparation of the DSD. I will lead an internal team meeting to determine what information is required.

4. Having considered the contents of this report, I agree that this proposal can proceed pursuant to section 49(2)(e) of the Conservation Act 1987:

Agree / Disagree

Comments: In receipt of additional information in response to submissions and objections, this application should have a DSD prepared so a decision can be made.

Aaron Fleming, Director, Southern South Island as Delegate of the Minister of Conservation

Date: 2 May 2023

SUMMARY OF APPENDICES

APPENDIX 1: SUMMARY OF ALL OBJECTIONS AND SUBMISSIONS (NUMBERED 1-24)

APPENDIX 2: SUMMARY OF OBJECTORS APPEARING AT HEARING - Record of Comments from Objectors or Submitters at Hearing (includes questions from the Chair)

APPENDIX 3: APPLICANT RIGHT OF REPLY – Applicant's verbal and written response during Hearing

Note: Applicant also supplied a hard-copy of its response after the hearing which included comments on other objections and submissions

DOC-6861710 46

APPENDIX 1: SUMMARY OF ALL OBJECTIONS AND SUBMISSIONS (NUMBERED 1-24)

Sub#	Name / Organisation	Support /Neutral/ Oppose	Objection or Submission
1	Matthew Tyrrell	Oppose	Expansion of the Remarkables Ski Area cannot go on indefinitely, when will the proposed expansion become 'not enough'? The Remarkables is a unique environment that is there for all the public to enjoy, not just ski enthusiasts, and any further expansion of the current infrastructure will not only have a detrimental effect on the look and feel of the valley, but have a devastating effect on the environment. I would question whether expansion of this lift is the thin end of a wedge. More capacity = more visitors. They require parking (the Remarkables already struggles with this at present levels) - so more land will doubtless be required to satisfy this need. Followed by an expanded base building? Growth is not always the best option when considering the needs of the community. Although growth will doubtless provide some extra employment over the winter months, it is at the expense of the community as a whole, with profits being exploited from our natural environment and placed in the hands of private business interests. There are no particular parts of this application that need to be addressed, it should be refused - our natural environment is not for exploitation by private business, DoC owns the land and is a trustee of it for everyone, not a small minority who ski, and certainly not for private business interests.
2	Quentin Nolan	Support	NZSki has made a huge commitment to the local community, the existing chairlift is old & needs to be replaced & NZSki has a track record of operating responsibly on public conservation land.
3	Duncan Fea	Support	NZSki at The Remarkables has made a huge contribution to the local community through the provision of recreational opportunities including: Safe access to the mountains and ongoing conservation activities in Rastus Burn and beyond. The existing 37 year old, 4-seater chairlift needs to be replaced so that NZSki can meet the very latest health & safety and customer service standards. Supporting NZSki and this application is important to me because NZSki has more than 20 years experience and proof that it is able to operate responsibly on public conservation land and contribute to community wellbeing, positive conservation outcomes and the economy. I implore this application be approved.
4	James (Jim) Boult	Support	I have been involved in tourism locally and nationally for over 40 years. I am a former CEO, director and Chair of a number of very large tourism businesses. In addition, I am a former deputy chair of Tourism NZ and director of TIA. For 6 years until October 2022, I was mayor of New Zealand's principal tourism destination, Queenstown Lakes. I consider myself therefore to be knowledgeable on tourism matters.

			This application seeks to update an important part of Queenstown's tourism infrastructure which has existed since the 1980's. Pre Covid, tourism was NZ's largest foreign exchange earner and by number, the largest source of employment in Aotearoa. While Covid impacted that for a period, the industry is well on it's way to recovery. The importance of the tourism industry cannot be overstated, and this application seeks to invest a significant sum in replacement infrastructure. Ongoing investment like this is vital to the recovery and viability of the industry. I am therefore delighted to see NZSki undertaking this initiative in the current economic environment. The ski industry is the one sector of the tourism industry which has continued to enjoy reasonable trading through Covid, and its importance in terms of resilience is obvious. NZ Ski is one of a handful of very significant businesses in the industry and has made a very large contribution to NZ and locally here. NZ inc needs to support initiative such as this. Approval of the application in it is entirety.
5	Tom Elworthy	Support	I support the application to replace this aging lift which is a critical part of the ski resort. I note the proposed line is only slightly different to the current one and the effects will be very minor. Approval in full of the application as proposed.
6	Novotel Queenstown Lakeside (Jim Moore - General Manager)	Support	I support the application based on the fact that the Ski Industry is an integral part of the tourism offering for the region and as such needs to be delivering an experience that meets the expectations and needs of those that come here. The current chairlift does not meet the experience level of the other facilities and as such is past it's use by date. By bringing this up to date the experience will be greatly improved. The current skiable terrain is very good however by offering more area the experience will be better and will better handle the numbers of skiers better without further impacting on the local environment. NZ Ski have demonstrated that they are professional operators that value the guest experience and the reputation of Queenstown. Happy with the application.
7	Garreth Hayman	Support	Complete application, No changes required, the application should be approved. I am making a submission of support, as NZSki has more than 20 years experience, and have proved that they are able to operate responsibly on public conservation land achieving positive conservation outcomes, and provides a large contribution to community wellbeing and the economy. The Remarkables and NZSki make a significant contribution to the region, providing safe access to the mountains, and on going conservation activities in the Rastus Burn and Beyond. The existing chairlift needs to be replaced to meet todays standards. No changes required, the application should be approved.
8	Brad Rowe	Support	 I support this submission because: NZSki and The Remarkables has made a huge contribution to the local community through the provision of recreational opportunities including; safe access to the mountains and ongoing conservation activities in the Rastus Burn and beyond. The existing 37-year-old, 4-seater chairlift needs to be replaced so NZSki can meet the very latest health & safety and customer service standards. Supporting NZSki and this application is important to me because NZSki has more than 20 years experience and proof that it is able to operate responsibly on public conservation land and contribute to community wellbeing, positive conservation outcomes and the economy.

9	Felicity Hayman	Support	Complete application, No changes required, the application should be approved. I am making a submission of support, as NZSki has more than 20 years experience, and have proved that they are able to operate responsibly on public conservation land achieving positive conservation outcomes, and provides a large contribution to community wellbeing and the economy. The Remarkables and NZSki make a significant contribution to the region, providing safe access to the mountains, and on going conservation activities in the Rastus Burn and Beyond. The existing chairlift needs to be replaced to meet todays standards. No changes required, the application should be approved.
10	Charlie North	Support	Complete application, no changes required, the application should be approved. I am making a submission of support, as NZSki has more than 20 years experience, and have proved that they are able to operate responsibly on public conservation land achieving positive conservation outcomes, and provides a large contribution to community wellbeing and the economy The Remarkables and NZSki make a significant contribution to the region, providing safe access to the mountains, and on going conservation activities in the Rastus Burn and Beyond. The existing chairlift needs to be replaced to meet todays safety standards. No changes required, the application should be approved.
11	Luke Sanderson	Support	I strongly support the replacement of the current fixed grip quad chairlift in Shadow Basin with a high-speed six-seater chairlift at The Remarkables Ski Area. As a Queenstown local, and someone who has skied on The Remarkables since 2003, I am in strong support of this proposal to install a six-seater chairlift in Shadow Basin, for the following reasons: 1. The current chairlift was installed in 1985, and the drive station of the current quad chairlift was built with consideration to the location of the former base building. The drive station relative to the current base area poses a number of issues, as it requires an awkward uphill walk and set of stairs to access. The new chairlift and landscaping around the bottom station of the new chairlift would address this problem. 2. The current chairlift also has a mid station (at Towers 7 & 8) which is in a high traffic location, has not been used for many decades, and removing this would ease congestion for skiers on the Calypso trail (the main groomed trail in Shadow Basin). 3. The return station of the current chairlift sits at 1943m. A significant amount of terrain (including Alta Chutes and East Face) is currently only accessible through a 10-minute hike. The new chairlift would finish at a higher altitude, simplifying access to some of the most iconic ski terrain in the Southern Lakes region. 4. The speed of the current chairlift is approximately 2.1m/s. I would expect the speed of the new chairlift to be comparable to the existing two detachable chairlifts at The Remarkables (which operate at 4.2m/s). Further, the current lift must be slowed to 1m/s for the embarkation and disembarkation of foot passengers, which results in a very slow ride up during sightseeing hours, having a detrimental impact on skiers and snowboarders. The new lift will also be able to transport 2,400 passengers per hour (versus 1,500 on the current lift). This will help reduce lift queues. 5. From an environmental perspective, NZSki invest an enormous amount of time and resources

			I declare my full support for this proposal, and would encourage DOC to ensure that this a possible. I would be extremely disappointed if this project was not able to be completed in delays associated with the approval of the Sugar Bowl chairlift replacement in 2018 and 20 and I do not want to see this repeated. The uncertainty facing Whakapapa and Turoa Ski A North Island skiers to Queenstown. Further, the opening of the borders to overseas skiers visitors to Queenstown. It is absolutely imperative that ski field infrastructure is able to covisitor numbers.	n time for the 2024 winter season. The 019 had a detrimental impact on skiers, Areas is likely to see a huge spike in has also resulted in a massive influx in
12	Ross Copland	Support	- Support for the case to replace the Shadow Basin chairlift Discussion on requirement to undertake earthworks and snowmaking, irrespective of rejective of the suitability of the new alignment selected Discussion on the effects of constructing a new chairlift in the Rastusburn Recreation Resmethodology and mitigation of the likely effects Support for restoration of the modified stream bed back to its original RL Support for adjacent to the base building and cut to fill of est.10,500m3 of earth for this purpose, reiconstruction of the original lift Support for construction of a building for storage and maintenance of the lift chairs whe Support for excavation and backfilling of a services trench along the alignment of the lift Support for the need for control rooms and proposed colours for them and the lift station The proposed Activity, works and Structures could not be undertaken elsewhere and are consideration set out in Section 17 of the Conservation Act, and are consistent with the Conservation Act, and are consistent with the Conservation activity in New Zealand, particularly for children and fami opportuninities to access New Zealand's rugged, high-risk alpine environment outside of commercial ski areas. Fostering the renewal and upgrade of infrastructure at these ski ar national wellbeing, and a key mechanism by which we can encourage more NZ'ers into ohighest rate of obesity in the OECD - alpine recreation is part of the solution The applicant, NZSKI, has a track record of excellence in the development of alpine infrastructures, consultants and the local DOC team, they have worked collaboratively to pic low impact earthworks, re-vegetation, soil conservation, waste and biodiversity manager. See attached submission document.	serve and support for the proposed relocation of the lift loading area instating the original ground level prior to in not in use. In not inconsistent with any matters for Dtago CMS which states a preference for the comparative safety of our reas is of the utmost importance to our ur great outdoors. NZ has the third structure. Together with their specialist oneer many successful techniques for

13	Benje Paterson Limited (Benje Patterson, Economist)	Support	This submission supports the assertions made on pages 27 and 30 of section 6 of the "Shadow Basin Application Form (includes Appendix A and B)" that the Remarkables, in conjunction with other ski fields in Queenstown-Lakes District offer valued "recreational and tourism opportunities". In 2021, I (Benje Patterson) was commissioned by NZSki and Real NZ to assess the contribution of skiing to the Queenstown-Lakes economy. Analysis was based around the four major ski areas operated by these entities – Cardrona, Coronet Peak, The Remarkables, and Treble Cone. Key findings of my research across the four ski areas was: Tourism-related findings:
14	Mark Orr	Support	I am in support of all aspects of the application by NZski Ltd to replace the old, dated Shadow Basin lift with the new alternative. I am in support of this application being approved by the Director General due to the following: - There has been lift serviced ski access to this section of inbounds terrain since the commencement of the Rastus Burn ski area, now known as the Remarkables. The current lift has been in operation since the ski area's approval and inception, opposing it's replacement serves no logical basis. - The new proposed lift line allows for less skier and equipment long term impact near the Shadow Basin tarns. - The new lift location will provide safety and access improvements for members of the public. - Energy saving improvements will be actuated through the efficient and technology of a modern lift service. - I would encourage the Department of Conservation to utilise this approval to reasonably leverage NZski to provide either monetary or in-kind concessions for further environmental improvements/mitigations for the State Park environment of the Remarkable ranges or beyond. There is a huge opportunity for DoC to work with concession holders nationwide to provide a means of further funding to expand better outcomes in environmental stewardship combined with commercial and recreational improvements for all New

			Zealanders. There are literally millions of hectares of true New Zealand wilderness under Department of Conservation management. Surely it is progressive to responsibly develop long existing concessions to their full potential, while protecting true wilderness areas from unmitigated future development? Again, there is and always has been a clear opportunity for DoC to work with concession holders in partnership to jointly fund and manage existing concession areas for the betterment of the conservation entity of New Zealand as a whole. I do not have any issue with any aspect of the submission and believe that it is in the best interest of the Department of Conservation, NZski Ltd, the New Zealand Tourism industry, the environment of Shadow Basin and local residents for this requested installation to be approved by the Director General.
15	Skyline Enterprises Limited (Geoff McDonald (CEO))	Support	 Skyline SUPPORTS the consent application for the following reasons; NZSki makes a big contribution to the local community and the operation at the Remarkables is a key leisure and outdoor sports facility for NZers and visiting tourists The current existing facility needs to be replaced to meet community needs and to ensure modern, safe operating systems NZSki have a proven track record of operating at the Remarkables in a responsible, safe manner. They will adhere to conservation principles and deliver a first class product This facility is important for the local economy, providing jobs and value added infrastructure. we support the application as it stands, no amendments required.
16	Destination Queenstown (Mathew Woods, Chief Executive)	Support	The replacement of the 37-year-old 4-seater chairlift to a more efficient highspeed 6-seater lift at the Remarkables Ski Area, Queenstown. Queenstown is the Southern Hemisphere's premier four-season destination, and with four world class ski areas, ski is a major part of that. To maintain our reputation, we need to continue to provide excellent service with facilities that are kept up to date. Enabling skiers to move swiftly and efficiently in a modern and larger ski lift across the mountain will reduce queues on the ground and enable time for more recreation. This will significantly enhance the visitor experience and encourage repeat visitation of the domestic market which is so important to us. (The ski market is mostly domestic - followed by Australia.)
17	The Royal Forest and Bird Society of New Zealand (Forest & Bird) Chelsea McGaw	Object	See Appendix 2 (Hearing Notes)
18	New Zealand Alpine Club (NZAC) Karen Leacock	Neutral	 10. Our submission The Club is NEUTRAL on the current NZSki concession application above. We believe the submission is lacking in depth and information required for a complete analysis of the effects on our members and the general public, and therefore cannot support or oppose the application without sufficient information on the points below. Other submissions

The Club is aware of and broadly supports the submissions by The Queenstown Climbing Club and the Federated Mountain Clubs acknowledging they both support similar user groups to The Club.

12. Public consultation

We note with disappointment that NZSki has not consulted with any user groups prior to submitting the concession application. NZSki is very aware of the large number of interest groups who regularly use and value the area, and it would have been prudent for consultation to have taken place as part of standard project process.

13. NZSki concession to operate in the Rastus Burn Recreation Reserve

We have requested, from the DOC, the status of the overarching concession for NZSki to operate in the Rastus Burn Recreation area. At the time of submitting, we had not received a response. We understand that this concession may have expired. If this is the case we believe it is inappropriate to be considering another concession of this magnitude whilst the main concession is being reviewed.

14. Shadow Basin

Shadow Basin provides access to the country's most valued alpine climbing and tramping areas - the West Face of the Remarkables, The Grand Traverse of The Remarkables, The Telecom Towers, and the Queen's Drive (alpine tramping). The West Face and Queens Drive can only be accessed via the col at the top of the current Shadow Basin Lift. This is normally accessed by using the cat track which runs from the skifield to Shadow Basin.

15. Effects on the Lake Alta Cirque

Our members use the Lake Alta Cirque in summer and winter for rock climbing, walking, mountaineering, ski touring, climbing festivals and climbing instruction.

The Lake Alta Cirque, although close to the skifield, has remained generally clear of visible skifield infrastructure. Both in summer and winter, people can have the experience of a remote and backcountry area, within easy access from the skifield road.

The concession application does not consider the effects of the new work on the Lake Alta Cirque and its visitors. The Club is particularly concerned about the visual effects of the infrastructure from the Lake Alta Cirque, and the loss of peace and quiet for people recreating in this area, due to the more significant numbers of skiers in the area. These effects should be assessed and presented as part of the concession document.

16. Construction plan

There is no detail within the concession on the construction plan. The Club requires that the area be kept clean and tidy with due concern taken for the environment in which construction is taking place.

17. Public access during the construction period

		There is no detail within the concession application as to how public access and interface will be managed during the construction period.
		The Club request that if the concession is granted in any form, conditions are placed such that construction is managed so that the road and top carparks are always open to the public with continued access to the rest of the Rastus Burn Recreation Reserve and the Remarkables Conservation area.
		Our concern is if work is being done in Shadow Basin, that access to the West Face (for climbing) and the Queens Drive (tramping) will be affected. These two popular areas are accessed via the cat track to Shadow Basin and the col at the top of the current Shadow Basin lift.
		In previous years during construction periods, the road has been closed to recreational users, or the road has been open only to the lower carparks. Having the top carparks closed will affect the time taken to access climbing and tramping areas which may become too long to make it a worthwhile trip, effectively restricting reasonable public access.
		Previous road closures have been based on Health and Safety concerns. It is The Club's view that Health and Safety issues can be mitigated and managed if this is a requirement built into the construction planning.
		18. Public access after installation Intensification of the Shadow Basin area may result in restrictions to users of the area, and there is no indication in the concession document of how this may be affected after installation. The Club requests that this is included as part of the concession application and require that the public can have the same access to the areas above, as they do at present.
Totally Tourism Limited	Support	NZSki and The Remarkables has made a huge contribution to the local community through the provision of recreational opportunities including safe access to the mountains and ongoing conservation activities in the Rastus Burn and beyond. The existing 37-year-old, 4-seater chairlift needs to be replaced so NZSki can meet the very latest health & safety and customer service standards. Supporting NZSki and this application is important to me because NZSki has more than 20 years' experience and proof that it is able to operate responsibly on public conservation land and contribute to community wellbeing, positive conservation outcomes and the economy. Investment in tourism and recreational infrastructure is important to the local, regional and national communities and the economy.
		Grant a concession which provides sufficient tenure to warrant the investment and practical flexibility to allow the applicant to meet any imposed conditions. Balance environmental and other conditions against the positive and practical development of the area.
Federated Mountain Clubs (FMC)	Oppose	See Appendix 2 (Hearing Notes)
	Federated Mountain Clubs	Federated Mountain Clubs Onnose

			See Appendix 2 (Hearing Notes)	
21	Queenstown Climbing Club Incorporated	Oppose		
22	Ken McIntyre, Outdoor Recreation Teacher Wakatipu High School	Neutral /Oppose	in the Lake Alta basin. Also, there is more potential collision conflict with those increased skier/rider numbers and the more passive snow craft participants. I am aware that the ski field has now been in operation for nearly 40 years and as a submitter opposed to the original consent to operate, I can also see the benefits of the ski field for access to the Rastus burn/Lake Alta area. However, it does concern me that there has been more and more modification of the area and this is seldom able to be effectively hidden-preserved. Hard to say but ideally the only way is to decline it	
	UphighNZ		See Appendix 2 (Hearing Notes)	
23	(Guillaume Charton)	Oppose		
24	Te Rūnanga o Ngāi Tahu (Te Rūnanga)	Oppose	Te Rūnanga o Ngāi Tahu (Te Rūnanga) provides the following response to the concession application by NZSki Limited (NZSki), which was publicly notified by the Department of Conservation (the Department) under section 17SC of the Conservation Act 1987 (the Act). The concession application is for a lease, licence and easement to replace and realign the existing Shadow Basin passenger lift system and associated infrastructure within the Rastus Burn Recreation Reserve. The proposed term of the concession is 40 years. Te Rūnanga was disappointed to learn of this concession application from third parties instead of receiving direct engagement from the Department about it. Te Rūnanga has been engaging with the Department for some time in relation to its approach to issuing concessions within the Ngāi Tahu Tākiwa. Te Rūnanga remains concerned that the Department's approach does not reflect its obligations under section 4 of the Conservation Act 1987 (section 4).	

Te Rūnanga has clearly and repeatedly conveyed its view on how the Department should interpret and apply section 4 in concessions management, as affirmed by the Supreme Court in its decision Ngāi Tai ki Tāmaki v Minister of Conservation [2018] NZSC 122 (the **Ngai Tai decision**). We consider that the tenets from the Ngai Tai decision are the start-point and primary consideration for the Department's approach to concessions.

The Remarkables mountain range is an area of great significance to Ngāi Tahu. The Conservation Area is a tangible and intangible representation of Ngāi Tahu whakapapa with Ngā Puna Wai Karikari a Rākaihautū having been shaped by Rākaihautū, with the two mountain ranges of the Conservation Area, Kawarau and Tāpuae-o-Uenuku, also named after our tūpuna.

This whakapapa connection with the archaeological, written and oral records enables the exchange, expression and recognition of Ngāi Tahu mātauranga tuku iho. It provides an ongoing presence of the mana of Ngāi Tahu in its takiwā.

The term of the proposed concessions is very lengthy - 40 years. A decision to grant the concessions to NZSki will, therefore, prevent Ngāi Tahu from connecting to, or benefiting from, that part of their tākiwa through the concession for several generations. NZSki has already had the benefit of these concessions for a significant period. The effect will be that Ngāi Tahu — who have already been prevented from connection with, or benefiting from, this area through the concession for decades — will be locked out for another generation. While an immediate active participation interest may not exist at this present point in time, this may not always be the case.

Decisions being made now in relation to concessions, favouring the incumbent and failing to consider Ngāi Tahu interests in a section 4 compliant manner, will result in adverse intergenerational impacts for Ngāi Tahu whānui. We have previously asserted our view that until a section 4 compliant process is applied, concessions in areas of significance such as the Remarkables should be granted on a limited basis.

We also note that this term is far beyond what is generally permitted under section 17Z(3)(a)(c) of the Act. NZSki has explained in its application that the 40-year term is to recoup the cost of investing \$15 million on project.

Te Rūnanga is not persuaded this is an exceptional reason. For the reasons outlined above Te Runanga **do not support** the granting of the proposed concession for a term of 40 years.

Page | 1

Shadow Basin Lift Renewal Submission

Ross Copland | BE (Civil), BCom, MBA

About the submitter

I have 7 years experience working in New Zealand's largest commercial ski areas including development of infrastructure with a significant focus on sustainability and conservation in both Queenstown and the Central North Island.

During my four years as Ski Area Manager at Coronet Peak Ski Area I was involved with the renewal of snowmaking, new trail development, night skiing infrastructure, and major chairlift maintenance and operations. Over the following 3 years as Chief Executive at Ruapehu Alpine Lifts (operator of Whakapapa and Turoa Ski Areas) I led the development of new chairlifts, surface lifts, a large Gondola and various supporting infrastructure developments including a major snowmaking and night skiing upgrade.

Immediately after my time with Ruapehu I returned to Queenstown to lead the development of the Remarkables Gondola as Chief Executive of Remarkables Park Limited, a significant property owner and developer in Auckland and Queenstown. This project required close collaboration with the applicant NZSKI Limited, the local Department of Conservation management and staff, and allowed me to develop a more detailed understanding of the site-specific challenges, constraints, unique biodiversity and wetland areas, landscapes and natural values of the Rastus Burn Recreation Reserve and Remarkables Ski Area which operates within it. I have a working knowledge of the Queenstown Lakes District Plan, including the Ski Area Subzone that applies.

No conflict of interest: I am making this submission in my personal capacity, and I have received no benefit, either monetary or non-monetary from the applicant, nor any other offer of incentive or reward of any kind which may compromise my independent opinion on this application. I have no employment or business relationship of any kind with the applicant.

I am currently employed as Chief Executive of the New Zealand Infrastructure Commission but this submission is not related to, or endorsed by the New Zealand Infrastructure Commission in any way.

Submission

I have a strong interest in The Remarkables Ski Area and its ongoing development and renewal having learned to ski there in the late 1980's. My children have also learned to ski at Coronet Peak and the Remarkables. Skiing has become an important activity for our family and a great way to access the mountains quickly and safely. NZSKI is one of a handful of commercial operators that has continued to invest in renewing its assets over the past two decades ensuring enhanced safety and improved quality of experience for visitors. It has however, become increasingly difficult for concessionaires to develop and renew infrastructure on conservation land so I felt it was important to write and outline why I believe the Department of Conservation should have confidence granting approval for this application.

I have reviewed the application to remove the end-of-life Shadow Basin Chairlift and replace it with a new Chairlift on a modified alignment with associated trail works, snowmaking, building structures and earthworks.

I support for the proposal to replace the Shadow Basin chairlift because;

- The Remarkables Ski Area represents a small % of the Rastus Burn Recreation Reserve which represents a tiny % of the Remarkables Conservation Area which represents a tiny % of alpine conservation land in New Zealand. And Shadow Basin reflects a small percentage of the Ski Area itself. And The Remarkables Ski Area has been set aside for the express purpose of providing alpine recreation. Thus, this exactly the right location to build ski area infrastructure irrespective of the temporary effects associated with construction and terrain modification.
- Additional capacity is required to meet strong population growth in the region combined with continued domestic and international visitor growth to the Queenstown region.
- o Shadow basin is high quality skiing terrain and provides access to one of the most iconic views in New Zealand the view to the northwest from "the lookout" over the front face of the Remarkables range. The lift will also provide access to some of New Zealand's best freeride terrain where New Zealand athletes are now achieving success on the world stage and can only continue to do so with lift access to appropriate terrain which this proposal provides.
- o The new lift will have the following benefits compared to the existing lift:
 - enhanced safety by providing a considerably faster journey (which reduces duration of exposure to heights and the elements), multiple system redundancies, the ability to store chair's under cover out of harmful UV light which degrades plastics and fabrics quickly and reduces the risk of corrosion to critical components), the use of multi-pole electrical drives and evacuation drive motors which can evacuate the lift line without requiring static line evacuation procedures which are higher risk, the ability to recover from a collapsed bullwheel bearing, and the benefit of reduced ice formation during rime-ice forming climatic conditions which can increase the effective rope diameter and reduce grip-rope friction. New lifts also feature far lower loading and unloading speeds reducing one of the highest risk areas by allowing the chair to detach from the haul rope and move at a much lower speed than a 'fixed grip' design like the existing Shadow Basin chairlift.
 - higher capacity, reducing queue times and better matching the capacity of the terrain with the capacity of the lift reducing the potential demand for another lift to be added in future.
 - significant environmental benefits by having nearly one third fewer intermediate tower structures (requiring disturbance of 5 fewer sites along the lift line) and lower visual impact/prominence, far greater energy efficiency, an oil-free drive motor reducing the risk of spills at the drive station, the potential for regenerative braking systems, and an alignment which is further away from significant wetlands in Shadow Basin compared with the existing lift. The proposal to reinstate the original RL at the loading area is a significant restoration effort that not only enhances the accessibility of the lift for less able-bodied skiers (including paralysed skiers using a sit-ski), but also restores the natural contour at the toe of this prominent slope adjacent to the new base building. There are also significant environmental benefits associated with snowmaking in Shadow Basin which can't be overlooked as climate change continues to reduce the natural snow-pack depth over time. The benefit of storing water in the form

of 'snow' in the Shadow Basin will be increasingly significant in the midsummer months when snowmelt continues to replenish the various tarns, wetlands and streams that flow from this catchment, in turn helping to reduce water temperatures and maintain a survivable environment for invertebrates and biodiversity that relies on continued water supply and low water temperatures. In parts of the US and Europe snowmaking is now actively encouraged given the beneficial attributes of offsetting reduced snowpack depths due to climate change and this is one of the co-benefits of supporting winter tourism in alpine areas like the Remarkables.

- All scenarios involve significant earthworks and site disturbance
 - Whether like-for-like replacement, or a new lift on a new alignment (as proposed), significant earthworks will be required.
 - There is no option that involves no earthworks, even permanent removal and nonreplacement of the lift will require significant earthworks to remove the existing structures.
 - When evaluating this proposal decision makers should reflect on the fact that there is no 'do nothing' case available given the age of the existing lift and the need to increase capacity, while noting the considerable benefits associated with the new lift on the proposed alignment.
- I support the new alignment selected.
 - The alignment has placed the top station well below the skyline avoiding the potential visual impact on the skyline.
 - The alignment avoids significant wetlands in the basin.
 - The alignment and lift design allows 5 fewer towers than the existing lift reducing impact on the environment by reducing site disturbance and earthworks.
 - The location of the bottom station improves access for those of lower ability including disabled athletes, children and senior skiers. It also provides the opportunity to restore part of the surrounding terrain to its natural contour by removing 10,500m3 of imported fill material.
 - Avoiding prominent ridges reduces the wind speeds the lift line and skiers will be exposed to while still providing access to the basin and chutes.
 - The alignment makes good use of existing trail development work mitigating the need for additional trail development work.
 - Increased vertical elevation will have the effect of spreading skiers over a greater area of terrain ensuring that the additional lift capacity safely and enjoyably accommodates the additional number of users.
- Discussion on the effects of constructing a new chairlift in the Rastus Burn Recreation
 Reserve and support for the proposed methodology and mitigation of the likely effects.
 - NZSKI and DOC staff have spent several decades developing and refining what is now referred to as the Protocol for the Rehabilitation of Natural Alpine Environments following Ski Area Development (PRNAE). During my tenure at Coronet Peak I had first-hand experience working under an earlier iteration of this protocol and saw the incredible results that were able to be achieved with often surgical-like earthworks techniques as opposed to traditional bulk excavation methodologies. We achieved very high survival of transplanted species and excellent soil retention and restoration which provided an enhanced opportunity for self-seeding of delicate alpine species such as Dracophyllum. I also had the opportunity to observe infrastructure developments at The Remarkables including

the installation of the permanent snowmaking water pipeline from Lake Alta which remains one of the finest examples of surgical-quality excavation in a highly sensitive alpine environment that I'm aware of and was championed by the Ski Area Manager who took and continues to take an active interest in biodiversity and restoration of the Ski Area.

- NZSKI/DOC's PRNAE represents New Zealand industry best practice for earthworks, soil and vegetation management. In my day to day work I am yet to come across a more rigorous, risk weighted approach to managing bulk earthworks and terrain modification in highly sensitive alpine environments.
- NZSKI has built up a very experienced group of contractors and suppliers who
 understand and buy into the vision they have for soil and biodiversity conservation
 who have robust training and oversight procedures to ensure batters are
 appropriately shaped, plants removed for transplanting are well cared for, soil is
 appropriately conserved, and any new surprises or learnings are captured for future
 reference.
- Support for restoration of the modified stream bed back to its original RL.
 - The proposal to restore the modified stream bed to its original RL demonstrates commitment to restoring the natural environment where practical.
- Support for relocation of the lift loading area adjacent to the base building and cut to fill of est.10,500m3 of earth for this purpose, reinstating the original ground level prior to construction of the original lift.
 - There are many benefits to accessibility, proximity and convenience and safety for users associated with this design. It is also a good opportunity to restore the natural contour and re-establish vegetation in this location.
- Support for construction of a building for storage and maintenance of the lift chairs when not in use.
 - There are considerable safety and durability benefits associated with having the opportunity to remove chairs from the lift line.
 - NZ has intense UV light which breaks down fabrics, plastics, seals, bearings and paint systems on the chair and grip components. Storing the chairs indoors significantly reduces the impact of UV light.
 - Reduced exposure to rain and mist reduces the potential for corrosion. Reduced exposure to wind loads also reduces fatigue loads on metal components and wear on the rope.
 - During rime-ice conditions during winter, there is considerable safety benefit in being able to operate the line overnight free of chairs. It prevents the accumulation of ice on the rope and sheaves (reducing the risk to staff de-icing the line and to customers skiing under the line) while also improving the connection between the grip and the rope increasing grip-pull tension and therefore safety. The limited visual impact and modest earthworks associated with a structure in this location are well justified by the benefits this building will provide.
- Support for excavation and backfilling of a services trench along the alignment of the lift.
 - New Zealand's unique climatic conditions mean our comms cables must be located underground. This is standard practice across all commercial ski area's I have experience with.
 - Previous experience suggests that vegetation along small trenches like this reestablishes very quickly and successfully. The smaller machine proposed for the digging of this trench will have lower ground pressure too.

- Support for the need for control rooms and proposed colours for them and the lift stations and towers.
 - Control rooms are essential infrastructure for the lifts and the colour palette selected is recessive and consistent with other assets on the ski areas.

Snowmaking and Trail Development Context

1998 was a watershed year in New Zealand for snowmaking - it was a disastrous ski season for Queenstown with just a few weeks of operation at Coronet Peak triggering significant investment in a new technology for making snow. The impacts on the wider community and businesses were severe and it was acknowledged a viable long term business model required the enhanced reliability that snowmaking would provide.

Since that time, Coronet Peak has been a pioneer in snowmaking technology adoption in New Zealand with massive improvements in energy, air and water efficiency – learning that was progressively transferred to The Remarkables where a state-of-the-art system has been developed over time as well. While significantly higher, Shadow Basin and the Remarkables will also benefit significantly from improved reliability, wider and safer trails and more consistent snow quality through increased investment in snow making.

It is important to note that snowmaking does not 'consume' water – it simply stores it in the form of snow which is released gradually over the spring and early summer months offsetting the reduced rainfall that occurs during summer. Snow forms an important part of the alpine hydrological cycle and buffers the cyclical, seasonal differences in rainfall and snowfall.

There are very few commercial ski areas globally that operate without snowmaking and none in New Zealand – it is as important as the chairlifts themselves and must be seen as a 'package' of investment.

The final point to note here relates to the benefits of earthworks and trail development – as the surface roughness, gradient and pitch of the slope is reduced, far less snow is required at the start of a season to make it safe for skiers. The permanent shaping of a 30m wide piste provides a significant annual energy saving through reducing water pumping and fan power requirements associated with making snow. There are also significant safety benefits which analysis of ACC data over the years has shown – well designed piste has vastly lower injury rates from skier/boarder falls than off-piste or poorly developed piste due to earthworks constraints or barriers which restrict the ability to correctly shape the fall-line and trail. The proposed 30m piste is not excessive, but represents a good standard width that reflects the significance of the indigenous biodiversity (minimising the area disturbed) while balancing the necessary width for a skier to make safe turns and come to a stop if required. In my view, the applicant has struck a good balance between keeping most of the basin unmodified and untouched, and providing a workable area of piste for safe skier and boarder descent. Decision makers should note that the applicant could have sought a far wider or more extensive network of trails and features in their proposal than they have.

Otago CMS reflections with regard to the Proposal

The Otago CMS pp154 states:

- Commercial ski fields typically require considerable infrastructure and terrain modification.
 - It is clearly foreseen in the CMS that terrain modification is a necessary part of ski area development.

- The Proposal outlines relatively modest terrain modification (area disturbed and volumes of cut/fill) in the context of the Ski Area subzone and relative of infrastructure developments of similar scale. It is also supported by a very robust approach to recovery and transplanting of the natural vegetation present which represents best practice and demonstrates consistency with the values set out in the CMS.
- 3.25.1 May allow further development of existing authorised ski fields, where their natural values are already modified, in preference to the development of new ski fields.
 - The Remarkables is a well developed ski area. It benefits from very low visibility from any proximate vantage point making its infrastructure almost invisible to those looking from even the most prominent locations such as the Crown Terrace.
 - It is thus entirely consistent with the CMS that renewal of existing assets would be supported, particularly in Shadow Basin given the historical modification and infrastructure development that has been undertaken. The restorative elements of NZSKI's proposal also support the intent of the Otago CMS and show a willingness to go well beyond the 'do minimum' that may have been typical when the original lift was installed.
- 3.25.2 Should in considering the development of new and existing authorised ski fields apply
 a precautionary approach to the approval of new structures, accommodation facilities and
 terrain modification and consider both the likely effects of water use (for snow-making), the
 likely longevity of the field in the face of climate change, and any appropriate land
 remediation and facility removal costs should the ski field cease to operate.
 - In making their assessment, DOC must note that there is very limited climate-related risk to the technical or commercial viability of the ski area over the life of the proposed asset. This can be readily ruled-out as a matter for consideration given relatively recent analysis of the impacts of climate change on snowpack and accumulations that indicates Shadow Basin is likely to retain skiable levels of snow cover well beyond the life of these assets.
 - Water use for the purpose of snow-making has potentially significant benefits now, but is likely to have tremendous benefits over time as the impacts of climate change increase the variability of summer rainfall increasing the importance of snow-pack stored water. It is also useful to note that snow-making does not 'consume' water in the same was a potable water network for example. It merely changes the water phase from liquid to solid allowing for seasonal storage in the form of snow replicating the natural accumulation of snow which may have previously occurred.
 - It must also be noted that one of the impacts of climate change is actually increased snow accumulation (total precipitation) in some winters and that in those years the snowmaking system will remain idle drawing no water or electricity.
 - On balance, the matters of consideration in section 3.25.2 provide no basis for declining or requesting modifications to the applicants proposal.
- Page 43 of CMS: Otago's landscapes and wildlife are important to New Zealand's domestic and international tourism. Tourism concessionaires provide opportunities such as guided walking/cycling, skiing, angling, four-wheel driving, helicopter access to public conservation lands and waters and wildlife viewing. Many tourism concessionaires already contribute to conservation via sponsorships, donations, staff involvement in projects and raising awareness of the value of conservation through their tours.
 - The management team at The Remarkables have shown a particular passion for and commitment to sustainability and best practice. They were the first commercial ski

area to ban smoking in New Zealand, have championed recycling and waste recovery and have worked closely with DOC to develop the shared protocol for undertaking ski area development in a sensitive way through their once-in-a-generation renewal of the ski area buildings and supporting infrastructure. They went to some considerable lengths to provide public transport at their own cost during the summer construction of the new base building facilities and have continued to offer tens of thousands of discounted lessons and passes annually to children and families across the Whakatipu and wider Murihiku region. The team has also demonstrated a willingness to respond to constructive criticism and continue lifting its own development standards when required.

 The track record of the team and their network of suppliers should provide decisionmakers with confidence that this proposal will be executed in accordance with the documents supplied.

Conservation Act reflections with regard to the Proposal

Section 17 sets out a number of questions and criteria that need to be addressed by the proposal including whether the activity could be reasonably located elsewhere, whether the addition is necessary, whether the requested lease/easement/concession is appropriate and so on. In each case it appears that this application satisfies the criteria as described in the application and supporting documents. There appears to be little, if any, basis for this application to be declined provided it is carried out in accordance with the methodology proposed by the applicant.

Duration of the Concession - 40 years

It has often been my experience that members of the public query the required length of the concession – in my view 40 years is the absolute minimum necessary to make an investment of this magnitude for a business that operates with the inherent business risks all ski areas are subject to and under the complex, costly and active-landlord style of operating model the Department of Conservation has established for concessionaires in New Zealand.

Certainty of tenure is a critical requirement for any lessee or concessionaire and the Applicant is no different. This concession will require significant fees to be paid to the Department of Conservation and will require the applicant to incur tens of millions of dollars of capital and operating costs over the life of the assets. I encourage decision makers to grant the Applicant the full 40 year concession term they have sought noting their excellent track record as an operator and commitment to continued reinvestment and relationship with the Whakatipu community over the life of the ski area so far from Mt Cook Group to NZSKI — The Remarkables continues to be a well-managed, well-governed Ski Area that represents an excellent example of proactive asset management and operational best practice.

Conclusion

This is a high quality application with carefully considered impact analysis and appropriate avoidance, mitigation and offsetting of effects where they exist. It does not pretend to have nil effects, but makes a compelling case for why the effects and mitigations proposed are appropriate in the context. This is a development which brings significant co-benefits to the community, the Ski

Area and the accessibility of the Rastus Burn Recreation Reserve to a range of users by a who has demonstrated a commitment to best practice and a willingness to champion su leadership for over a decade.	
Decision makers should have confidence in approving this application as proposed and c work closely with the applicant to ensure it is implemented as documented.	ontinue to

Ross Copland, 17 July 2023

rosscopland@gmail.com

docCM-7292215

APPENDIX 2: HEARING NOTES

Record of Comments from Objectors or Submitters at Hearing (includes questions from the Chair)

Objector/	Objection or Submission Summary	Comments at Hearing
Objector/ Submitter The Royal Forest and Bird Society of New Zealand (Forest & Bird) Submission 17 (Oppose)	The applicant is pursuing other statutory approvals under the Resource Management Act for the proposed development from both the Otago Regional Council and Queenstown Lakes District Council. These processes are occurring concurrently with the Concession application, however at time of this submission they are not currently available for comment/submission. Forest and Bird could not gain an advantage in trade competition through this submission. Forest and Bird wishes to be heard in support of this submission. If others make a similar submission, Forest and Bird will consider presenting a joint case with them at the hearing. Forest and Bird opposes this application for the reasons set out below and seeks that the concession application be declined. FOREST AND BIRD COMMENTS: Reasons for Opposition 1. In response to NZSki's application for new lift towers and terminal building in 2018, Forest and Bird expressed concern that over the years there has been a "creeping development" of the Ski fields activities and consequent impacts on the environment. This makes it difficult to manage the ecological impacts and creates a situation where one development necessitates another. This should not continue. There is need for a long-term management plan that includes the identification of the remaining ecological, natural character and landscape values, in addition to the remaining regionally significant wetland and sets out how these will be protected¹. This statement is still true and relevant. 2. The application mentions that one of NZSki's strategies to adapt to climate change is to target future development at higher elevations at Remarkables where there is greater natural snowfall. This indicates that there will be more development in the future as the impacts of climate change are being realised, and granting this application will lead to successive further consent and concession applications.	Represented by Chelsea McGaw – Regional Conservation Manager (RCM) Otago & Southland Comments: Concerned at creeping development towards higher altitude areas This application is the 'first of the ramp" – more to come Why the need to realign and expand to higher altitude use existing alignment as effects will be significantly less Native vegetation disturbance 40,000m² plus relocation of cushion & fellfield vegetation Weed spread (detrimental) Fragmentation of reserve Feeding habitat – ecological – wildlife Expansion into unmodified areas Herpetofauna (lizards) disturbance. Concerned that only 5 hours spent monitoring lizards. Peripatus – highest elevation recorded Alpine area important for invertebrates and concerned that insufficient assessment carried out by applicant on impact of earth disturbance. Landscape values - new and visible sign of ski field structure and adverse effects on natural character

	the future on how to protect reserve rather than piece by piece fragmented basis. e towers located along its path. All above cluding the bottom and top stations. Initially bottom station, Intermediate towers and lastly ble any inground cabling will be removed along
the top station and lift hut. Where pote the length of the chair lift line. 3.2. It is difficult to determine if the ecolo existing infrastructure which is being been assessed, but should be. 3.3. The application provides no information replaced in its current alignment and extending accessibility to higher elevated levels due to effects of climate chang and authorised ski fields, where application proposes realignment/extending authorised ski fields, where application proposes realignment/extending replaced along the same alignment activities cannot be reasonably under the granting of the application, the associative vegetation will result in cumulative effects biodiversity. This application needs to be dimpacts, as well as its direct impacts.	A. Application 42,442m². Total area of disturbance 28,000m² and 14,000m² and just added two numbers together A. Application 42,442m². Total area of disturbance 28,000m² and 14,000m² and just added two numbers together A. Application 42,442m². Total area of disturbance 28,000m² and 14,000m² and just added two numbers together A. Application 42,442m². Total area of disturbance 28,000m² and 14,000m² and just added two numbers together A. Application 42,442m². Total area of disturbance 28,000m² and 14,000m² and just added two numbers together A. Application 42,442m². Total area of disturbance 28,000m² and 14,000m² and just added two numbers together A. Application 42,442m². Total area of disturbance 28,000m² and 14,000m² and just added two numbers together A. Application 42,442m². Total area of disturbance 28,000m² and 14,000m² and just added two numbers together A. Application 42,442m². Total area of disturbance 28,000m² and 14,000m² and just added two numbers together A. Application 42,442m². Total area of disturbance 28,000m² and 14,000m² and just added two numbers together A. Application 42,442m². Total area of disturbance 28,000m² and 14,000m² and just added two numbers together A. Application 42,442m². Total area of disturbance 28,000m² and 14,000m² and 14,00

Objector/ Submitter	Objection or Submission Summary	Comments at Hearing
Forest & Bird	² Department of Conservation - Otago Conservation Management Strategy 2016	
	https://www.doc.govt.nz/globalassets/documents/about-doc/role/policies-and-	
	plans/otago/otago-cms-2016-volume-1.pdf	
	5. Extensive earthworks are proposed, not only for the construction of the new lift towers,	
	but also for ski trails, access and snow making infrastructure (and presumably the	
	removal of the old infrastructure in its existing alignment).	
	5.1. There is a "Protocol for the Rehabilitation of Natural Alpine Environments Following	
	Ski Area Development Between Department of Conservation and NZSki Limited."	
	(PRNAE). The scope of the document includes any work that results in any	
	environmental disturbance including (not limited to) the indigenous vegetation,	
	native fauna, soil, wetlands, streams, lakes and natural landforms of the ski area.	
	The applicant proposes to undertake all earthworks in accordance with the relevant	
	protocols for site works contained in this document.	
	5.2. If consent is granted, it is of utmost importance that Department of Conservation	
	staff conduct regular monitoring to observe progress and assess effectiveness of	
	measures undertaken by the developer. This must include providing advice,	
	troubleshooting unexpected problems, adjusting management approaches and, if	
	necessary, requiring corrective action to ensure the objectives of the protocol are met.	
	6. Forest and Bird are pleased that NZSki has modified the proposed works so that all	
	Regionally Significant wetlands mapped in ecological studies in the vicinity of the works have been avoided.	
	7. The proposal will result in the disturbance of indigenous vegetation. E3Scientific were engaged to complete an ecological assessment, in which they consider the potential	
	adverse effects on indigenous vegetation and biodiversity to range from low to high.	
	8. The proposed vegetation clearance includes areas of natural rockfield, and natural,	
	regenerating or relocated vegetation. The total area of disturbance over all of the areas	
	surveyed by E3 Scientific will be approximately 42,442m2 (an additional 4,257m2 of the	
	access road was not surveyed, and the access paths to the towers have not yet been	
	finalised).	

Objector/ Submitter	Objection or Submission Summary	Comments at Hearing
	8.1. Within this total area of disturbance of 42,442m2, approximately 28,322 m2 is unmodified areas which includes rockfield and natural vegetation, and 14,120m2 is modified, which includes disturbed areas and relocated vegetation. 8.2. No threatened plants are located within the study area, however a range of At Risk or Data Deficient plants are present. These include: • Brachyscome montana - Data Deficient. • Aciphylla simplex and Anisotome lanuginose - At Risk – Naturally Uncommon. • Carex talbotii (Carex berggrenii) - At Risk – Declining. 5 • Myosotis drucei, although Not Threatened, is not considered common. Myosotis drucei is only known from a handful of locations within the Rastus Burn. 9. The ecological magnitude of the effect of disturbing the mixed fellfield and cushionfield areas has been assessed. These areas are proposed to be relocated to ensure the connectivity and size of the areas is not reduced. However, as the assessment identifies, the success of relocating cushion and fellfield vegetation is still in the trial phase, therefore it is unclear whether this mitigation will reduce the level of impact. Due to this, the assessment states a high ecological value and a moderate magnitude of effect to this plant community. 10. The level of effect of weed spread, without good management measures, has been assessed as very high. 11. The fragmentation of native vegetation has been assessed as very high without management, and a weed management plan has been recommended for the edges of all relocated vegetation. An assessment of the current level of weeds in the area, along with	Comments at Hearing
	the success of existing weed control would have been useful in reviewing this application. 12. The range of vegetation communities and habitats found within the areas studied for the ecological assessment are assessed as suitable to provide feeding, foraging, and breeding habitat for the NZ Pipit (At Risk – Declining), kea (Nationally Endangered), and eastern falcon (Threatened – Nationally Vulnerable). 12.1. The assigned ecological value under the EIANZ (Roper-Lindsay et al., 2018) for these species is Very High (Robertson et al., 2021).	

Forest & Bird 13. The ecological assessment highlights that unmodified areas provide higher value than the modified areas. This proposal will result in more modified areas being created, and less unmodified areas. 14. An analysis of the success of current and previous restoration work would have been helpful in order to assess the likelihood of success of the proposed mitigation/vegetation relocation works. 15. The herpetological assessment did not observe any lizards, or signs of lizards. However,	
this is likely because of only five hours of lizard surveying undertaken. The proposal area, which consists of exposed rock, loose rock, shards, scree, cushion field and patches of indigenous tussockland, is typical of lizard habitat. Although none were found, it is likely that they are present. 15.1.All indigenous lizards (and therefore their habitats) are legally protected from disturbance or harm. 15.2. Lizards are likely to be injured or killed during earthworks, as well as suffering habitat loss. 16. During the herpetological survey, one peripatus/ngaokeoke was found at proposed Shadow Basin Chairlift Tower 8 (Plate 2). 16.1. The discovery of ngaokeoke is significant as this is a poorly understood organism. They are infrequently encountered in the alpine zone and may not have been previously discovered at such an elevation. In addition, Ngaokeoke have not yet been formally recorded in the Remarkables Range.	

Objector/ Submitter	Objection or Submission Summary	Comments at Hearing
Forest & Bird	Figure 1: Location of Ngaokeoke observation (yellow dot) 16.2.Ngaokeoke are an ancient species, which have been around for over 500 million years, according to the fossil record. They are absent from much of New Zealand and have a scattered, discontinuous distribution - typical of a relic fame. 17. The application did not include an invertebrate assessment. Invertebrate sightings were noted by E3Scientific during their ecological assessment, however a thorough assessment of effects on invertebrates has not been completed. Alpine environments can be important habitats for native New Zealand invertebrates such as wētā, grasshoppers, powelliphanta/giant snails, moths and butterflies, spiders, cicada and beetles. Invertebrate habitats and communities are easily disturbed or destroyed by earthworks and vegetation clearance. 17.1. The Remarkables are covered by the Department of Conservations Western Lakes and Mountains/Ngā Puna Wai Karikari a Rākaihautū Conservation Management Strategy 2016 - The area is identified as supporting high invertebrate diversity, including endemic and threatened species, such as several species of giant weevil, two black cicadas, a flightless stonefly and a rock-bluff moth. 18. The Department of Conservation has identified an increasing need to manage high altitude biodiversity and how to effectively to reverse declines in biodiversity. Allowing developments such as this is contradictory to this statement ³ .	

Objector/ Submitter	Objection or Submission Summary	Comments at Hearing
Forest & Bird	3 Department of Conservation – Alpine Habitats	
	https://www.doc.govt.nz/nature/habitats/alpine/#:~:text=Alpine%20habitats%20are%2	
	Ohome%20to,spiders%2C%20cicada%20and%20beetles)	
	19. The whole of the Remarkables Skifield Zone is classified as Outstanding Natural Landscape	
	(ONL). This classification is a clear indication of the very high landscape values of the	
	Remarkables Ski Area and adjoining areas as a whole.	
	19.1. The proposal will present new and visible signs of ski area infrastructure (from	
	outside the Ski Area Sub-Zone) on a prominent ridge of the Kawarau/Remarkables	
	Range. Some of the proposed chairlift and trail works will be visible from a portion	
	of the Whakatipu Basin and limited locations within the Remarkables Conservation	
	Area. From all locations outside of the Ski Area SubZone, the 4WD access track,	
	trails, towers and the top station will be legible to varying extents depending on	
	distance viewed, snow conditions and lighting.	
	19.2. The proposed upper trail works will be visible and particularly so during	
	intermittent snow cover and in certain light conditions. The proposed earthworks	
	will result in some adverse effects on the natural character of Shadow Basin. It is	
	expected these new trails will create a permanent and cumulative effect to the	
	landscape and visual amenity of the Rastus Burn Basin.	
	Statutory Assessment	
	As this application is for a concession and not a consent, it has been assessed under the	
	Conservation Act and Reserves Act only, however it is apparent that this development is	
	contrary to sustainable management under the Resource Management Act. A full statutory	
	assessment will be undertaken when submitting on consent applications through Otago	
	Regional Council and Queenstown Lakes District Council.	
	Conservation Act 1987	
	20. Section 17S sets out the contents required in a concession application. This application	
	fails to adequately describe the ecosystem and biodiversity values of the site due to a	
	limited herpetological survey and no invertebrate survey, therefore the full potential	
	effects of the proposed activity cannot be determined. The applicant also failed to	
	provide a reason for the request as required by the Act.	

Objector/ Submitter	Objection or Submission Summary	Comments at Hearing
Forest & Bird	21. As above, the application does not fully comply with Section 17S and the Minister does	
	not have sufficient information to enable them to fully and adequately assess the effects	
	and the proposed methods to avoid, remedy or mitigate the adverse effects as well	
	consider the potential impacts of climate change and may therefore decline the	
	application under S17U2.	
	22. Under Section 17U (4):	
	The Minister shall not grant any application for a concession to build a structure or	
	facility, or to extend or add to an existing structure or facility, where he or she is satisfied	
	that the activity—	
	(a) could reasonably be undertaken in another location that—	
	(i) is outside the conservation area to which the application relates; or	
	(ii) is in another conservation area or in another part of the conservation area to which	
	the application relates, where the potential adverse effects would be significantly	
	less;	
	The application does not explain why the existing structure cannot be replaced along the	
	same alignment, in which it would be assumed that the environmental effects would be less.	
	It appears that the proposal is for providing enhanced access to new areas. The Minister has	
	to be satisfied that the activities cannot reasonably be undertaken on the existing alignment.	
	23. Section 17 W states:	
	"Where a conservation management strategy or conservation management plan has	
	been established for a conservation area and the strategy or plan provides for the issue of	
	a concession, a concession shall not be granted in that case unless the concession and its	
	granting is consistent with the strategy or plan." This area is covered by the Otago	
	Conservation Management Strategy 2016 (CMS).	
	23.1. The CMS expresses concern about the impacts of climate change in relation to the	
	ski fields and the need to take a precautionary approach to the approval of new	
	structures to avoid the risk of abandoned structures and adverse landscape	
	impacts. The risks and possible impacts of climate change are only touched on very	
	briefly in the application.	
	23.2. The application has not adequately assessed the impacts on natural quiet and	
	current recreational users as per Policy 2.3.21 of the CMS. The proposed lift is	
	current recreational users as per Policy 2.3.21 of the Civis. The proposed lift is	

Objector/ Submitter	Objection or Submission Summary	Comments at Hearing
Forest & Bird	higher in altitude and provides skier access to new areas within the ski field. These	
	developments are additional and the impacts will be cumulative.	
	23.3. The CMS has a preference for developing existing ski fields as opposed to	
	developing new ski fields but requires a precautionary approach in terms of new	
	and additional structures and terrain modification.	
	23.4. Policies relating to ski field development are set out on pp69-70 and 155. In	
	particular Forest and Bird draws your attention to Policies 2.3.21, 2.3.22 and 3.25.1-	
	3.25.6. These policies anticipate concessions for further development and	
	expansion of existing ski fields, including the Remarkables ski field, (Policy 2.3.22)	
	and set out the constraints and expectations. Further development is not a given.	
	23.5. Policy 2.3.21 provides that when considering applications for new utilities,	
	structures or facilities throughout this Place (with the exception of the upper Wye	
	Creek valley), should have particular regard to the potential adverse effects on:	
	a) natural ecosystems, landscapes and natural character, particularly in areas	
	where structures and facilities are currently absent;	
	b) catchment water quality and quantity, including in Lake Alta;	
	c) priority ecosystem units and threatened species;	
	d) natural quiet;	
	e) current recreational uses; and	
	f) opportunities available for such structures or developments off public	
	conservation lands and waters.	
	Forest and Bird notes that the proposed developments are in an unmodified area	
	that has high natural character, threatened species, and outstanding ecological	
	values, which will be affected by the proposal.	
	23.6. Policy 2.3.22 states:	
	May allow further development and/or expansion of The Remarkables ski field (with	
	the exception of the upper Wye Creek valley) in accordance with Policies 3.25.1–	
	3.25.6 in Part Three, provided that adverse effects (including cumulative effects) are	
	avoided, remedied or mitigated on the following values:	
	a) the outstanding natural landscapes and ecological values of The Remarkables and	
	the Tāpuae-oUenuku/Hector Mountains;	

Forest & Bird b) the landscape and ecological (including water quantity and quality) values of the priority ecosystem unit at Lake Alta; c) the recreational experiences of other users; and d) the ability of users to access the area year-round. Forest and Bird do not believe that the cumulative effects of successive developments	
have been assessed, and will be adequately avoided, remedied or mitigated. 23.7. Policy 3.25.2 states that: Should in considering the development of new and existing authorised ski fields apply a precautionary approach to the approval of new structures, accommodation facilities and terrain modification and consider both the likely effects of water use (for snowmaking), the likely longevity of the field in the face of climate change, and any appropriate land remediation and facility removal costs should the ski field cease to operate. Forest and Bird do not believe that the application has included a consideration of the likely longevity of the field in the face of climate change. 24. The Minister has the power under 17X to enforce conditions and the applicant has agreed to conditions recommended by E3Scientific and conditions relating to the PRNAE protocols agreed between DOC and NZski. 24.1. E3Scientific's report recommends management options, it is assumed that the voluntary conditions NZSki have offered are these management options. 24.2. The applicant has not volunteered to include conditions related to the management options recommended by the herpetological survey, and Forest and Bird believe these should be included should concession be granted: • The avoidance of any ngaokeoke habitat (especially adjacent to Tower 8), along the proposed route by micro-siting Shadow Basin Tower sites to determine the position that may best avoid ngaokeoke habitat and still be functional. • Advice from an invertebrate specialist in ngaokeoke and any options that the Department of Conservation may be able to identify. • The Department of Conservation may make recommendations to NZSki to undertake Ngaokeoke management, by way of further surveys or rehabilitation of	

Objector/ Submitter	Objection or Submission Summary	Comments at Hearing
Forest & Bird	24.3. Although these conditions may less the environmental impact for this development	
	proposal in particular, they do not address the cumulative effect of ongoing	
	development in the area.	
	25. The applicant has not mentioned nor volunteered the possibility of payment of	
	compensation for any adverse effects of the activity on the Crown's or public interest in	
	the land concerned which is provided for under S17 X (d).	
	25.1. If concession is granted, Forest and Bird urge the Minister to consider what	
	compensation might be suitable for the permanent damage to the landscape and	
	outstanding natural environment that cannot be avoided, remedied or mitigated in	
	order to create some conservation and landscape gains to make up for the significant	
	losses to these values. Extra restoration in our view would not count as	
	compensation as it is or should be part of either current or past mitigation works.	
	25.2. There are a range of potential compensation options including but not limited to:	
	 Substantive contribution to the Department's land acquisition fund to enable the 	
	possible purchase of another conservation area, with similar landscape and	
	ecological values.	
	 Conservation work to further protect kea and falcon here and elsewhere within 	
	the Hectors/Remarkables Special place.	
	Reserves Act 1977	
	26. The purpose of the Reserves Act is:	
	(a) providing, for the preservation and management for the benefit and enjoyment of the public, areas of New Zealand possessing—	
	(i) recreational use or potential, whether active or passive; or	
	(ii) wildlife; or	
	(iii) indigenous flora or fauna; or	
	(iv) environmental and landscape amenity or interest; or	
	(v) natural, scenic, historic, cultural, archaeological, biological, geological, scientific,	
	educational, community, or other special features or value.	
	(a) ensuring, as far as possible, the survival of all indigenous species of flora and fauna, both	
	rare and commonplace, in their natural communities and habitats, and the preservation	
		76

Objector/ Submitter	Objection or Submission Summary	Comments at Hearing
Forest & Bird	of representative samples of all classes of natural ecosystems and landscape which in the aggregate originally gave New Zealand its own recognisable character. This application is contrary to the Reserve Acts purpose, as it involves significant changes to natural habitats of both flora and fauna in the area, as well as amenity impacts to the natural environment and beauty of Rastus Burn Reserve. Forest and Bird Asks That the application be declined in its entirety due to its effects on natural habitat, uncertainty of success of native vegetation relocation, failure to assess invertebrates, failure to address climate change and cumulative effects of ongoing development in the area.	
Federated Mountain Clubs (FMC) Submission 20 (Oppose)	 SUMMARY FMC opposes the application. We acknowledge that this is in tension with recreational interests enjoyed by some FMC members who enjoy skiing the Remarkables Ski Area. Yet given the importance of Remarkables access to our members, we would support the Application only with guarantees of strong access protection conditions during construction, including relating to parking, and "one up" pass conditions after construction. We submit that DOC can lawfully, and ought to, include such conditions. We also say the Application cannot be properly - if even lawfully - processed if the wider Remarkables concession has expired. FMC has a well-known and longstanding interest in the Remarkables area, yet neither we - nor any recreational club - was approached by NZSki about the Application. For that reason, FMC recently approached NZSki about its interest in access and "one up" conditions. We have received a response proposing that: During construction, access be maintained into Lake Alta, then following the spur up along the ridge dividing Lake Alta with Shadow Basin to the point adjacent to entry into Elevator Chute; and Following construction "one up" access be offered on the Shadow Basin Chair for \$30.00 (as is apparently available on the Remarkables' Curvey Basin lift). The clarity of proposed solutions is welcome, as was NZSki's venturing the suggestions. FMC urges their inclusion as conditions of any concession granted (though we suggest that conditions for Curvey Basin "one ups" also be required, as even many seasoned local skiers have been unaware of the availability of such passes). However, those conditions would not be sufficient. In our view the Application should only be granted with the following additional conditions: a. Protecting access to the top car parks during construction; and 	Represented by Allan Brent, Vice-President. Note: New Zealand Alpine Club (NZAC) and New Zealand Hang Gliding and Paragliding Association (NZHGPA) Are FMC member club's. Commented on New Zealand Alpine Club (NZAC's) neutral submission by Karen Leacock. Speaks for itself. Access issues substantially similar. At this stage John Roberts (on DOC panel) declared a potential conflict of interest as he is a member of NZAC. Chair received process advice from Kelvin Brown (Permissions Advisor) and it was agreed that John Roberts would not ask any questions of Allan Brent. All those present concurred. Primarily the FMC's objection is summarised in para 35 final section of objection. Believes that an application was received for the main lease on 28/11/2021 and, without going into any legal submissions, maintains that in accordance with 17U(1) and 17(S) no potential effects of this application can be

Objector/ Submitter	Objection or Submission Summary	Comments at Hearing
FMC	 b. Conditions protecting access to the Telecom Tower Col during construction (which the above would not guarantee as the NZSki proposal necessitates travelling the ridge access between Pt 2200 and the Col - which is not safe or practicable); and c. Conditions protecting on-going access through the Shadow Basin in all seasons. 8. While simple solutions might mean no conditions are necessary in some cases, this is not such a case. NZSki's (welcome) proposals, in addition to being practically insufficient and not matching skiers' experience on the mountain, are nowhere mentioned in the Application itself, and indeed are in tension with it. In contrast, the Application itself could fairly be described as non-serious in its treatment of recreational access or interests, as we detail below, notwithstanding that the ski field is on public conservation land and enjoys only a time-limited statutory privilege to keep it there. 9. The "whole picture" of the Application is lacking. FMC's view is that DOC does not have fair, accurate or adequate information of the true potential or cumulative effects of the Application. As is increasingly common, NZSki has not met the minimum prescribed application requirements and, strictly speaking, DOC cannot properly consider this Application. It is our hope that DOC will act according to law, and require at minimum further information of NZSki on condition it proposes to guarantee recreational access throughout and after construction. 10. We also understand that the "main" concession for the Remarkables Ski Field may have expired in about March 2022. If that is the case, then the only proper course of action would probably involve the withdrawal or decline of this application so as to better allow the open and full consideration of these effects, and of NZSki's long-term plans for the Remarkables Ski field. The proposed reclassification of the Kawerau/Remarkables Conservation Area is significant context in this regard. 11. We would	 considered as long as the full view (main lease application) is not given. FMC are a strong supporter of recreation. Why oppose this application? Acknowledged that NZSki has provided economic benefit to the region Para 35 of objection. Piecemeal applications does not give full view of actual and potential effects. 40 year term. No justification of why in application - exceptional circumstances. Does it have to be there to pay investment? Limited snow winters are here so are looking at mountain bike tracks? No consideration of recreation in application (passive voice) e.g. Remarkables outstanding climbing in NZ context. FMC an avenue for engagement. Strong public access required pre and post proposal. Thanked Ross Lawrence on past communications about access — doing the right thing. Protection of climbing access before and after any development falls well short of expectations. Access from carparking. Carparking access closed.
access to the "C summit ridge an and once built. 13. These areas co well as some of chair lift would and outright de and Southland	access to the "Queen's Drive" and Remarkables West Face, "Telecom Tower" and Remarkables summit ridge areas – both during the construction of a replacement Shadow Basin Chair (Chair),	 Access from carparking. Carparking access closed, especially top carparks pre development. FMC request one-up passes for Shadow Basin and Curvy
	13. These areas contain New Zealand's most popular opportunities for ice and mixed climbing, as well as some of our most accessible summer alpine rock climbing. The Alta Basin, which a re-sited chair lift would render much more easily accessible by ski, is also popular as ski-touring access and outright destination. Nearby areas routinely host snow instruction courses run by the Otago and Southland sections of the New Zealand Alpine Club (NZAC).¹ The area also hosts the annual Remarkables Ice and Mixed Festival, New Zealand's biggest alpine climbing event.	 as a condition. One-up passes currently \$30. Application materials deficient of recreation. Factually and legally as a result do not give full picture of actual

Objector/ Submitter	Objection or Submission Summary	Comments at Hearing
FMC	14. As such, these areas are at the very foundation of the strength of New Zealand's alpine community. Free and ready access to these areas – in all seasons – is crucial to that strength. Such access includes not only low-avalanche-risk approaches to Queen's Drive, but also handy year-round car-parking. Previous NZSki construction at the Remarkables has affected the latter in particular – needlessly and avoidably.	and potential effects making it hard to assess application fairly. Questions from the Chair
	 15.The same area is also used by recreational free fliers of the New Zealand Hang Gliding and Paragliding Association (NZHGPA),² when daylight, weather and lifted civil aviation restrictions align. It is regarded as an iconic New Zealand "hike and fly" opportunity. 16. We reiterate that we welcome NZSki's access proposals, but they would cut ready access to the Telecom Tower Col, and so to the Queen's Drive and Remarkables West Face. As such they would compromise access to the overwhelming majority of potentially affected climbing access, and leave intact only access to the Remarkables Summit Ridge. These shortcomings would have been apparent to NZSki if it had consulted with local recreational communities. 17. We are aware that recreational clubs including FMC member clubs have made separate submissions on the importance of the area in equally plain terms. PROMOTING RECREATION 18. As an organisation, FMC wholeheartedly supports initiatives that promote low-impact outdoor recreation. Except at superficial levels, this is not such an initiative, and on the contrary NZSki's Application materials show scant regard for the low-impact recreation opportunities in the area, as detailed above. 19. Fostering recreation is also, of course, a DOC function over and above "allowing" tourism.³ While we are aware of views held by some in DOC that recreation and tourism cannot be easily distinguished, the law must be applied nevertheless. This is not a case where making the distinction is challenging – here the interests above can be readily distinguished from the ordinary visitor – or tourist – to the Remarkables Ski field. As such DOC's function in processing this Application can only be to allow the application to the extent it is consistent with promoting the on-going and nationally-significant recreational activity mentioned above. As such, and at minimum, a lack of protective conditions is inconceivable. THE APPLICATION IS DEFICIENT AND HAS NO REGARD FOR	Janine Sidery: Q. With regard to your access issues, is there no other alternative access? A. Issue is across face of basin and having to circle new location of Shadow Basin. Best illustrated by NZ50 Topo map (FMC shared image). At 2200, location known as Telecom Tower down to Telecom Col, access for climbing is difficult and impractical from a safety perspective. Not safe to sidle around basin. The realignment may be workable however it is bluffy country to negotiate.
	and visual amenity and overall human use values of the environment in this assessment of the proposed activities under the Conservation Act". Who exactly "considers" that is unclear. If it	

Objector/ Submitter	Objection or Submission Summary	Comments at Hearing
FMC	was the applicant's planner, they will know that statement to be materially misleading. QLDC plans are not relevant to this application, and do not contain the yardsticks against which the application must be judged. They are Resource Management Act plans made for entirely different public purposes – generally-speaking for containing the effects of the exercise of private rights on private land, and not - as here – the exercise of a statutory privilege on public land administered solely for a statutorily-defined "conservation".	
	Footnote 1 NZAC is an FMC member club. 2 NZHGPA is also an FMC member Club. 3 Section 6(e) of the Conservation Act 1987 4 Application, page 16.	
	22. The statutory landscape here is much more simple. Where there is a conservation management strategy, as there is, any concession granted must be consistent with it. ⁵ The applicable planning document is the Otago Conservation Management Strategy 2016 (CMS). Most relevantly to recreation in the area, the CMS provides:	
	3.25.4: Where practicable, encourage non-skier and/or non-ski season visitor use, and visitor use beyond the ski field consistent with the outcomes at Place	
	23. The Application does not make any attempt to analyse the application against the recreation-related aspects mentioned in the CMS section on Western Lakes and Mountains/Ngā Puna Wai Karikari a Rākaihautū Place outcomes. FMC's review of that part of the CMS found at least 10 relevant references to recreation, perhaps most notably one describing the Remarkables as having "outstanding" recreational values. Yet the best the Application has to offer is that "The proposal will not affect access to the Rastus Burn Conservation Area" – which this submission demonstrates is materially inaccurate, and which treatment would only appear to prevent walls being constructed around entire conservation areas.	
	24. Put simply, the application can only be properly granted if its conditions can make the proposed activity consistent with the outstanding recreational values of the area. These values are summarised above, and again FMC is are aware that recreational clubs, including FMC member clubs, have made separate submissions on the importance of the area in equally plain terms.	
	25. Finally, and perhaps most concerningly, the actual treatment of human use values in the application itself could be well described as non-serious. Again in the passive voice, the application provides that "the proposal is considered to enhance the quality of the recreation experience at The Remarkables Ski Area."	

Objector/ Submitter	Objection or Submission Summary	Comments at Hearing
FMC	26. One might ask who, exactly, "considers" this to be the case. Again, if it is the applicant's planning advisor, FMC's view is that such a view could only be regarded seriously by DOC if NZSki had indeed approached the Wakatipu, Otago and national recreational community before making the Application. That has not occurred. Moreover, while we have welcomed engagement with NZSki on this issue, it has had a history of rebuffing reasonable proposals on road use to the Remarkables out of season, and appears at present to be taking tolls but not maintaining the road.	
	27. Similarly, one might ask whether the applicant's planning advisors could seriously take the position they do on temporary effects – which entirely lacks any consideration of public access during the construction phase – if they had properly understood and assessed the views of the recreational community.	
	Footnote: 5 Section 17W of the Conservation Act. 6 Refer section 2.3 of the Otago CMS 2016, from page 57. 7 See page 31 of the Application. 8 Application, page 18.	
	28. The short point, to repeat, is that FMC could only support this application with strong access guarantee conditions as detailed above, including protecting access through construction sites and protecting practicable car-parking and road year round. This ought to include revisiting Remarkables toll road issues.	
	29. FMC considers that without proposed conditions from NZSki to guarantee access both during and after construction, ie to avoid, remedy, or mitigate any adverse effects of the proposed activity – the Application does not properly meet the requirements of section 17S(c)(ii) of the of Act, and accordingly DOC will not properly be able to process the Application under section 17T. Further, in absence of such proposals, submitters have not had enough information to meaningfully respond and give objections "on" the application (and its effects – properly assessed), this consultation process must also be flawed. ⁹	
	30. It is our hope that DOC will act according to law, and require NZSki to provide further information on conditions that it proposes to guarantee recreational access throughout and after construction – after all the application indicates that conditions have been volunteered in return for granting the concession. FMC will engage constructively in such a process.	
	31. We regret the tone of this part of our submission, though in our experience the Applicant has not always seriously respected outdoor recreation despite enjoying the privilege of using public land for private benefit, nor DOC's legal duties to foster recreation. As such it is necessary to point out	

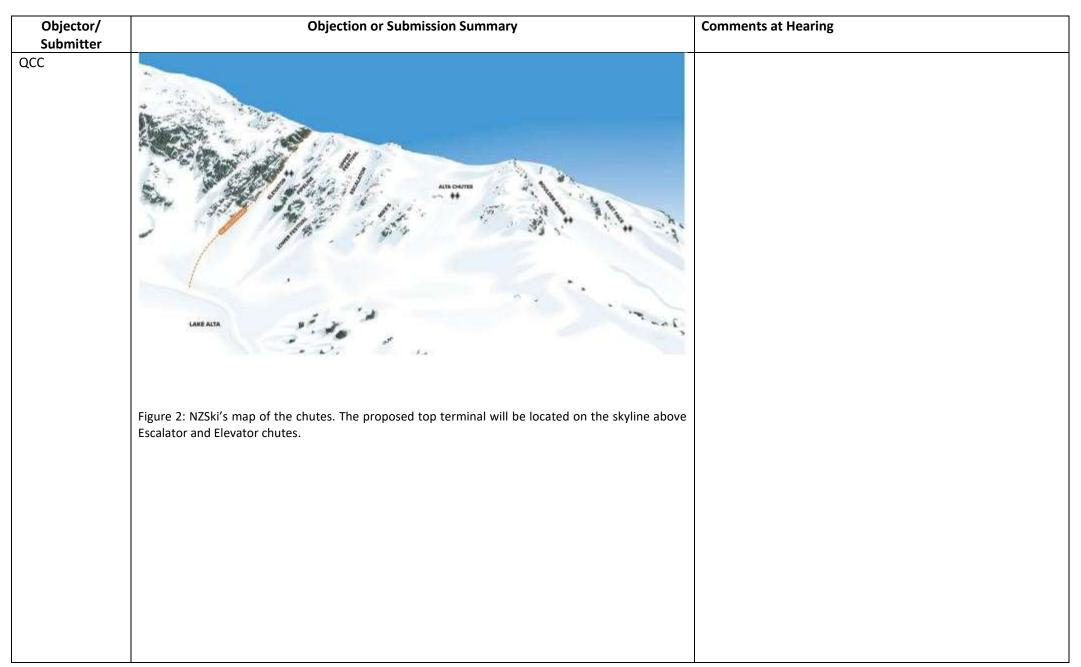
Objector/ Submitter	Objection or Submission Summary	Comments at Hearing
FMC	the shortcomings – including planning and legal shortcomings – in its dealings and Application plainly.	
	OTHER EFFECTS	
	32. Finally, FMC wholeheartedly supports low impact recreation. In this regard, and though we are not ecology experts, many issues of cumulative effects arise.	
	33. First, and unsurprisingly, Application documents explicitly refer to works relating to snow-making. In this regard, the Application includes leases, and a term of 40 years. Leases or licences are limited to 30 years terms except in "exceptional circumstances". 11 Yet the application makes no attempt to justify the exceptional circumstances, merely calling a 40 year term "appropriate". 12 On the other hand, the application also covers issues to do with warmer winters, including over the next 40 years, but significantly fails to mention any concrete actions should maintaining artificial snow in the Basin become unviable in that time – things like bonding for the removal of the lift. 13 If this is not bonded by other concessions, it must be here.	
	34. If this replacement is to be a "last hurrah" for a shadow basin chair, FMC's view is that the Conservation Act will not properly accommodate the trading-off of a short period of easy downhill skiing fun for potential environmental and landscape effects associated with alpine plant, wetland and invertebrate disturbance. After all, like must be treated with like, and similar considerations recently prevented a similar proposal at Cardrona.	
	Footnote 9 FMC participates in this process without prejudice to that position. 10 Refer multiple references to "conditions volunteered". No draft conditions appear to be available. 11 Section 17Z(1) of the Act. 12 See page 29. 13 See page 24.	
	35. More broadly, we understand that NZSki's "main" concession expired in about March 2022. If that is correct, and bearing in mind that there is no such thing as "renewal" of a concession, the only proper course is for the application to be withdrawn or declined such that the whole picture can be considered. Further, and whether or not that is correct, everybody is aware of NZSki's widely-known designs on the Doolan's Basin - and it is obvious that NZSki will benefit through a pattern of making concession applications, and perhaps variations, piece-meal where again the "whole picture" will be lacking. Might Shadow Basin infrastructure, being in a solar aspect, be abandoned in even shorter order than 40 years, with the gear relocated to a yet-to-be-consented Doolan's set up? Or, if the lift "has to stay so it can pay", might this Application "bake in" a set of unknown effects associated with an as-yet unplanned set of bike trails? If so,	

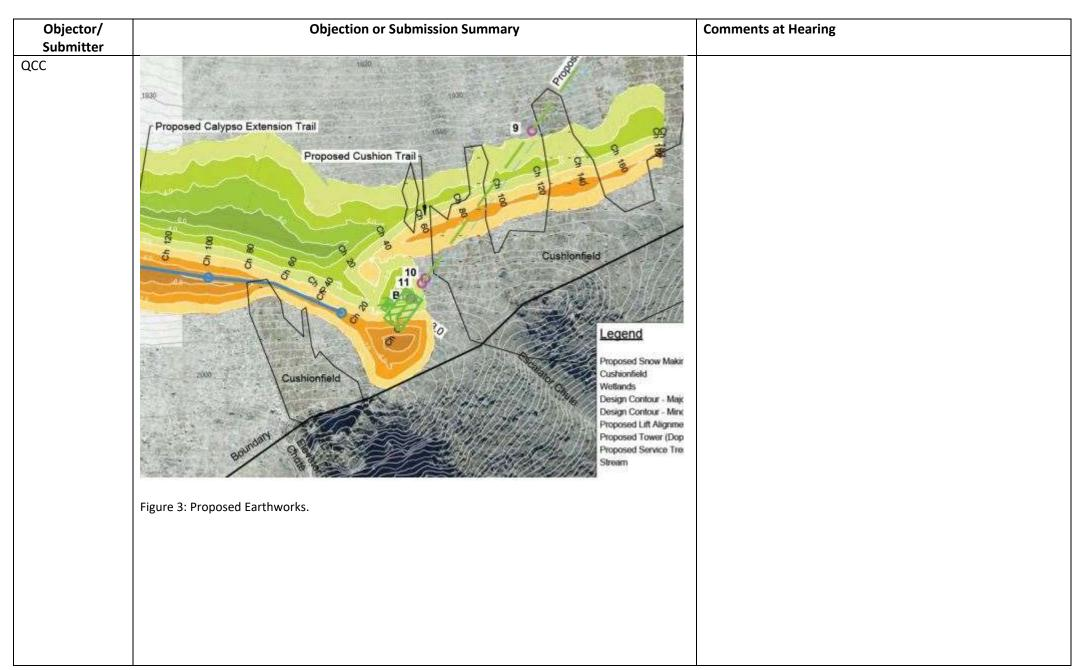
Objector/ Submitter	Objection or Submission Summary	Comments at Hearing
FMC	does the existing landscape plan really show everything it could? How would these indeterminate plans affect, or be affected by, a reclassification of the Kawerau/Remarkables Conservation Area?	
	36. FMC does not say that NZSki should provide DOC a crystal ball containing its own undetermined future plans. But nor does DOC have fair, accurate or adequate information of the true range of currently-known possibilities opened by the new lift - i.e. the known potential and cumulative effects of the Application. Such plans are not market-sensitive and NZSki needs to lay them out. As such, NZSki has not met its section 17S obligation in this regard, leading to further section 17T issues for DOC.	
	37. As such, FMC would welcome any course of action – probably involving the withdrawal or decline of this application – that better allowed the open and full discussion of NZSki's long-term plans for the Remarkables Ski field. Again FMC would engage constructively in such a process. We fully accept that such a course may alter the short-term financial proposition for NZSki in some small way, but it is not DOC's role to ensure that a concessionaire's activity is financially optimised from its own perspective.	
Queenstown	INTRODUCTION	Represented by Peter Nipper, Secretary
Climbing Club Incorporated (QCC)	1. The Queenstown Climbing Club (QCC) has over 4100 members, many of which spend a considerable amount of time in the Remarkables and wider Tapuae-o-Uenuku / Hector Mountains. Our members are avid recreationalists who participate in climbing, mountaineering, ski touring, hiking, camping and other outdoor activities in the subject area.	Briefly introduced QCC. Established 2010, 4,000 members, significant outdoor recreationalists – climbing, ski touring, mountaineering, tramping. Close
Submission 21 (Oppose)	2. Central to the club's values is Kaitiakianga; the guardianship and care for the environment that sustains us, physically and emotionally. QCC has a historied and successful list of projects which support our role as guardian, including projects which involve native planting, removal of wilding pines and pest control. We maintain healthy and collaborative relationships with stakeholders who manage the lands we use (DOC, QEII, QLDC, and private owners).	 association with QEII, local councils, DOC, private landowners. Acknowledged NZSki's contribution to economic wellbeing of Wakatipu area.
	3. QCC has observed the incremental impact on the Rastus Burn Recreation Reserve perpetuated by NZSki Limited (NZSki). While QCC values the contribution NZSki makes to recreational values, especially those associated with snow sports, they have also reduced public access to our public lands. This includes limiting the public access to the reserve or across the Ski Area Sub-Zone (SASZ) to enable NZSki to carry out their commercial activities, the closing of the access road during times of the year for their own purposes (such as construction) and now, the toll to use the road in summertime. We have worked with NZSki in many ways, but we are seriously concerned how further incremental change will limit public accesses to our public lands.	 Pre-emptive of Remarkbles Conservation Area reclassification. Pre-emptive of the area being recognised as a conservation park or national park. This process should be completed before considering any further development.

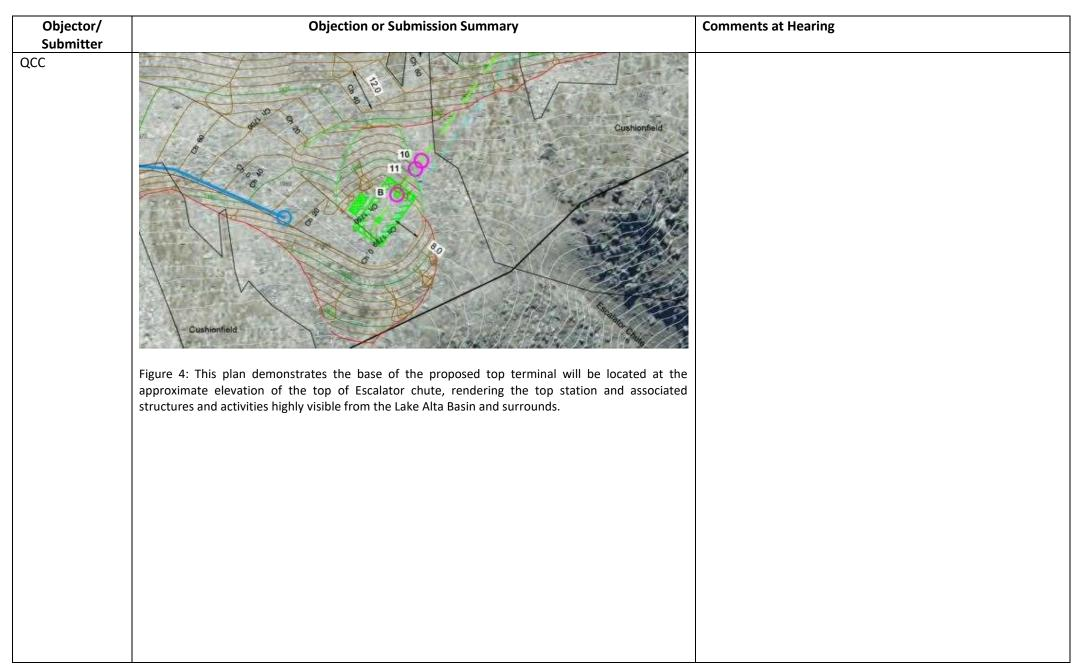
proposal for the following reasons: • The proposal is pre-emptive to. (i) The reclassification of the Kawarau / Remarkables Conservation Area reclassification (ii) The renewal of NZSki's Head Lease, which we understand expired 1 March 2022. • The proposal would result in adverse effects on natural character, remoteness and visual amenity values with particular regard to adverse effects on the Lake Alta Cirque. • The proposal will further limit public access to and enjoyment of public land. • Signification • The proposal does not recognize the effects of climate charge.	ease has expired. This should be settled first prior proposal (as stated by FMC & NZAC) so that an c view of the ski field activity is given. se effects on amenity values – Lake Alta cirque.
THE KAWARAU / REMARKABLES CONSERVATION AREA RECLASSIFICATION PROCESS 5. DOC is currently reviewing the classification of the Kawarau / Remarkables Conservation Area. This reclassification process aims to better 'recognise and protect conservation and cultural values on the Kawarau / Remarkables Conservation Area. The SASZ forms part of the Rastus Burn Recreation Reserve which is in the larger Kawarau / Remarkables. The SASZ forms part of the Rastus Burn Recreation Reserve which is in the larger Kawarau / Remarkables Conservation Area. The much larger Kawarau / Remarkables Conservation Area is currently classified as Stewardship land. However, it is very likely the area will be up-classified. The QCC submitted that the area should become a National Park. We consider the Kawarau / Remarkables Conservation Area is an area of extremely high scenic, natural, remote and recreational value. 6. QCC considers the DOC reclassification a significant piece of work which represents public interest in our nations valuable land assets. We regard this process should be completed prior to the consideration of any further development within the Kawarau / Remarkables Conservation Area, regardless of whether it is in a SASZ or not. 7. We also understand NZSki's Head Lease expired 1 March 2022. We are not aware of any renewal of that lease or the terms of which that has been, or is being considered. ADVERSE EFFECTS ON NATURAL CHARACTER, REMOTENESS AND VISUAL AMENITY VALUES Lake Alta Basin 8. We consider there are significant short comings and oversights in the Landscape and Visual Assessment prepared by Phillip Blakely. The most significant is Mr Blakey's avoidance of addressing adverse effects of the proposal on the Lake Alta cirque. 9. In part 4.2 Mr Blakley describes his methods of determining the proposal's visibility through the use	appe and visual effect shortcomings on Lake Alta — top station highly visible (Item 13 and Figures objection). Cant adverse effects of top station and vorks in alpine basin. QCC maintain proposal be denied solely on adverse effects. If not, or proposal to lower top station off ridgeline and onal assessment of proposed structure with to skyline and natural character with regard to lita cirque. Will be an increase in activity on PCL into Lake proposal is allowed. Negative impact of conflict ther users such as schools over winter, skitouring, courers, other Concessionaire's from, for example, off ridgeline. Se in traffic will degrade remoteness and scenic litems 20-22 in objection). Se Health and Safety management plans are silent of to manage conflict with other recreationists. We Basin is the main access for alpine climbing that obly will involve a pre-dawn start. Concern that ski civities such as snow grooming (and other cions) will hamper or deny access to climbing despecially if areas are closed off for safety reasons ared to areas closed off at Coronet Peak).

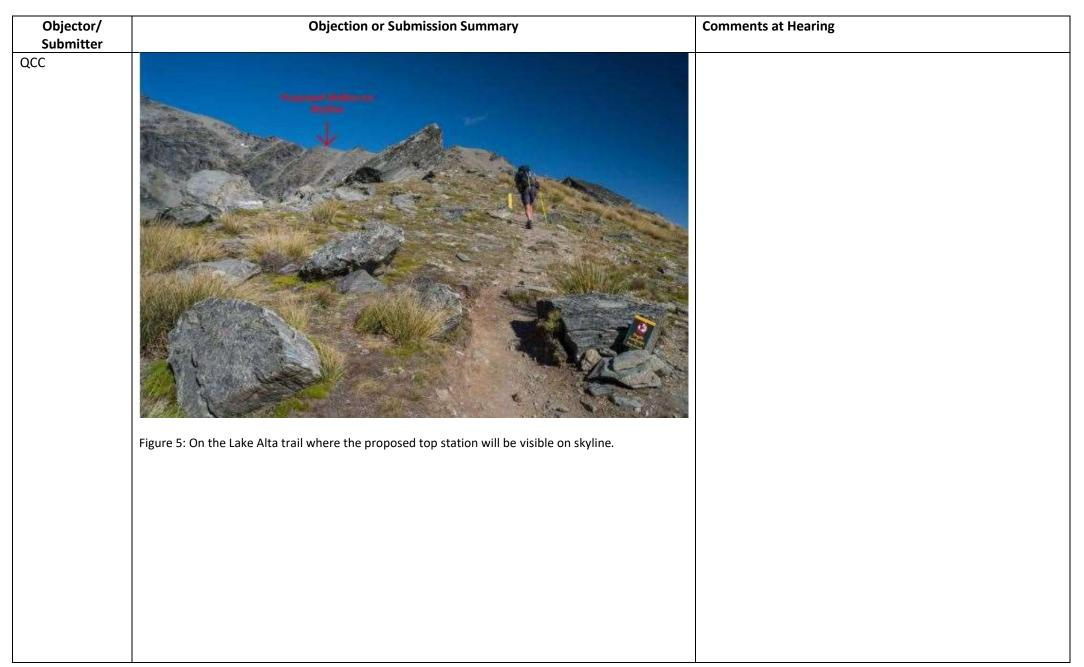
Objector/ Submitter	Objection or Submission Summary	Comments at Hearing
QCC	contour data sets not sufficient for determining the visibility of the proposal, particularly in the localised context. It is clear 1m contours are available as they are provided for in the applicants earthworks plans. 10. It is also unclear whether Mr Blakey has assessed the effects of the proposed earthworks or an approximately 7m high top station, which is proposed to be located near a prominent ridge. We do not consider Mr Blakely's 'Zone of Visual Influence' plans provide any meaningful information and should not be relied on from a visual effects perspective. 11. Mr Blakey does not include a photograph of the subject area from within the Lake Alta cirque, or from any other alpine areas. We question where he has actually visited the Lake Alta area in undertaking his assessment. 12. Mr Blakey does acknowledged in part 2 of his report that the Lake Alta area is a classic Alpine basin which has a remote and backcountry character with high natural character values. We agree and consider the area is one of New Zealand's most accessible and valued alpine environments. 13. After undertaking a thorough review of the application, it is clear the proposal will be highly visible and visible on skyline as viewed from within the Lake Alta Basin. The proposal seeks a 7m high top terminal building (Figure 1) just above the existing Elevator and Escalator chutes (Figure 2). The application states that this will be located below the ridgeline. However, this is not crect as the ridgeline varies in height and to the east, is at a lesser elevation than to the south and west of the top station. The top station is proposed to be 7m above 1,986 masl. In reading the contours in the Southern Land documents, it appears that the proposed base level of the top station is the same as the subtle saddle, southeast of the proposed top terminal (Figures 3 and 4). Views of the ridgeline from the Lake Alta Basin and trail are through this saddle. It is clearly obvious that the proposed top terminal and associated earthworks, chairs, pyl	Appreciate that some areas ned to be closed off for certain ski field operations however, this will be compounded due to expansion into this area and the need to carry out activities such as early morning snow grooming. NZSki's proposed development in relation to carbon footprint and climate change is neither presented in a positive or negative way to address these issues. Snow is unreliable and a ski season unpredictable. Just need to look at Ruapehu to see this demonstrable. The northern aspect of ridgeline has poor snow coverage as this will be exacerbated as time goes on. Snow making operations run the risk of using significant environmental resources e.g. water for snow guns and electricity to power them. This resource use will be over and above what is currently in use. FMC recognises stakeholder (NZSki's) important economic contribution. Does not support application in its current form.

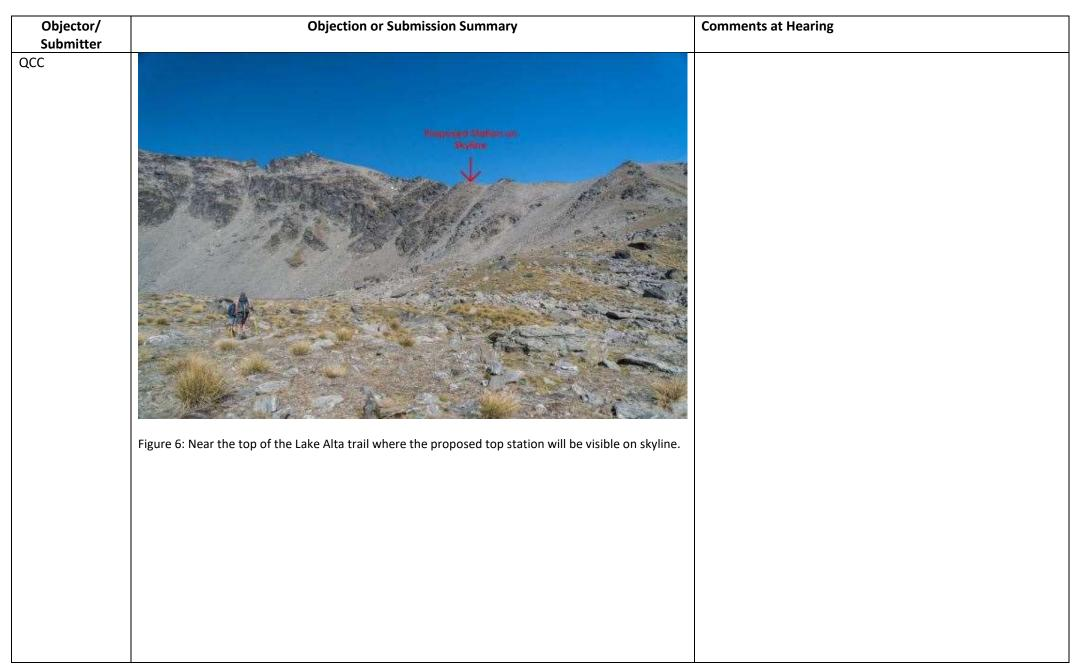
Objector/ Objection or Submission Summary Comments at Hearin Submitter	g
Figure 1: Elevations of proposed top chairlift terminal.	











Objector/ Submitter	Objection or Submission Summary	Comments at Hearing
QCC	Shadow Basin	
	17. While it is accepted that with the SASZ lift structures and some earthworks are anticipated, we consider the proposed earthworks will result in significant modification of a highly natural slope. The north facing slope is a highly natural talus and cushion field slope which is highly visible and forms part of a natural and scenic basin. We consider the proposed earthworks, including those associated with the construction of the lift, will result in significant adverse effects on the visual amenity and natural character of Shadow Basin (Figure 8).	
	Figure 8: The approximate location of the proposed lift line in green.	
	Wakatipu Basin	
	18. While some of the existing ski area infrastructure is visible from within the Wakatipu Basin, the proposal seeks to modify a highly visible slope and ridgeline. We consider the pylons, top station and new ski trails would be highly visible from distant places and will represent a significant change in the visual amenity and scenic quality of the Remarkable as viewed from distant parts of the Basin (Figure 9). We consider this will represent a moderate adverse effect on visual amenity and natural character of the highly valued Remarkable mountains.	

Objector/	Objection or Submission Summary	Comments at Hearing
Submitter		
OCC		



Figure 9: View of the Remarkables from within the Wakatipu Basin. The proposed lift line is indicated in green and earthworks areas are shown in red.

OTHER MATTERS

Access

- 19. The Remarkables holds very high recreation values. Activities such as mountaineering, ski touring and snow shoeing are seeing a steady increase in New Zealand. The Remarkables is known as one the best and most accessible alpine terrains to experience these outdoor activities in New Zealand. In winter more and more people are turning to ski touring and snow shoeing instead of buying ski passes and the Remarkables, particularly the Lake Alta basin, Wye Creek area and The Doolans catchment are popular backcountry areas to recreate.
- 20. This NZSKI submission omits to consider these other users which will be affected. The effect on other users is generally related to NZSki's Health and Safety management plans which it employs so it can undertake its commercial activities (avalanche control, winch cat grooming, snowmobile

Objector/ Submitter	Objection or Submission Summary	Comments at Hearing
QCC	movements, etc.). Intensification of the Shadow Basin area will likely result in further restrictions to users of the area. We note that Shadow Basin provides access to the countries most valued alpine climbing venue, the West Face of the Remarkables. Shadow Basin is also the starting point for the Grand Traverse, one of the most valued alpine traverses in the southern hemisphere.	
	21. Also, outdoor recreation opportunities such as ski touring, snow shoeing and mountaineering will be at threat around Lake Alta as thousands more NZSki skiers will come down from the top of the chairlift to Lake Alta, resulting in potential user conflicts and degrading remoteness and scenic values. Further encroachment into public land from NZSki will change the wintertime experience of the Lake Alta Basin and future generations will not know the basin as a relatively quiet and undisturbed, alpine environment. The many local, national and international students (From Wakatipu High School, Cromwell College, Mount Aspiring College, Dunstan College) who spend their winter weekends with their school involved in outdoor recreation and education activities around Lake Alta, Wye Creek and the Doolans will see this very beneficial experience adversely effected.	
	22. Other concessionaire will also see their product affected, as there will be a very certain change to the ambiance of Lake Alta and its surrounding.	
	Climate Change	
	23. NZSki's application fails to consider the future of the snowsport industry in the face of climate change. International studies and articles show that climate change may lead to the end of ski resorts. Winter as we know it will change and we consider advancing ski area infrastructure, especially that which will result in significant adverse effects such as the subject proposal, should address the reality of climate change.	
	 24. The latest, local victim of climate change is the Ruapehu ski fields (Stuff article here), there is great uncertainty for the future of Whakapapa and Tūroa after having closed down in 2022 due to lack of snow. 25. The facts are obvious: 2022 was the warmest winter on record in New Zealand according to Niwa and their latest report. Overseas ski fields are closing down and by filing bankruptcy communities are forced to pay the bills to dismantle ski field infrastructures as shared in this article. Snow is becoming unreliable due to higher temperatures and ski seasons are very unpredictable. Conservative estimates predict that the majority of ski resorts won't be able to open by the year 2090, just over 70 years away. Our grandchildren might have limited to no opportunities to slide on snow far before they hit retirement age. 	

Objector/ Submitter	Objection or Submission Summary	Comments at Hearing
QCC	26. We consider additional ski area infrastructure, such as that proposed, will result in significant adverse effects on the Remarkables which will be irreversible and that in the face of climate change, the ski area infrastructure will not support any viable future activities. The addition of a chairlifts and change of landscape, including disturbance of fauna and flora is unjustified when faced with the uncertain future of the skiing industry.	
	CONCLUSION	
	27. While NZSki positively contributes to the community in many ways, we consider this application will result in significant adverse effects on the natural, scenic and remoteness qualities of the Remarkables and will adversely affect the communities that use the highly valued Remarkables alpine environment. We understand it is DOC's duty to 'foster' recreation while 'allowing' tourism and consider the proposal will be contrary to the DOC purpose and outcomes.	
	28. The Remarkables area is a finite place and we consider the proposal crosses the threshold to which the natural, scenic and remote values of this highly unique and highly valued alpine environment will be irreversibly degraded. We would like to be heard at the hearing to further share our concerns on this submission.	
	Queenstown Climbing Club Inc. made reference to the following links on page 12 of Submission 21 Point 24 Stuff article here: Ruapehu ski season fizzles out with both Tūroa and Whakapapa shutting by end of October Stuff.co.nz Point 25 report: Winter 2022 NIWA	
	article: Dismantling shut ski resorts an uphill battle in Swiss Alps (france24.com) Point 27 DOC purpose and outcomes: Our purpose and outcomes: Our role (doc.govt.nz)	
UphighNZ	UphighNZ which is an outdoor instructions, film and pictures business operating in the Whakatipu Basin thank you for the opportunity to submit on the concession as stated above and which has been	Represented by Guillaume Charton
(Guillaume Charton) Submission 23	made by NZSki Ltd. Please note that UphighNZ is a local company based in Jacks Point on the foot of Kawarau / The Remarkables and has written 3 books about mountaineering, rock and ice climbing in the Wakatipu region. These books have sold in outdoor shops in New Zealand. Further 7 movies have been selected as finalist in the New Zealand Mountain and Film Festival over the last 15 years. Several of these movies tell the story of outdoor adventures around the Remarkables.	 Guillaume Charton referred to images 1-10 below as he spoke to his objection. Background of UphighNZ and himself. Photography and filming business primarily of landscapes. Arrived in Wakatipu
(Oppose)	We have several points in this submission that we would like to raise in objection of this new chairlift:	area 18 years ago. School teacher and outdoor educationalist.

Objector/ Submitter	Objection or Submission Summary	Comments at Hearing
UphighNZ	- We note that NZSKi's concession has failed to be renewed (start of 2022) and therefore this proposal should be denied and not processed on this basis. This proposal is lawfully questionable. - Kawarau / The Remarkables Reclassification process started in 2020 and because of this important process taking place next to the proposed chairlift there should not be any proposals accepted (such as this one) which would affect (environmentally, visually etc.) the future National Park or Conservation Park. It is worth asking: what impact would the presence of a growing commercial business such as NZSki on the doorstep have on the Kawarau Remarkables chance of being reclassified as a national park? - We believe that NZSKi's proposal is inappropriate considering the reclassification of the area next to the chairlift and the renewal of NZSki concession. - The proposed location of this chairlift reaching the vicinity of the ridge line would be the highest and the first of its kind in the Wakatipu. Because of its location this will have localised, regional effects which would affect the natural environment and its recreational users who head to the Remarkables, which is public and conservation land, for the very reason to enjoy what the Remarkables have on offer: a true natural alpine environment and one of the best of its kind in New Zealand. - The proposed location of the chairlift has been well thought by NZSki, as this would mean that thousands of NZSki clients would be able to access right from the top of the chairlift the Lake Alta cirque but also the West ridge of the Remarkables which are both known as very fragile and quiet environments and which are in the conservation area. This would have permanent impact on the fragile alpine eco system, the fauna and its flora. This serious threat to the endemic plants and birds found around the lake is concerning and goes against DOC identified outcomes. - The proposed location of the chairlift would mean that from around Lake Alta (Remarkables Conservation Area) summer	 Remarkables is "jewel in the crown" region and the proposal will have extensive negative impacts. Illustrate this using the 10 slides. Slide 1. Negative impacts of light & noise pollution not just from Lake Alta but from other Wakatipu environs further afield. Slope where chairlift sits and bulldozed slope (Slide 5) is visible. At night time, snow management e.g. snow groomer lights will be clearly visible on ridgeline and noise will have impact on snow caving and camping (Slide 3). Note: there is already noise that comes from current top station. As this is a steep angled scree slope has concerns about the rocks, boulders and stones that will be impacted during earthworks and, the environmental, visual and incremental ecological impacts. Objector advised that he has worked previously as an earthquake and environmental engineer. Believes that expansion will be towards a poor snow location. Received advice (although would not disclose source) that include the interpretation that prevailing NE wind would result in snowbombing. Proposal will enable access by 000's of people which will create a Health and Safety issue. Skier's will conflict with other users e.g. camping in tents, snow caving for educational purposes (Slides 1 & 3). Low visibility hazard. The Lake Alta cirque is one of a kind to enjoy. Snow tourers, walkers enjoy peace at place. Health and safety risk of position of top station and skiers coming down west ridge. Natural space compromised especially with location of top station (day & night light and noise pollution) and snow control management (including snow making). Even in summer an eyesore.

Objector/ Submitter

UphighNZ

Objection or Submission Summary



- There is a strong argument against this proposal because NZSki is already going beyond what the natural and public environment can provide. The water used out of Lake Alta by NZSKI is beyond reasonable and with this new large development of new skiing slopes more will be taken of Lake Alta. From The Guardian: "...nor is artificial snow likely to provide much relief: a recent study by the University of Basel calculated that the water consumption of ski resorts who turn to snow canon could rise by an unsustainable 80%". In the case of adding another chairlift and more slopes there would be a clear increase demand of snow making and of water which would be addition to the ever-increasing water needs on the ski field.
- By adding a new chairlift and a new skiing area NZSki will put even more pressure on infrastructures that are already at capacity and not adequate (car parking, roading, transport, water and electricity). This has had already serious repercussions on the community with traffic jams going all the way down to Frankton in 2021.
- Access: With winches (for snow machines), snow guns, avalanche control (bombing) on the slope around the proposed chairlift, access to the ridge line of the Remarkables will be compromised and climber and hikers wishing to head to the nationally and internationally known Grand Traverse of the Remarkables and its West Face will see this opportunity disappearing. To note that these users need to hike up as early as 5am for safety reasons (snow conditions).

Comments at Hearing

- Heading towards Lake Alta cirque a man-made structure that will significantly disturb flora and fauna such as edelweiss (Slide 8).
- Appears that there are already pegs marking the location of the proposed lift on the west ridge of Lake Alta. This ridge is the gateway to the like Alta cirque and will be compromised by winching machines and early morning snow maintenance that will impact on other users pre-dawn access.
- Proposal needs to be re-thought due to lapse of head lease.
- Reclassification may jeopardise proposal taking place.
- Climate change predictions by QLDC signal a very uncertain future.
- Why the need for more land. Exhaust all available options rather than expand. Better capacity management to minimise pinch points by offering flexibility during, for example, low traffic periods and possibly extending skiable days during the week.
- Dozen of irrefutable points global warming, destruction of natural resources, impact on third parties.
- This is a 20th century issue. Lots of ski fields especially overseas are shutting down and going bankrupt, and who foots the bill, the community.

Questions from the Chair

Janine Sidery:

Q. Slide 4. Can you elaborate why snow is better on Lake Alta side?

A. Very strong prevailing wind pushing snow on left hand side of Lake Alta. Proposal appears to be to push people to Lake Alta rather than skiing.

Objector/ Submitter	Objection or Submission Summary	Comments at Hearing
UphighNZ	 Note that the Queenstown Lakes District Council has recently declared a climate emergency. Further, global warming is becoming more prevalent (from Niwa: 2022 surpassed the record set in 2021 by a "significant" 0.2C, and not a single month of last year was below average) around New Zealand. This means that snow falls are becoming so unreliable that further changing the landscape around a fragile alpine environment for 3 months of the year for possible only 40 more years of use is very contestable. Review proposal while considering the points above. 	Q. Slide 8. Where is this photo of edelweiss taken from? A. Above Lake Alta boulder side at bottom.

Virtual hearing Remarkables Shadow Basin Lift Proposal

UpHighNZ Objection Friday 3 March 2023

Note: locations of items on pictures are approximate to the best of our knowledge.



Slide 1:

^{3&}lt;sup>15</sup> Complete PDF copy of images DOC-7312196




Image 2:



Image 3:



Image 4:




Image 5:



Image 6:



Image 7:



Text reads: Slope where the proposed chairlift and tracks would go. Drastic modification and slop stability would be need due to the nature of the slope and material. Notice prevailing westerly wind meaning a lot of snow would be carried on the other side of the slope. This will mean a lot of snow management on either sides (snow making, snow retention, avalanche control), this will affect other users and their access, and natural landscapes.

Image 8:



Image 9:



Image 10:

APPENDIX 3: Applicant's verbal response during Hearing (written copy received)

Paul Anderson (NZSki CEO) introduced Ross Lawrence (Remarkables Ski Area Manager) and Louise McQuillan (GM, Technical Operations) and acknowledged that Sir John Davies was also present.

The Remarkables Shadow Basin Lift Replacement - Hearing Notes

Introduction

- Thank you for the opportunity to address this hearing
- Introduce NZSki members
- We would like to acknowledge the time that the submitters to this process have taken to express
 their views either in support or opposed to the replacement of the Shadow Basin Chairlift at The
 Remarkables
 - We're grateful for the strong support our proposal received from the majority of submitters.
- As requested by DOC, we have focused the following comments on clarifying points we consider have been misunderstood or misrepresented by the submitters opposed to our proposal.

Regulatory issues – points of clarification or correction

- 2. Can't apply for replacement chairlift while overarching concession has expired (NZAC, FMC)
 - This concession can be processed under our existing head lease. This is because under the Conservation Act, provided we have submitted our renewal application, we continue to operate under the existing terms. (It is not unlawful, as some submitters have tried to say)
 - We discussed and agreed this approach with senior DOC officials that due to the age of the existing chairlift and the likely timeframe to work through the overall Remarkables Ski Area concession
 - Our application provides all the information required under:
 - iv. Conservation Act
 - v. Reserves ACT
 - vi. Otago CMS
- 3. Remarkables Conservation Area (QCC comments)
 - The reclassification process underway applies to stewardship land, not the recreation reserve within which the ski area operates

Substantive issues – points of clarification or correction

There are six points of clarification or correction I would like to make.

- 1. Firstly, some submitters have suggested that our proposal will result a reduction in their ability to access recreation in the Rastus Burn (FMC, F&B). This is incorrect.
 - FMC's submission focuses on the recreational interests of their members ahead of the
 recreational interests of the wider public. The submitter misses the fact that skiing and
 snowboarding are recreational activities more than 250,000 visits per annum at The
 Remarkables alone. In addition, the existence of the ski area has enabled access for many
 other recreation activities to flourish ski touring, hiking, rock and ice climbing etc.

- NZSki works hard to maintain continual public access over its private land at the base of The Remarkables road and invests many hundreds of thousands of dollars per annum to maintain its road that ensures safe public access to the ski area.
- The significant benefits to the local economy from the existence of the ski fields are
 indisputable. An economic study by Benje Paterson in 2019 demonstrates this identifying the
 ski industry to provide 7500 jobs in Queenstown Lakes and GDP of more than \$200m in
 2019. This study indicated that tens of thousands of our local community access the ski
 area for recreation this is relevant for the Conservation Act.
- These facts show that the assertion that this is for a "small minority who ski" is false. They only need to spend some time in Queenstown or Wanaka in the Winter months to see how important skiing is as a recreational pursuit and the wellbeing of our local community. We're proud to support our community's wellbeing in this regard and we're committed to providing and maintaining access to the wider public to the Rastus Burn Recreation Reserve.
- FMC noted in their submission that there may be mountainbiking in the future. Our application does not request that and we have no intention of introducing mountainbiking to The Remarkables.
- With regards to ongoing access during construction (FMC, NZAC, Uphigh):
- 5. We're absolutely committed to ensuring that public access to the Rastus Burn including to popular climbing sites remains available during and after construction.
- 6. We will of course need to take steps to divert people for Health & Safety reasons where machinery is operating or there is a some risk present.
- 7. When demonstrated when Sugar Chair was built that public access can be effectively maintained.
- 8. We would be comfortable to agree these protocols with the Department of Conservation.
- 4. To clarify the need for a new lift alignment and higher elevation (F&B, FMC):
 - Firstly, it is important to note that this proposal is not an expansion of the ski area. It is the
 replacement of a 37 year-old chairlift within an existing ski area subzone where chairlifts are
 fully anticipated under both the Otago Conservation Management Strategy and the District
 Plan. The chairlift must be replaced to ensure the most modern H&S standards are met and
 to provide the best possible infrastructure for ski area guests.
 - The realignment of the chairlift has multiple benefits:
 - o It allows the construction works to completely avoid regionally significant wetlands by moving the chairlift line away from those areas. Therefore the works have significantly less potential adverse effects than a straight like for like replacement. Forest & Bird acknowledges this as a positive of the proposal at para 6 of their submission.
 - The higher elevation of the top terminal provides safer access to ski terrain that is already part of the ski area and used by many people. It also increases access to the area including for those with accessibility issues.
 - Like-for-like replacement of the existing chairlift is not desirable for the reasons above and is not possible because modern infrastructure is built to much higher standards than the existing 37 year-old lift. As well as increased safety the new lift also has less tower locations, enhances operating efficiency and increases customer amenity.
 - Forest and Bird have raised concerns about future development plans. To reiterate, this
 permission is about replacing existing infrastructure therefore debate about future expansion
 can be appropriately considered during future applications.
- 5. Turning to ecological and landscape values (F&B, NZAC, UpHigh)

- Our ecological report shows that there are no significant ecological effects and we have changed the positioning of the chairlift stations and towers to ensure this is the case. A range of mitigations are incorporated into our proposal.
- NZSki has demonstrated over a number of years our commitment to enhancing the
 environments in which we operate. We are committed to ensuring we have a net positive
 impact on the environment. This point is recognised by many of the submitters in favour or
 our proposal.
- NZSki has a strong track record here including:
 - v. Extensive predator control
 - vi. Reinstatement where disturbance is unavoidable
 - vii. Lake Alta pipeline
 - viii. Sugar trail relocation and regeneration
 - ix. Wetland enhancement and extension
 - x. Extensive native revegetation programmes
 - xi. Extensive weed control measures on the conservation estate
- With regards to the discovery of the ngaokeoke, the tower locations and construction methodology has been modified to specifically exclude this area.
- With regards to lizards and gecko, the herpetologist assessment did not observe any over a 5-hour period. We also know that lizards and gecko are rare at >1600asl.
- All landscape effects have been discussed within the Landscape and Visual Report prepared by Blakely Wallace Associates.
 - ii. The report concludes landscape and visual effects outside the ski area subzone are classified as low, and within the ski area subzone as low to moderate which is considered acceptable. This type of infrastructure is expected by both the Otago CMS and the District Plan and the character of the wider alpine environment will remain dominant.
 - iii. The report details that the chairlift top station and upper liftline will not break the skyline, so will not be seen from Lake Alta. The top station has been carefully and deliberately designed to sit below the ridge and therefore cannot be seen from Lake Alta
- NZSki has an existing protocol with DOC covering revegetation. We always exceed this and deliver a net positive benefit to the ecology in the areas in which we operate. We would be happy to strengthen our existing protocols with DOC to reflect our commitment to a net positive conservation benefit.
- xii. Despite its opposition to the project, FMC has asked for a condition that a "one-up" pass be mandated should the lift be approved (FMC)
 - NZSki already offers single-ride tickets at all its ski areas the current pricing is \$35 per passenger.
 - We intend to continue to make this possible however it should be noted that this lift is
 primarily designed for skiers / snowboarders and not necessarily for foot passengers unless
 certain H&S protocols are observed and managed. Introducing foot passengers carries with
 it specific H&S considerations.
 - Given that we already provide single-ride passes, we don't believe this needs to be included as a condition of this concession. If it is included as a condition, we would suggest that the price is benchmarked to the market rather than fixed and that the provision of the product is contingent on NZSki's decision on the suitability of the lift to carry foot passengers.

xiii. Climate Change (FMC)

• We acknowledge the impact of climate change on skiing operations all around the world.

- We consider that the ski industry in New Zealand remains practically viable for the life of the asset. The large investments in the industry in the past 5 years from the major New Zealand operators are testament to this view.
- However, adaptation of our operation is important to ensure we meet our community's
 demand for skiing as a recreational pursuit for the coming decades. This includes focusing
 on higher altitudes and/or aspects, more efficient snowmaking infrastructure, transition to
 more efficient equipment and continuing to reduce and ultimately eliminate carbon
 emissions. Climate and carbon adaptation policies would be best considered as part of the
 wider concession application for The Remarkables Ski Area.
- xiv. Finally, Ngai Tahu's brief submission claims that a 40-year term locks out Ngai Tahu from the whenua.
 - Favourably, we note Ngai Tahu has not presented any objections to the details of the proposed project.
 - We don't agree that a term of 40 years prevents Ngai Tahu from connecting to, or benefitting from that part of the takiwa. As we have discussed, the whenua will remain open and available for all.
 - We will continue to discuss this with Ngai Tahu to ensure we can understand and promote its cultural connection to Kawarau.

Conclusion

- We're grateful for the privilege to operate ski activities at Kawarau/The Remarkables.
 We take our kaitiaki responsibilities seriously and will deliver net positive benefits to conservation outcomes through all the work we do on the ski area and in our local communities.
- We look forward to ongoing dialogue with all the submitters. We share many values and objectives with them regarding access to and care for conservation land and we know that we can achieve far more by working together on those objectives.