Waipoua Forest Lookout Tower

Historic Heritage Assessment

Kauri Coast Area Office

Melina Goddard 2010





Waipoua Forest Lookout Tower: Historic Heritage Assessment

Melina Goddard, DoC, Kauri Coast Area Office 2010

Cover image: Waipoua forest Lookout Tower. M. Goddard 2010

Peer-reviewed by: Joan Maingay

Publication information

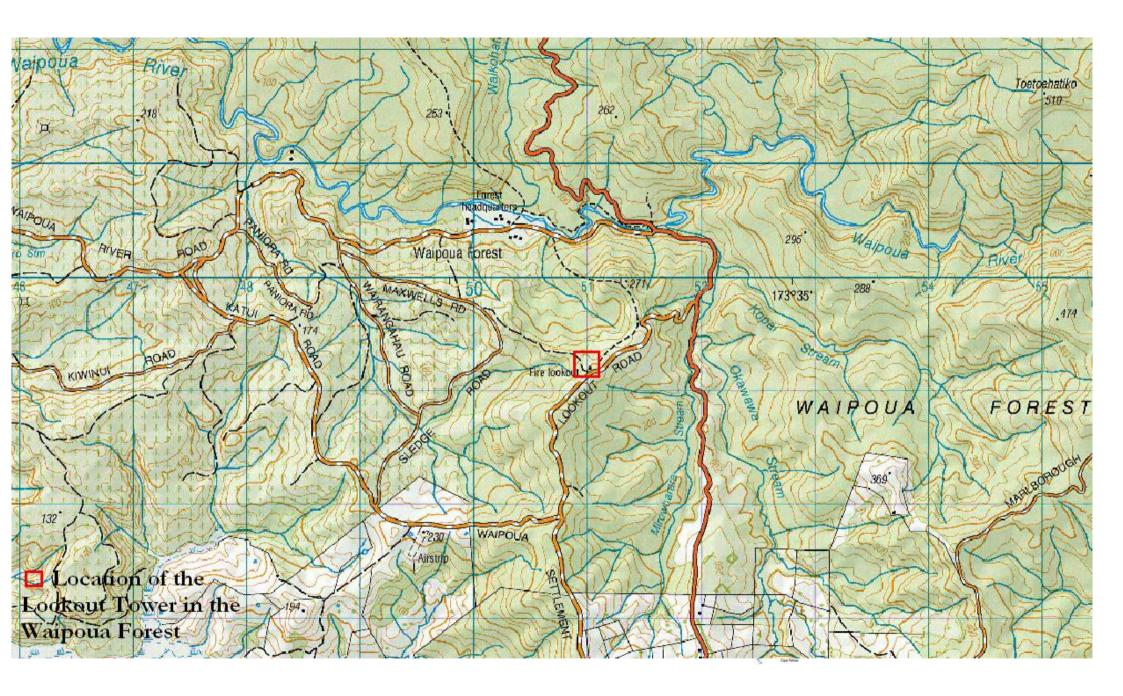
© Copyright New Zealand Department of Conservation

(web pdf # needed)

In the interest of forest conservation, DOC Science Publishing supports paperless electronic publishing

CONTENTS

1. Site Overview	5
2. History Description	5
3. Fabric Description	6
4. Cultural Connections	7
5. National Context	7
6. Historic Significance	8
7. Fabric Significance	8
8. Cultural Significance	8
9. Management Recommendations	8
10. Management History	9
11. Management Documentation	9
12. Sources	10
Appendix 1(Documents)	
Appendix 2 (Images)	
Endnotes	



1. SITE OVERVIEW

The Waipoua Forest Fire Tower Lookout operated under the New Zealand Forest Service and plans were drawn up in 1950. The tower provided housing and protection for a person known as a "fire lookout" and it was their duty to search for fires in the forest. The Waipoua tower has panoramic views of the forest and is located on a highpoint in order to maximize the viewing distance and range. Of the tower itself, there is little information, however it is regionally significant as it symbolizes the early protection of the Waipoua forest, the largest remaining native tract of forest in Northland. The tower is still in good condition although the original centerpiece elevation map has long since been removed. A unique feature of the structure is the compass ticks around the inside upper window sash. These were used to take bearings on fires and are still well preserved.

Land status- Historic building
Administered by- Kauri Coast area office
Access by- State highway 12, lookout road
Annual visitor numbers- Unknown
Heritage status-Protected and managed under the Conservation Act 1987
Site area-building 61 square metres
Functional location number-DN-61-400-5028

2. HISTORY DESCRIPTION

Some of the earliest papers on the lookout date from the 29th November 1950. The first is a memorandum is for the "Officer in Charge, Waipoua Forest" from F.J Perham, The Conservator of Forests" (see appendix 1a). This is titled Waipoua Forest- Lookout, Northern end, building site. The letter although not very informative does supply an idea for dates of the construction of the tower. The reply to this letter dated 18th December 1950 discusses the suitability of the site as a forest lookout and caretaker's quarters (see appendix 1b). The last letter concerning plans for the construction of the tower continues until 28th June 1951 (see appendix 1c, d).

These letters mark the beginning of plans for a forest lookout in the Waipoua Forest. Reportedly there are old diaries from the lookout written by the people who were stationed here. Locating these in the archives would be a valuable source of information for the lookout. These could address questions of what people were involved with the tower, fire events and stories of day to day life. There is however one article from the *Weekly News*, dated November 1st 1961 titled "Summer Guardians of the Waipoua Forest" The following extract is from this article:

On October 1, two men climbed into their lonely lookout station high in the Waipoua Forest. These seven day a week watchmen, Bill Rawiri and Jack Te Rore, stay on the job until April 30. The fire season, the season of all danger for all foresters all over New Zealand has begun.¹

At the time this article was written Fred Muir was the ranger in charge of the Waipoua. The article describes some of the daily jobs (such as above) that were undertaken at the look out tower during the fire season.

A daily action sheet was kept showing the location of the twenty five forest employees who were all trained in fire fighting. A fire engine, tanker and trailer pump always stood at the ready. A hazard graph was also kept during the fire season. Each day the rainfall, humidity and amount of sunshine were plotted on a graph. Also two pieces of carefully measured pine were pegged outside. One was a block that represented logs lying in the forest and the other was a lighter stick which represented branches. These were weighed each day to measure moisture content. From these experiments levels of fire hazard could be ascertained.²

3. FABRIC DESCRIPTION

The tower is part of Northland's built heritage and is in relatively good condition. The basic structural elements are a tower room with wrap around decking and windows (see appendix 2a, b, c), and a lower room which is boarded up, possibly the ablutions room (see appendix d). The date of construction based upon the materials used and the technique is estimated to be mid to late 1950's. This is also confirmed by the correspondence with the Conservator of Forests regarding plans for building the lookout. An assessment conducted by DoC in 2010 gives an overall condition report on the lookout.³ It has had recent repair work to the windows to keep it weatherproof and the windows have been recently replaced since they were broken by vandals. Part of the ceiling is beginning to sag and there have been two instances of vandalism to the inside paintwork. There has been a recent addition of an antenna to the roof done without DoC consultation. The whole structure cannot be viewed at present as the lower room is boarded up. This room appears to be plumbed and is probably an "ablution room". It would be beneficial to open this up to confirm its function. The groove in the ground surface leading from the structure is probably an old drain associated with the Lookout. There are compass marks going around the upper window sashes that are unique to the building (figure 1 and 2). These were used to take bearings on fire locations.



Figure 1: Image of inner compass ticks and bearings on the upper sash of the windows



Figure 2: Compass ticks and bearing on the upper window sash of the tower room (Blanshard 2010).

4. CULTURAL CONNECTIONS

This lookout tower is associated with the people who worked for the New Zealand Forest Service and specifically those who were stationed here. Their efforts helped to preserve the forest for future generations. It is also connected to all New Zealanders as part of the country's early Forestry history. The old diaries concerning this tower could provide valuable information about cultural connections to the Lookout.

5. NATIONAL CONTEXT

Nationally this lookout represents an important aspect of work carried out by the New Zealand Forest Service, and is the only fire Lookout in the North Island that is managed by the Department of Conservation. However there are numerous lookout towers in the North Island some of which are still in operation.⁵ They include those in the Kaingaroa, Te puke, Glenbervie, Hukatere and Opure forests.

An extract from 'A Brief History of Forestry in New Zealand' describes the circumstances and environment under which the Lookout tower was built and a history of the area surrounding it:

"From 1874 to 1919, a succession of Forest Acts were promoted by small groups of enthusiasts and passed by parliament, with the main purposes of giving the forests special legal status and protecting them from fire. On the 5th of October 1917 Prime Minister Massey announced he would set up a special department of forestry and this was set up from 1st September 1919 under L. Macintosh Ellis. From 1940 to 1952 a campaign aroused public interest of Waipoua forest in Northland which resulted in it being given forest sanctuary status by parliament and being removed from forest management. This was probably the first major confrontation between people wishing to preserve a tract of indigenous forest essentially untouched no matter what, and professionally trained forest managers who also saw the opportunity to provide for the

timber needs of people in addition to providing professional conservation activity for the same biota and land."

From the dates in this extract and the correspondence with the Conservator of Forests it can be deduced that plans were being drawn for the Lookout tower when the campaign for a forest sanctuary was well underway and nearing completion. It is likely then that the tower would have been built and operated solely when the forest was a protected sanctuary.

6. HISTORIC SIGNIFICANCE

The Lookout tower is regionally significant as it represents early efforts by people to protect the Waipoua Forest, when it became a protected sanctuary.

7. FABRIC SIGNIFICANCE

The most significant aspect of the fabric is the compass ticks located around the upper window sashes. These would have been used to give bearings on any smoke sightings and need to be preserved. A perspex cover would protect them from future vandalism which has already affected areas of the paint work. Aspects of the lookout tower appear to be its original in design. DoC Canterbury manages three, none of which is the same as the Waipoua Lookout. ⁷

8. CULTURAL SIGNIFICANCE

This Lookout tower is culturally significant to the region and to the people and families of those who worked here.

9. MANAGEMENT RECOMENDATIONS

- Open up the downstairs boarded room. This would verify its function and could add value to the structure as a whole.
- There are old diaries that exist, possibly in the New Zealand archives in Wellington, from this tower these could provide valuable information about the day to day life in the tower, and names of the people who worked here. This would add significantly to the overall values of the lookout.

Recommendations from the brief assessment of the lookout by A. Blanshard (DoC) 2010

- That the lower room be looked at, it appears to be plumbed with a possible septic tank beneath, these should be checked.
- That some of the vegetation be cut back so that it does not interfere with the wrap around lookout deck (see appendix 2e).
- That a roofer or someone who is experienced with roofs checks that the addition of the internet aerial has not damaged the structure of the roof.

- The building to be added to AMIS as a visitor structure so that any safety issues are highlighted and where possible rectified.
- That it be added to Northlands actively managed historic site list and placed into AMIS as such. So that it's unique historic elements are conserved
- Replace guttering (like for like)
- Highlight and protect compass tick marks
- That a heritage architect does a full assessment which can be used should any visitor upgrades prove necessary.
- That a building engineer who is aware of our structure standards should visit the site and draw up remedial works list.
- Once a heritage architect and a building engineer have reviewed the structure, an integrated approach needs to be taken so that visitors are made safe but the historic values are protected and if possible enhanced.

10. MANAGEMENT HISTORY

- Windows replaced due to vandalism.
- 2010 Historic structure assessment by A. Blanshard.

11. MANAGEMENT DOCUMENTATION

DOCDM- 831475

Current management file numbers- RVA-05-11-02-01 NLKC-1 29/02/2004; RVA-05-11-02-01 NLKC-2 12/11/2003; RVA-05-11-02-01 NLKC-3 01/11/2003; RVA-05-11-02-01 NLKC-4 20/03/2007; RVA-05-11-02-03 NLKC-1 01/01/2007; RVA-05-11-02-04 NLKC-1 23/04/2008.

No historic files could be found for the Lookout tower itself

Heritage assessment- yes docdm 831475

Baseline inspection- Kauri Coast Forestry Lookout 2010. A. Blanshard (Bay of Islands Area Office) and Awhi Nathan (Kauri Coast Area Office)

12. SOURCES

Blanshard, A. 2010. Kauri Coast Forestry Lookout: A brief assessment. Department of Conservation, Bay of Islands Area Office. Docdm-616466

Archives

State Forests-single mens' camp layout: Waipoua Forest BBAX 1124 109e 6/13/10 New Zealand Archives. www.archives.govt.nz

Newspapers

Weekly news "Summer guardians of the Waipoua" by Noel M. Roe. Wednesday November 1, 1961.

Websites

Swale, B.J. A brief History of Forestry in New Zealand. http://homepages.caverock.net.nz/~bj/beech/sustainable/forest3.htm

Sources for follow up

Roche, M., 1990. New Zealand Forestry Corporation. GP books Wellington, New Zealand.

Poole, A.L., 1969. Forestry in New Zealand. Auckland, Hodder (Kaikohe Library 634.9 POO).

Macgregor, W. R., 1948. The Waipoua forest: The last Virgin Kauri Forest in New Zealand. (Kaikohe Library 333.78)

Appendix 1 (Documents)

JMG

FS.4/10/1/13 RNU

N.Z.

29th November, 1950.

MEMORANDUM for:-

The Officer in Charge, N.Z. Forest Service, WAIPOUA.

Waipoua Forest - Lookout, Northern End. Building Site.

I attach hereto copy of Mr. Rapson's diary note No. 1 of the 11th June, 1949, concerning the above.

I also attach plan of topo survey made of this boundary and numbered 7/47. Plan shows no north point, and several other matters require clarification:

- (1) On the plan the location "A" in the inset has been crossed out and "A" is shown at the northern boundary where the old peg was found. Discussing this with Mr. Rapson on the 23rd instant, he was under the impression that point "A" was the point where "A" was crossed out, not the point now shown as "A". Please verify this.
- (2) Obtain photographs looking along the straight stretch of road adjoining the site.
- (3) Extend the contour lines across the road and down the slope on the low side.
- (4) Take cross sections across the road at 1 chain intervals.
- (5) Prepare a new plan and return with plan 7/47.

Conservator of Forests

encls.

The District Ranger, N.Z. Forest Service, KAIKOHE.

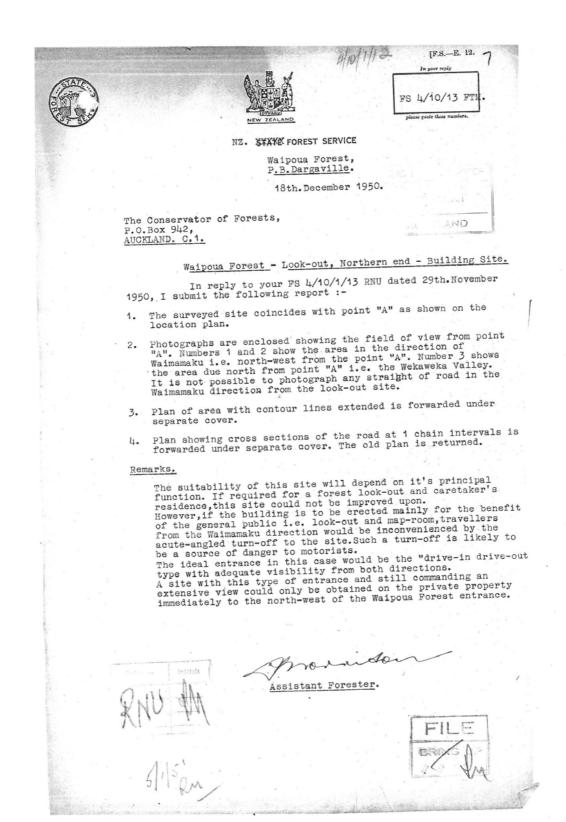
Copy for your information together with copy of Mr. Rapson's diary note No. 1 of 11:6:50.

Encl


F.J. Perham, Conservator of Forests.

15 17 50 R

Appendix 1a: Document to the "Officer in Charge" from the "Conservator of Forests referring to the beginning of the lookout tower construction.



Appendix 1b: Document to the "Officer in Charge" that refers to the construction of the Waipoua Lookout Tower



Appendix 1c: Document to the "District Ranger" referring to the construction of the Waipoua lookout tower.

22

FS 6/1/13 FTM.

Waipoua Forest, P.B. Dargaville.

28th. June 1951.

The District Ranger, P.O.Box 2, KAIKOHE.

Waipoua Forest Look-out - Northern end proposed site.

Reference your SF 6/13 CR dated 21st March 1951.

I have forwarded to you under separate cover, plans of sites "A" and "B" for the caretaker's residence and forest lodge at the northern entrance to Waipoua Forest. Please note that the area laid-off on site "B" includes part of the road reserve,

Remarks.

1. Site "A".

1.1 The proposed site in relationship to road safety.

As the forest lodge will be open to the general public, it is essential to devise a type of entrance and exit which will afford the maximum road safety. For this site it is possible to construct a diversion from the mainhighway at approximately a 1 in 10 grade. This road would commence in the area near grid peg E1 and would proceed to grid peg D4 via grid peg B2. With the provision of a parking area outside the lodge, motorists could drive to and from the mainhighway without having to negotiate concealed or difficult corners

1.2 The forest cover on Site "A".

To afford the maximum view from the site, it is recommended that all the vegetation be cleared from the area. The area should be sown in grass and any future lay-out be restricted to indigenous shrubs. It would also be necessary to remove trees to the north of the road reserve which would impede the view.

1.3 The site as a look-out point.

Withe clearance of the vegetation, a fair view of the Waimamaku Valley, lower Wekaweka Valley, the southern part of SF 12 and SF 154, would be obtained.

2. Site "B".

2.1 Site "B" in relationship to road safety.

The high road batter prevents any possibility of the "drive in - drive out" scheme as mentioned in 1.1. An entrance to this site could only be made near a dangerous corner with obvious implications as far as motorists are concerned.

2.2 The forest cover on Site "B".

The forest cover would be removed from the site as in 1.2. With such a high batter, it would only be necessary to fell odd trees to the north of the road reserve.

2.3 The site as a look-out point.

This site offers a more extensive view of the Waimamaku and Wekaweka Valleys and surrounding country, than does site "A".

Recommendations.

As the forest lodge will be visited by the general public, it is recommended that Site "A" with the safer entrance, be adopted.

Attached please find prints of the main road (1) Looking towards H.Q.

Attached please find prints of the main road (1) Looking towards H.Q.

Appendix 1d: Document to the "District Ranger" referring to the construction of the Waipoua lookout tower.

Appendix 2: (Images)



Appendix 2a: The tower room of the lookout (Blanshard 2010).



Appendix 2b: Part of the wrap around deck (Goddard 2010).



Appendix 2c: The inside of the tower room (Blanshard 2010).



Appendix 2d: The boarded up windows of the lower room (Goddard 2010).



Appendix 2e: The Lookout showing vegetation growth that should be removed to protect the decking (Blanshard 2010).

Endnotes

- 1. Weekly News Summer Guardians of the Waipoua Forest 1961.
- 2. ibid
- 3. Blanshard, A., 2010. Kauri Coast Forestry Lookout. Department of Conservation, Bay of Islands.
- 4. ibid
- 5. T Bullock Bay of Islands area office, pers comm.
- 6. Swale, B.J. A brief History of Forestry in New Zealand pg 6
- 7. Blanshard, 2010 (op cit).