













700 000 - 1 000 000 per year








HALFORN W -

Eglinton Valley West Branch: only easy access valley in Fiordland National Park by road, by time, by terrain



Path NZ site: only unmodified grassland clearing remaining in Eglinton Valley West Branch











Path NZ Transport Interchange, Parking, Goods & Waste Depot 10 000m² = complete Fiordland Community Events Centre parking area

(40% shown above)















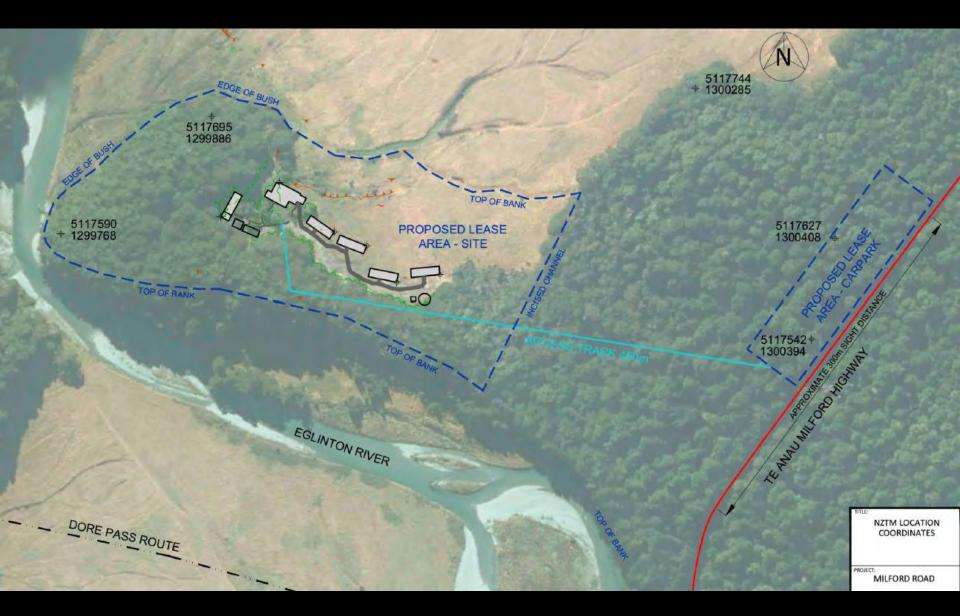


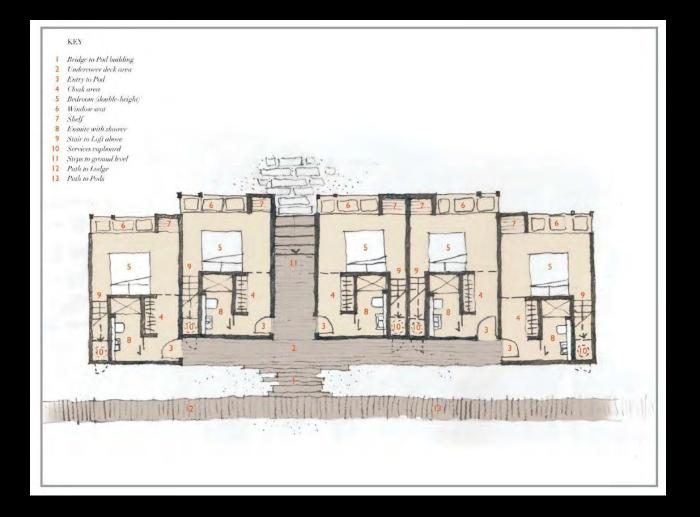
Diesel fuel?












Potential for 25 occupants per block = Total Occupancy 100 + staff + vehicles







Deforestation for Restaurant, Bar, Lounge & Commercial Kitchen Building





Does this Path NZ proposal comply with the National Parks Act?











Alternatives









Private mechanized leisure complex for 1.5-2% of valley users?



Last unmodified clearing in Fiordland National Park's only easily accessible valley for everyone in perpetuity?